MARYLAND USED MOTOR OIL RECYCLING PROGRAM



Submitted by: Maryland Environmental Service

MARYLAND ENVIRONMENTAL Prepared for:
The Education, Health and
Environmental Affairs Committee
And the Environmental Matters
Committee of the Maryland General Assembly

Submitted to: Maryland Department of the Environment



January 2012

EXECUTIVE SUMMARY

The Maryland Environmental Service (MES) administers the Maryland Used Oil Recycling Act through an Intergovernmental Agency Agreement (IGA) with the Maryland Department of the Environment (MDE). The Used Oil Recycling Act is found in Maryland Environment Article 5-1001. MES is responsible for implementing a statewide program for the construction, operation, and the routine maintenance of used oil collection facilities; providing public education and outreach programs related to the disposal of used motor oil; and maintaining an information center to educate citizens regarding the proper disposal of used motor oil. Additionally, MES utilizes these used motor oil collection sites for the collection of related recyclables including used antifreeze and used oil filters.

MES also administers funding from the MDE for the purpose of implementing supplemental environmental projects. Specifically, this grant funding is used to assist in the construction of "rain shelters" to minimize storm water contact with the used motor oil collection tanks and used to fund the purchase of new, upgraded above-ground storage tanks for new sites, as well as replacements for older sites.

Since 1988, the MES and MDE partnership has resulted in the collection and recycling of over 14,800,000 gallons of used motor oil in the State of Maryland. Similarly, the program has accomplished the collection and recycling of almost 780,000 gallons of used antifreeze from Maryland Do-It-Yourself automobile enthusiasts. The antifreeze is currently collected and shipped to a recycling facility where it is filtered, distilled, and reformulated into automotive antifreeze and industrial ethylene glycol.

During the current calendar year, MES collected 613,230 gallons of used motor oil and 40,414 gallons of used antifreeze from program-sponsored locations. Additionally, during this period, MES added used oil filter collection service at select program-sponsored locations, resulting in the collection and recycling of 255 drums of used oil filters.



MARYLAND USED OIL RECYCLING PROGRAM

2011 ANNUAL REPORT

INTRODUCTION

The 2011 Used Oil Recycling Program Annual Report is provided to the Maryland General Assembly as a requirement of Environment Article 5-1001 Section (g).

The Maryland Environmental Service (MES), an independent agency of the State of Maryland, is responsible for the administration and implementation of the Maryland Used Oil Recycling Program through an Intergovernmental Agency Agreement (IGA) with the Maryland Department of the Environment (MDE). Program management includes the designation of used oil collection facilities, technical and financial assistance to establish collection facilities, routine inspection and cleaning of program-sponsored facilities, public education, and operation of an information center and implementation of other non-regulatory provisions of the Maryland Used Oil Recycling Act. MES is pleased to provide the following report detailing the accomplishments, initiatives and progress of the Program during the past year as well as proposed plans for calendar years 2012 - 2013.

BACKGROUND

The Maryland Used Oil Recycling Law was enacted in July 1978. Initial program start-up funding was allocated from energy funds. This funding enabled the Service to create a program to assist the home mechanic or Do-It-Yourselfer, with proper used motor oil disposal. The Service purchased oil collection tanks, collection boxes, hardware and signs. County and local governments were solicited to assist in establishing convenient and accessible used oil collection sites for citizens. A variety of collection sites were established. Most are located at government owned solid waste, public works and road maintenance facilities.



The Program has been successful at recruiting and maintaining donor locations for several reasons: 1) free collection service of used motor oil; 2) Program-provided financial assistance for tanks and shelters; and 3) the Program assumes the responsibility for disposing of any contaminated used oil.

The Used Oil Recycling Program was established primarily to respond to market forces that changed the economic dynamics of automobile service stations. In the past, service stations took used motor oil from individuals that changed the oil in their own cars and trucks. Now, the local service station sells milk and bread – not automobile related maintenance or repair services. Maryland's Do-

It-Yourself automobile mechanics and enthusiasts needed a reliable and responsible alternative to recycle used motor oil.

USED MOTOR OIL COLLECTION PROGRAM

Collection of used motor oil from all statewide, program-participating locations yielded 613,230 gallons of used motor oil in calendar year 2011. Since its inception in 1988, the program has expanded from 44 collection sites to the current 141 operational sites and has recovered more than 14.8 million gallons of used motor oil. Used motor oil and antifreeze collection results are summarized at the end of the report. Copies of the detailed used motor oil and antifreeze collection records for the participating program sites are attached as well.

Key calendar year 2011 program accomplishments include the following:

- ☑ Collection of 613,230 gallons of used motor oil from program-sponsored locations;
- ☑ Collection of 40,414 gallons of used antifreeze from program-sponsored locations;
- ☑ Added used oil filter collection service to a number of program-sponsored locations
 - Collected and recycled 255 drums of used oil filters
 - Working to expand program State-wide
- ☑ Continued participation of 139 program-sponsored collection locations throughout the State:
- ☑ Added 2 new collection sites to the program;
 - Added new site in Anne Arundel County
 - Added new site in Worcester County
- ☑ Repaired / upgraded rain shelters at 3 sites;
 - Constructed new rain shelter a existing site in Garrett County



- Repaired / upgraded rain shelter at site in Caroline County
- Repaired / upgraded rain shelter at site in Talbot County
- Repair / upgrade of rain shelter in Baltimore City currently pending

- ☑ Upgraded and replaced older above-ground storage tanks at 6 sites;
 - Replaced an older 275 gallon singlewall tank with a new 480 gallon double-wall tank at 1 site in Garrett County
 - Replaced an older 275 gallon singlewall tank with a new 480 gallon double-wall tank at 1 site in Allegany
 - Replaced 3 older 275 gallon single-wall tanks with new 280 gallon double-wall tanks at 3 sites in Harford County



- Replaced an older 275 gallon single-wall tank with a new 480 gallon double-wall tank at 1 site in Prince Georges County
- ☑ Working to expand used motor oil collection program within State;
 - Currently have 1 additional site pending in Anne Arundel County
 - Currently have 1 additional site pending in Garrett County
- ☑ Designed and printed public outreach pamphlet regarding used oil disposal and recycling;
- ☑ Designed and printed new stickers, labels, and signs for program-sponsored locations;
- ☑ Maintained a used motor oil and antifreeze website that provides information regarding all program-sponsored locations;
- ☑ Continued to maintain and answer the Public Information Number 800-4RECYCLE (800-473-2935) in response to citizen inquiries concerning proper used motor oil and antifreeze disposal and the nearest collection site
- ☑ Currently working on a new competitive bid for future collection, disposal , and recycling services;
- ☑ Performed annual inspections at all program-sponsored locations during the year;
- ☑ Performed supplementary cleaning and maintenance at 64 program-sponsored locations during the year
- 4 Prepared January 2012 by the Maryland Environmental Service, 259 Najoles Road, Millersville, Maryland 21108, telephone (410) 729-8370, fax (410) 729-8383.

With the Chesapeake Bay, Maryland boasts a large boating community. To serve the special needs of Maryland's boating community, MES continues to provide collection sites at designated State-operated marinas. Additionally, several private marinas throughout the State also participate in the program.

Good housekeeping practices are important aspects of spill control and contamination prevention. As part of the administration of the program, MES has conducted on-site audits of all program-sponsored collection facilities to assure that sponsors, recycling coordinators, site supervisors, and site operational staff are aware of their pollution prevention responsibilities. Additionally, MES staff conduct routine cleaning and maintenance, as necessary, to assist the site hosts in maintaining environmental compliance. During the 2011 calendar year, MES performed supplementary cleaning and maintenance at 64 program-sponsored locations.

Although there was one noted incident of non-compliance with the sites over the last year, there were no contamination incidents attributed to program-affiliated tank failures during the past year. MDE cited the site host for poor housekeeping and release of oil to the environment. The site host has completed all necessary remediation work associated with the incident and constructed a new facility for the collection of used motor oil. The Program continually reminds all site hosts that they are responsible for providing day-to-day monitoring and housekeeping of their tanks. MES staff provide assistance with housekeeping and compliance, as needed, based on the results of the routine site inspections. MES maintains a full-time staff to conduct routine site audits and assist with site maintenance and cleaning. Sites are upgraded, as needed, to increase compliance and minimize the potential for impacts to the environment.

Currently, there are a total of 141 participating program collection sites. In the past, several locations have withdrawn for various reasons, including prospects of financial gain. Given the constant concern over contaminated oil and publics abuse of the sites, including unauthorized dumping of trash and hazardous materials, MES continues to urge site hosts to remain in the Program. Due to the fact that the used oil can be easily contaminated with PCBs, brake cleaning fluids, and other readily accessible chemicals, MES and MDE feel that citizens are better served by local governments staying within the established program.



PUBLIC OUTREACH

MES continues to maintain and answer the Public Information Number **800-4RECYCLE** (800-473-2935) in response to citizen inquiries concerning proper disposal of used oil and anti-freeze and the location of the nearest collection site, as part of our Recycling Information Center. The program received over 144 calls in 2011 with the majority of callers requesting information on used oil collection locations. This resource provides the public valuable information regarding the handling, disposal, and recycling of various household wastes.

The Service monitors NORA, formerly the National Oil Recyclers Association, now known as the Association of Responsible Recyclers (http://www.noranews.org/), a trade group representing over 200 companies in the liquid recycling industry. Managers at the MES review new technologies, issues, and trends within the industry, which allows the Service to provide current information to used oil program participants and the general public as necessary.

Collection reports, a current list of participating collection sites, newsletter publications, and supporting documentation are posted, and maintained on the MES web site – www.menv.com. During the 2011 calendar year, MES design and printed new stickers and signs for the collection sites. Additionally, MES designed and printed brochures providing information to the public about the importance of proper handling, disposal, and recycling of used motor oil and antifreeze. These brochures are given to County and local recycling coordinators for distribution and are circulated at local recycling trade shows and conferences. Additionally, this information is available on the MES web pages dedicated to used motor oil and antifreeze recycling.

PLANNED ACTIVITIES FOR 2012 AND 2013

Planned activities for calendar years 2012 and 2013 include, but are not limited to the following:

Public Outreach

- □ Continue updating and linking the used motor oil recycling pages on the MES web site www.menv.com
- □ Continue the MES membership in NORA while updating program participants and citizens with current information, issues, and trends within the industry
- □ Present program updates to statewide solid waste managers and recycling coordinators

Operation and Maintenance

- ☐ Continue the annual auditing and inspection of all program-participating sites in order to ensure continued protection of the environment (copies of all audits are maintained at the MES headquarters)
- ☐ Continue the routine maintenance and cleaning program to ensure the continued safe operation of the program-participating sites
- ☐ Continue the tank upgrade program by replacing single-walled 275 gallon tanks with newer, more environmentally sound



6 Prepared January 2012 by the Maryland Environmental Service, 259 Najoles Road, Millersville, Maryland 21108, telephone (410) 729-8370, fax (410) 729-8383.

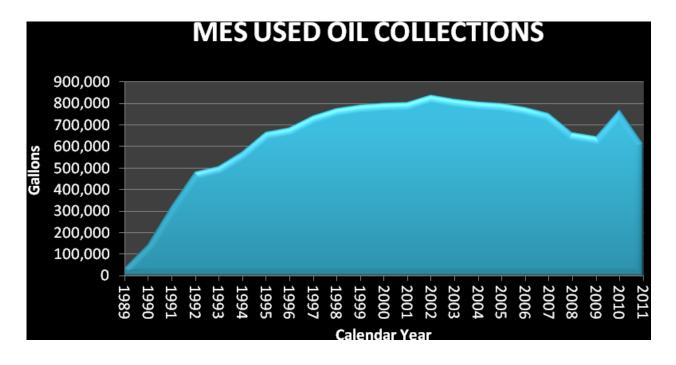
double-walled tanks

Administration


- ☐ Continue the grant program to assist in funding the construction of new sites and the upgrading of existing sites
- ☐ Continue to expand the used oil filter collection program to other sites throughout the State to address this associated waste stream



USED MOTOR OIL COLLECTION SUMMARY

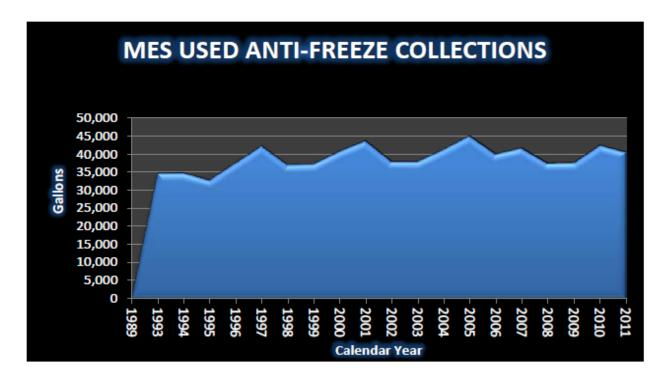


	<u>Calendar</u>	Used Oil
	<u>Year</u>	(Gallons)
	1989	34,426
	1990	145,153
	1991	323,408
	1992	482,019
	1993	507,777
	1994	575,391
	1995	666,869
	1996	687,095
	1997	742,313
	1998	776,806
	1999	792,776
	2000	801,297
	2001	804,825
	2002	838,805
	2003	819,878
	2004	807,175
	2005	800,081
	2006	781,869
	2007	754,113
	2008	664,889
	2009	647,150
	2010	772,780
	2011	613,230
	Total:	14,840,125
_		



⁸ Prepared January 2012 by the Maryland Environmental Service, 259 Najoles Road, Millersville, Maryland 21108, telephone (410) 729-8370, fax (410) 729-8383.

USED ANTIFREEZE COLLECTION SUMMARY





	Used Anti-
Calendar	
<u>Year</u>	(Gallons)
1993	34,553
1994	34,635
1995	32,745
1996	37,414
1997	42,155
1998	36,915
1999	37,126
2000	40,675
2001	43,585
2002	37,850
2003	37,806
2004 2005	41,166
2005	44,956
2006	39,930 41,555
2007	37,353
2009	37,506
2010	42,322
2011	40,414
Total:	777,975

2011 Annual Report
DETAILED USED MOTOR OIL COLLECTION DATA
Prepared January 2012 by the Maryland Environmental Service, 259 Najoles Road, Millersville, Maryland 21108, telephone (410) 729-8370, fax (410) 729-8383.

LOCATIONS		Jan	Feb	Mar	Apr	May	Jun	Jul	Aug	Sep	Oct	Nov	Dec	Total
ALLEGANY	6													0
Mountainview Landfill	82272901	240		336	500	480	220	408		491	200	360	508	3.743
Penn Mar Recycling Building	84006201	240		240	480	450	197		380		200	518	595	3,300
Allegany Co. Roads	84034801			188		215		245		178	205			1,031
Frostburg State University	84035801			125								250		375
Allegany Co. Transfer Sta., Oldtown	84047017			165			220					244		629
Allegany Co., Flintstone Refuse Site	84047120			100			220					277		0
ALLEG	ANY CO TOTAL	480	0	1.054	980	1145	637	653	380	669	605	1,372	1.103	9,078
71220	7.1.1. 00 10 17.12	100		1,001	300	11.10	33.				333	.,0.2	1,100	0,010
ANNE ARUNDEL	9													
Mears Marina	78343611					70					65			135
Annapolis Landing Marina	78343612		20			30		40		150	180		330	750
Port Annapolis Marina	78344201					260		50			200		140	650
Casa Rio Marina	78344302			200	150		30			90			150	620
U.S. Naval Academy	78344304													0
Magothy Marina	82070614		240					190		35				465
White Rocks Yachting Center	82152801					205				110				315
Piney Orchard WWTP	82160702													0
South County Landfill, Deale	82449401													0
MES-Crownsville Hospital	82160501										189			
ANNE ARUN	IDEL CO TOTAL	0	260	200	150	565	30	280	0	385	634	0	620	2,935
BALTIMORE CITY	5													
Northwest Solid Waste Yard	82030319				220	120	185	200			480		135	1,340
Northeast Yard	82030320		65			265		260		205	205	300		1,300
Western Dist. Sanitation Yard	82030321						30							30
Quarantine Road Landfill	82030322				555			320				435		1,310
Northwest Transfer Station	82070618				225									225
PALTIMO	RE CITY TOTAL	0	65	0	1,000	385	215	780	0	205	685	735	135	4,205
BALTIMO	RE CITT TOTAL	U	65	U	1,000	363	213	780	U	205	000	735	133	4,205
BALTIMORE COUNTY	8													
Eastern Sanitary Landfill	82006201	2,985	892	5,658	4,672	4814	5,139		1,793	3,815	7,212	4,335	4,413	45,728
Western Acceptance Facility	82010001	580	265	1,370	905	1230	1,535	265	479	1,395	538	610	1,060	10,232
BA Co. Resource Recovery Facility	82030317	1,426	1,896	3,018	4,405	2842	4,086	665	1,843	4,866	5,132	4,922	3,080	38,181
7th Dist. Hwy. Shed, White Hall	82030318	.,0	354	482	433	225	223		309	416	360	549	288	3,639
Bowleys Quarters Marina	82070605		<u> </u>	102	316	626		250	000	87	000	286		1,565
6th Dist. Hwy. Shed, Freeland	82070615	835	157	1,271	1,140	320	1166	474	341	1,416	1,015	210	1,246	9,271
11th District Hwy Shed	82160401	000	137	43	1,140		1100	7/7	0	1,410	1,013	210	1,240	43
MPX-System	82451501			40			119	700	1973	1502	130		121	4,545
INI A Cystem	02401001						113	700	1973	1302	130		121	7,343
		1			1	I I						ı		

LOCATIONS		Jan	Feb	Mar	Apr	May	Jun	Jul	Aug	Sep	Oct	Nov	Dec	Total
CALVERT	8	T	T								7	7	T	
Mt. Hope Waste Compactor Site		600	990	1.780	1.480	1320	1,100	370	690	705	725	940	1,510	12.210
Ball Rd Waste Compactor Site	78343406	465	480	375	990	830	260	545	750	200	810	275	500	6.480
Huntingtown Compactor Site	78343613	280	675	650	715	535	250	530	1,410	750	375	300	1,190	7,660
Appeal Solid Waste Mgmt Facilit		390	340	490	390	550	260	300	180	950	510	170	310	4,840
Lusby Waste Compactor Site	78343701 78343701	380	555	630	600	200	370	470	240	580	450	170	200	4,640 4,675
Barstow Compactor Site (LF)	78344001	300	625	510	480	380	230	615	240	720	300	720	540	5,120
Plum Point Rd Compactor Site	78344303	120	470	685	580	580	230	240	530	720 450	240	410	455	4,980
Calvert Co MD Appeal	78112501	120	470	000	360	360	220	240	550	450	240	410	455	4,900
Calvert Co MD Appeal	70112001													U
	CALVERT CO TOTAL	2,235	4,135	5,120	5,235	4395	2,690	3,070	3,800	4,355	3,410	2,815	4,705	45,965
CAROLINE	6													
Melville Collect Site	72087403	200		458	225		330		260	250			250	1,973
Hobbs Landfill	72087403	200		400	223		330		200	200			200	1,973
Preston Collect Site	72087404	50			275		220		ļ	225			100	870
Holly Collect Site (Ridgely)	72213301	800	750	382	536		990	895	650	600	425		900	6,928
Old Denton Collect Site	72213324	100	730	302	275		240	090	250	250	423		250	1,365
Denton DPW	7221001	150		250	213		180	250	160	230			230	990
Demon Dr W	72221001	130		230			100	230	100					990
	CAROLINE CO TOTAL	1.300	750	1.090	1,311	0	1.960	1,145	1,320	1,325	425	0	1,500	12,126
	OAROLINE OO TOTAL	1,000	700	1,000	1,011		1,500	1,140	1,020	1,020	720		1,000	12,120
CARROLL	8													
Town of Manchester	82006204			721	472	412	488	759		484	444	413	334	4,527
City of Westminster	82030310	300	200	1,794	1,150	1089	1,273	181	637	2,284	1,098	754	733	11,493
Town of Sykesville	82030311	550	1,097	1,041	1,642	1272	1,160	580	329	1,368	1,142	375	907	11,463
Town of Hampstead	82067012	494		512	593	550	308	246		493	673	161	580	4,610
Northern Landfill	82067013													0
Hood's Mill Landfill	82067014													0
Freedom W.W.T.F.	82070606													0
City of Taneytown	82070610			358	395	255	181		124	121	318	159	247	2,158
	CARROLL CO TOTAL	1.344	1,297	4.426	4,252	3578	3.410	1,766	1.090	4.750	3.675	1.862	2.801	34,251
	CARROLL CO TOTAL	1,344	1,291	4,420	4,232	3376	3,410	1,700	1,090	4,750	3,675	1,002	2,001	34,231
CECIL	5													
Cecil County Landfill	72072610	518	420	2,327	1,147	1791	1,034	1,473	1,503	836	1,809	439	789	14,086
Stemmer's Run Transfer Station	72072611		480		468			480			480		480	2,388
Woodlawn Transfer Station	72118601	238	279	506	599	392	753	579	846	480	422		898	5,992
Town of Elkton	72213321	600	78	315	810	200	487	239	335	332	895	379	635	5,305
Locust Point Marina	72213322													0
	CECIL CO TOTAL	1,356	1,257	3,148	3,024	2383	2,274	2,771	2,684	1,648	3,606	818	2,802	27,771

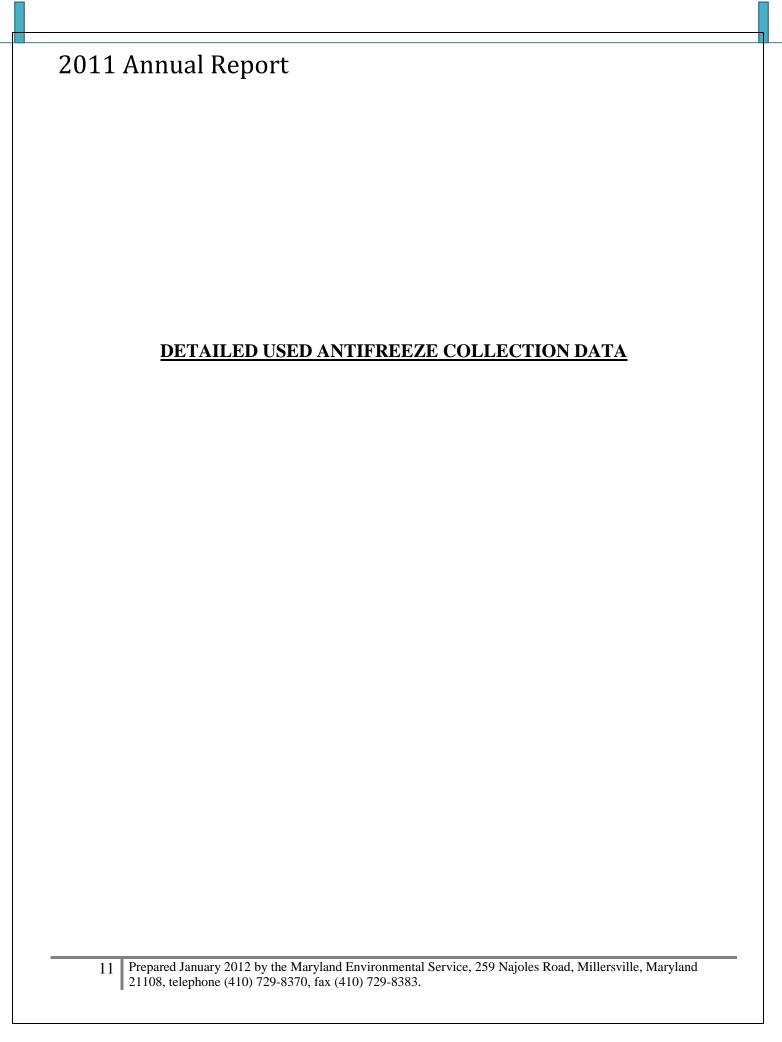
LOCATIONS		Jan	Feb	Mar	Apr	May	Jun	Jul	Aug	Sep	Oct	Nov	Dec	Total
CHARLES	10													
Charles County Landfill	78066802	1,820								3,950	1,050			6,820
Gilbert Run Park	78066806	350								1,280				1,630
Pisgah Recycling Center	78066807	260												260
Breeze Farm	78066808									400				400
Jute House @ Bel Alton	78343401													0
Pinefield YW Facility	78343405	100								810				910
Town of LaPlata Maint. Shop	78343501		115		80		100			480				775
Ruth B. Swann Park	78343608	200												200
Public Facilities - Charles County	78343610											75		75
Benedict Firehouse	78344301	100												100
СНАВІ	LES CO TOTAL	2,830	115	0	80	0	100	0	0	6,920	1,050	75	0	11,170
CHARL	LES CO TOTAL	2,030	113	0	80	0	100	U		0,920	1,030	13		11,170
DORCHESTER	5													
Golden Hill T.S.	72212801	100				150					100			350
Secretary	72213201						200	360			400		300	1,260
SHA, Cambridge	72213323													0
Beulah Landfill	72213501		300		200	150	220	100	50				660	1,680
Cambridge DPW	72213601	165	275			250	280	400	110	450	170	100	250	2,450
DORCHES	TER CO TOTAL	265	575	0	200	550	700	860	160	450	670	100	1,210	5,740
FREDERICK	7													
Mt. Airy Maint Facility	82006206	1,064	770	2,200	1,930	2063	2,245		462	2,298	1,579	912	1,540	17,063
Point of Rocks Community Center	82006212													0
Reichs Ford Landfill	82006601	1,510	500	2,455	2,679	2756	2,785	308	619	2,388	2,032	1,234	1,910	21,176
Ingrahm Shell	82030313	250	250	655	359	597	800	226	236	848	677	614	341	5,853
Town of Thurmont	82030314	330		796	369	380	411	344	246	692	254	579	251	4,652
Brunswick Public Works Garage	82152501	200		640	204		895		610	647	384	161	265	4,006
Walkersville	82152701	200	325	1,491	247	714	477	476	186	1,072	414	253	508	6,363
FREDER	RICK CO TOTAL	3,554	1,845	8,237	5,788	6510	7,613	1,354	2,359	7,945	5,340	3,753	4,815	59,113
GARRETT	5													
Weber's Solid Waste Collection Site	82152903			250		150	200		tt	357	250			1,207
Rt. 135 Collection Site	82443001								 	400				400
Bumble Bee	84047015			300			250		 	525	250		247	1,572
Grantsville	84047119			350			250		 	658	200		248	1,506
Garrett Co. Landfill, Oakland	84047119			360		250	200			360	165		240	1,135
GARRE	ETT CO TOTAL	0	0	1,260	0	400	700	0	0	2,300	665	0	495	5,820

LOCATIONS		Jan	Feb	Mar	Apr	May	Jun	Jul	Aug	Sep	Oct	Nov	Dec	Total
HARFORD	12													
Town of Aberdeen, Public Works	82006207												635	635
City of Havre de Grace	82006208			288		249		736		246	412			1,931
Whiteford Hwy. Dist. Shop	82006214	228	375	707	1,053	652	900	345	320	1,136	898			6,614
Town of Bel Air	82070611	402	315	2,856	1,041	1558	1,024	351	901	834	1,153			10,435
Scarboro Landfill	82070612	959	691	3,038	1,428	1700	2,801	1,065		2,110	1,216			15,008
Norrisville Elem. School	82070613	407		792	210	228	290	439	245	220	880	261	779	4,751
Abingdon Hwy. Dist. Shop	82114001	908	728	1,670	2,024	1163	1,283	1,296		1,439	1,599	1,019	1,371	14,500
Aldino Hwy. Dist. Shop, Churchville	82114003	821	387	1,359	1,335	991	1,218	796	387	1,192	1,238		2,350	12,074
Jarrettsville Highway Shop	82114004	1,343	883	1,788	1,940	1571	2,274	1,482		2,406	1,640		2,687	18,014
Town of Aberdeen, WWTP	82152601	678		761	925	651	642	324			823	415		5,219
Silverman WWTP	82160801			228						405				633
Joppatowne	82114010	237			126					178			577	1,118
Aberdeen Proving Ground	82430101							741					986	1,727
HAI	RFORD CO TOTAL	5,983	3,379	13,487	10,082	8763	10,432	7,575	1,853	10,166	9,859	1,695	9,385	92,659
	_													
KENT	5													
Kent Co. Transfer Station, Galena	72087402	125		55				275	60				250	765
Sharptown Transfer Station	72213309	200				150		225	80				150	805
Haven Harbour Marina	72213310													0
Echo Hill Outdoor School	72213311													0
Nicholson Transfer Station	72213801	450			200	120		600					725	2,095
	KENT CO TOTAL	775	0	55	200	270	0	1,100	140	0	0	0	1,125	3,665
MONTGOMERY	5													
City of Takoma Park	78021902			260		330	200			180				970
City of Gaithersburg	78139301	60		850	210	400	380	180		310		220		2,610
Poolesville Roads Dept	78343601		250		150		200	350	180	160	120	150		1,560
Town of Chevy Chase Village	78343602									. 50				0
Montgomery Co. T.S.	78343603	2,650	2,660	3,710	5,600	5000	4,260	1,350			650			25,880
MONTGO	DMERY CO TOTAL	2,710	2,910	4,820	5,960	5730	5,040	1,880	180	650	770	370	0	31,020

LOCATIONS		Jan	Feb	Mar	Apr	May	Jun	Jul	Aug	Sep	Oct	Nov	Dec	Total
PRINCE GEORGE'S	13													
Town of Cheverly	78015901	200	40	75	150	120	80			145	55			865
Town of Riverdale Park	78021903		200	250		150	150			200	120		160	1,230
Forestville Hwy. Maintenance F							135							135
Brandywine Hwy. Maintenance		225			250							150		625
RICA	78343604													0
City of College Park	78343605													0
Ft. Washington Marina	78343606					200						375		575
City of New Carrollton	78343607	305	180	185	460	330			235	470	40	100	170	2,475
City of Hyattsville	78343801	170												170
City of Greenbelt	82030309	384	770	550	1,100	550	382		63	529	833	401	741	6,303
City of Bowie	82070607			966					·····					966
Glenn Dale Hwy. Maintenance F	Facility 82070608					······								0
City of Laurel	82152301	436	537		571	494	320	645	365	304			1,200	4,872
PRINCE	GEORGE'S CO TOTAL	1,720	1,727	2,026	2,531	1844	1,067	645	663	1,648	1,048	1,026	2,271	18,216
		-,	-,	_,====	_,=====================================		1,001			1,010	1,010	1,020	_,	,
QUEEN ANNE'S	8													
Centreville Landfill	72213312	250	100	125	500			430	335	180	250	250	350	2,770
Q.A. County Public Landing	72213313	300	200	150	50		375	50	720	100	350	625	615	3,535
Church Hill Transfer Station	72213314	315		150			460	310	140	150		100	100	1,725
Grasonville Transfer Station	72213315	200		350	525	250	775	350	250	270			675	3,645
Millington Transfer Station	72213316	100	75	150	300		475	200	150	80	80			1,610
Batts Neck Transfer Station	72213317	200		400	1,000		1,150	270	700	100	750	150	500	5,220
Q.A. County Bay Bridge Airport	72213318								90					90
Piney Narrows Yacht	72307702	275		650	200		50		100			275		1,550
QU	EEN ANNE'S CO TOTAL	1,640	375	1,975	2,575	250	3,285	1,610	2,485	880	1,430	1,400	2,240	20,145
SAINT MARY'S	9													
Oakville Transfer Station	78021905	400	650	575	760	380	400	625	425	510		250	1,500	6,475
St. Andrews Transfer Station	78066803	600	1,295	1,250	1,240	1440	890	540	770	1,890	760	250 640	1,360	12,675
Charlotte Hall Transfer Station	78066804	945	1,290	1,250	1,550	1170	1,490	560	340	2,015	350	1,090	1,200	13,325
Valley Lee Transfer Station	78066805	945 650	475	710	610	775	1,490	625	300	2,015	580	240	1,200	13,325 5,915
Ridge Transfer Station	78343403	030	740	460	740	113	500	020	500	500	300	350	330	4,420
Clement's Transfer Station	78344101	350	965	725	1,050	715	360	900	450	730	700	300	1,265	8,510
Maryland Valley	78491301	330	300	123	1,000	/ 13	300	900	450	730	700	300	1,200	0,510
Public Works	78491901											400	400	800
Clements	78491901											400	400	000
Cicinonia	ST MARY'S CO TOTAL	2,945	5,415	5,045	5,950	4480	3,900	3,250	2,785	5,895	2,690	3,270	6,495	52,120

LOCATIONS		Jan	Feb	Mar	Apr	May	Jun	Jul	Aug	Sep	Oct	Nov	Dec	Total
COMEDOET	_													
SOMERSET Chance Transfer Station	7 72072605				200		100		200	375				875
Marion-Crisfield Transfer Station		65			137		330	325	330	310		400		1,897
Somers Cove Marina	72072607	75			137		330	323	330	310		625		700
Mt. Vernon Transfer Station	72072608	73		350		110	300		250	350		023		1,360
Dublin-Costen Transfer Station	72072609			330	220	110	225		230	330				1,300
Somerset County Landfill	72072009				250		280	250	270	290	450	225		2,015
City of Crisfield	72214301			500	230		200	230	210	290	450	175		675
City of Cristield	72214301			300								173		0/3
	SOMERSET CO TOTAL	140	0	850	807	110	1,235	575	1,050	1,325	450	1,425	0	7,967
TALDOT	6													
TALBOT Dogwood Harbour	72092801	50			250		225	110			100		230	965
Oak Creek	72163001	125			225	150	223	370	50		225		100	1,245
Hinckley Yacht Services	7213303	123			223	130		370	30		223		100	1,243
Midshore Landfill	72213319	450	375	400	737	80	300	675		450	350		690	4,507
Bellevue	72232301	50	575	700	707	- 00	300	0/3	320	700	550		200	570
Neavitt	72232501	110					100	100	50		100		200	460
Neavitt	TALBOT CO TOTAL	785	375	400	1212	230	625	1255	420	450	775	0	1220	7747
	_													
WASHINGTON (6)	7	450	000	050	000	400	070	000	004	504		40.4	444	0.505
Kaetzell Transfer Station	82030308	150	200	259	639	408	270	306	204	524	045	494	111	3,565
Dargan Transfer Station	82031701	450			279	104	185			108	245		118	1,039
Greensburg Transfer Station	82152901	150		300	363	255	410	504	0.40	854			762	3,598
Town of Boonsboro 82030307	82153003	400	450	4 400	99	1219	4.000	000	248	4 407	744	4.004	570	1,566
Forty West Landfill (Reich)	83037023	100	450	1,483	1,265		1,030	389	1,147	1,487	711	1,334	573	9,969
Hancock Landfill	83042310	200		250	188			350		200	100		243	1,031
Town of Boonsboro	82030307	200								308	189			697
W	ASHINGTON CO TOTAL	600	650	2292	2833	1986	1895	1549	1599	3281	1145	1828	1807	21465

LOCATIONS		Jan	Feb	Mar	Apr	May	Jun	Jul	Aug	Sep	Oct	Nov	Dec	Total
WICOMICO	12													
Allen Transfer Station	72072601				250				50	200			250	750
Bivalve T.S.	72072602	50				175			275		100.00			600
Mardela T.S.	72120601	100						250	100		200			650
Wicomico Rec & Parks	72213301									400	200			600
Blackwater T.S. Delmar TS	72213302			252				250	10				260	772
Salisbury T.S.	72213304	130		1,100	100		125	200	180		125		175	2,135
New Land Park T.S.	72213305		800	691	1200	320	275	1125	450	500	525		1160	7,046
Quantico T.S.	72213306						475		250		100			825
Wango T.S.	72213701			119		225		275	100		275		100	1,094
Hebron T.S.	72213702			267			130		215	175	100		100	987
Parsonsburg T.S.	72213703			388	200		190	180	100	150	250		225	1,683
Sharptown T.S.	72213704			381			200		220	50			250	1,101
	WICOMICO CO TOTAL	280	800	3,198	1,750	720	1,395	2,280	1,950	1,475	1,875	0	2,520	18,243
WORCESTER	6													
Central Landfill, Newark	72087401							100	100		240			440
Ocean City Fishing Center	72213307													0
Snow Hill Transfer Station	72213308	100		190	240		325		200	295	200		250	1,800
Ocean City Recycling Ctr	72213401													0
Berlin Transfer Station	72213705	175	350	550	550	200	965	225	655	325	625		600	5,220
Pocomoke Public Landfill	72213706	100			300		200		320		225			1,145
	WORCHESTER CO TOTAL	375	350	740	1,090	200	1,490	325	1,275	620	1,290	0	850	8,605
	WORGHESTER CO TOTAL	3/3	330	740	1,090	200	1,490	323	1,273	020	1,290	U	650	6,605
	STATE TOTAL	37,143	29,844	71,265	68,881	54231	62,961	37,077	32,931	70,839	56,484	33,456	58,307	613,230
		CY10 1QT			CY10 2QT	R TOTAL		CY10 3QT	,		CY10 4QT	,	148,247	•



LOCATIONS		Jan	Feb	Mar	Apr	May	Jun	Jul	Aug	Sep	Oct	Nov	Dec	Total
ALLEGANY														0
Mountainview Landfill	82272901			50						160				210
Penn Mar Recycling Building	84006201			70						140				210
Allegany Co. Roads	84034801			60										60
Frostburg State University	84035801			- 00										0
Allegany Co. Transfer Sta., Oldtown	84047017													
Allegany Co., Flintstone Refuse Site	84047120													0
7 mogany Co., 1 milotorio rerado Che	04047120													0 0 0
ALLEG	SANY CO TOTAL	0	0	180	0	0	0	0	0	300	0	0	0	0 480
ANNE ARUNDEL														
Mears Marina	78343611							·····	50					50
Annapolis Landing Marina	78343612	20						·····						20
Port Annapolis	78344201											45	45	90
Casa Rio Marina	78344302												45	45
U.S. Naval Academy	78344304													45 0 55
Magothy Marina	82070614								55					55
White Rocks Yachting Center	82152801								110					110
Piney Orchard WWTP	82160702													0
South County Landfill, Deale	82449401													0
Court Courty Larraini, Douis	02 1 10 10 1													0
ANNE ADUN	IDEL CO TOTAL			0	-	•			045			45	00	0
ANNE ARUN	NDEL CO TOTAL	20	0	0	0	0	0	0	215	0	0	45	90	370
BALTIMORE CITY														
Northwest Solid Waste Yard	82030319													0
Northeast Yard	82030320													0
Western Dist. Sanitation Yard	82030321													0
Quarantine Road Landfill	82030322				110									110
Northwest Transfer Station	82070618													0
Troitivost Transier Station	02070010													0
														0
BALTIMO	RE CITY TOTAL	0	0	0	110	0	0	0	0	0	0	0	0	110
BALTIMORE COUNTY														
Eastern Sanitary Landfill	82006201	330		433	300	396	314			480	543			2,796
Western Acceptance Facility	82010001						560							560
BA Co. Resource Recovery Facility	82030317	400		211	345		509			375	240		195	2,275
7th Dist. Hwy. Shed, White Hall	82030318													-,0
Bowleys Quarters Marina	82070605										121			121
6th Dist. Hwy. Shed, Freeland	82070615												······	
11th District Hwy Shed	82160401													0
														0
P. A	IODE CO TOTAL	700		044	0.45	200	4 000			055	20.4		405	5.750
BALTIM	IORE CO TOTAL	730	0	644	645	396	1,383	0	0	855	904	0	195	5,752

LOCATIONS		Jan	Feb	Mar	Apr	May	Jun	Jul	Aug	Sep	Oct	Nov	Dec	Total
CALVERT														
Mt. Hope Waste Compactor Site	78066809		75			170						10	10	265
Ball Rd Waste Compactor Site	78343406	20	20		20	20								80
Huntingtown Compactor Site	78343613	230	350	70			120		40		30	70	70	980
Appeal Solid Waste Mgmt Fac.	78343614	20			50				40					110
Lusby Waste Compactor Site	78343701													0
Barstow Compactor Site (LF)	78344001	40	70							290		40	40	480
Plum Point Rd Compactor Site	78344303		50									10	10	70
Plum Point	78112401						50							50
														0
	CALVERT CO TOTAL	310	565	70	70	190	170	0	80	290	30	130	130	2035
CAROLINE														
Melville Collect Site	72087403			940						75				1,015
Hobbs Landfill	72087404													0
Preston Collect Site	72213101				100					75				175
Holly Collect Site (Ridgely)	72213320		110		32			50						192
Old Denton Collect Site	72213324		110		02			- 00	150					150
Denton DPW	72221001								100	350				350
Denoil DI W	72221001									330				0
(CAROLINE CO TOTAL	0	110	940	132	0	0	50	150	500	0	0	0	0 1,882
			110	0.10	.02		-				-			.,002
CARROLL														
Town of Manchester	82006204													0
City of Westminster	82030310													0
Town of Sykesville	82030311	161					150					299	289	899
Town of Hampstead	82067012				118							230	230	578
Northern Landfill	82067013													0
Hood's Mill Landfill	82067014													0
Freedom W.W.T.F.	82070606													0
City of Taneytown	82070610													0
														0
	CARROLL CO TOTAL	161	0	0	118	0	150	0	0	0	0	529	519	1477
CECIL														
Cecil County Landfill	72072610			500			500							1,000
Stemmer's Run Transfer Station	72072611							321						321
Woodlawn Transfer Station	72118601						250	0 <u>2</u> i						250
Town of Elkton	72113321						200		30				55	230 85
Locust Point Marina	72213321								30					0
Loodot i Onit Malina	12213022													0
	CECIL CO TOTAL	0	0	500	0	0	750	321	30	0	0	0	55	0 1,656

LOCATIONS		Jan	Feb	Mar	Apr	May	Jun	Jul	Aug	Sep	Oct	Nov	Dec	Total
CHARLES														
Charles County Landfill	78066802	200								220	150			570
Gilbert Run Park	78066806										220			220
Pisgah Recycling Center	78066807													
Breeze Farm	78066808													0 0
Jute House @ Bel Alton	78343401													0
Pinefield YW Facility	78343405	50												50
Town of LaPlata Maint. Shop	78343501									275				0 50 275 0
Ruth B. Swann Park	78343608													0
Public Facilities - Charles County	78343610													0
Benedict Firehouse	78344301													0
														0 0 0
CHAR	RLES CO TOTAL	250	0	0	0	0	0	0	0	495	370	0	0	1111
DORCHESTER (5)														
Golden Hill T.S.	72212801					75					90			165
Secretary	72213201						120							120
SHA, Cambridge	72213323		200											200
Beulah Landfill	72213501					200								200
Cambridge DPW	72213601						150							150
														150 0
DORCHES	TER CO TOTAL	0	200	0	0	275	270	0	0	0	90	0	0	0 835
EDEDEDIOK													İ	
FREDERICK	82006206		197		275		121		275				200	4 0 4 0
Mt. Airy Maint Facility Point of Rocks Community Center	82006206		197		2/5		121		2/5				380	1,248 0
Reichs Ford Landfill	82006212	106		106	335	314	90	275	100	187			E 11	
Ingrahm Shell	82030313	100		186 52	333	514 55	117	213	100	107		110	541	2,134 444
Town of Thurmont	82030314			106	58	55	117			140		110	110	
Brunswick Public Works Garage	82152501			100	30					140				304 0
Walkersville	82152701					208				265		245	245	
Waikersville	02132701					200				200		243	240	963 0
FREDE	RICK CO TOTAL	106	197	344	668	577	328	275	375	592	0	355	1,276	0 5,093
	CONTRACTOR OF TOTAL	100	191	777	300	311	320	LIJ	3/3	332		333	1,210	3,033
GARRETT Weber's Solid Waste Collection Site	82152903			80										80
				80 25										80
Rt. 135 Collection Site	82443001										FO			25 90
Bumble Bee	84047015			40 90						EF	50			90 145
Grantsville Garrett Co. Landfill, Oakland	84047119 84047121			80						55 30				
Garrett Co. Landilli, Cakland	0404/121			80						30				110 0
														0
GARR	RETT CO TOTAL	0	0	315	0	0	0	0	0	85	50	0	0	450

LOCATIONS		Jan	Feb	Mar	Apr	May	Jun	Jul	Aug	Sep	Oct	Nov	Dec	Total
HARFORD														
Town of Aberdeen, Public Works	82006207										65		15	80
City of Havre de Grace	82006208			209										209
Whiteford Hwy. Dist. Shop	82006214	80		53	30					275				438
Town of Bel Air	82070611	53			100					250				403
Scarboro Landfill	82070612	261	80	148	90		161			420	70		260	1,490
Norrisville Elem. School	82070613													0
Abingdon Hwy. Dist. Shop	82114001			158						259	176			593
Aldino Hwy. Dist. Shop, Churchville	82114003		146	156	40					150	105		391	988
Jarrettsville Highway Shop	82114004	223		304	205		195			200	544	190	329	2,190
Town of Aberdeen, WWTP	82152601			39	70									109
Silverman WWTP	82160801													0
Joppatowne	82114010												105	105 0
														0
HA	RFORD CO TOTAL	617	226	1067	535	0	356	0	0	1554	960	190	1100	6605
KENT														
Kent Co. Transfer Station, Galena	72087402							50					50	100
Sharptown Transfer Station	72213309					50								50
Haven Harbour Marina	72213310													0
Echo Hill Outdoor School	72213311													0
Nicholson Transfer Station	72213801							55						55 0
														0
	KENT CO TOTAL	0	0	0	0	50	0	105	0	0	0	0	50	205
MONTGOMERY														
City of Takoma Park	78021902					50								50
City of Gaithersburg	78139301					80								80
Poolesville Roads Dept	78343601	150							70					220
Town of Chevy Chase Village	78343602								······					0
Montgomery Co. T.S.	78343603	280	300	370	500	500	490		200					2,640
														0
MONTG	OMERY CO TOTAL	430	300	370	500	630	490	0	270	0	0	0	0	2990

LOCATIONS		Jan	Feb	Mar	Apr	May	Jun	Jul	Aug	Sep	Oct	Nov	Dec	Total
PRINCE GEORGE'S														
Town of Cheverly	78015901	40												40
Town of Riverdale Park	78021903													0
Forestville Hwy. Maintenance Facility	78021904													0
Brandywine Hwy. Maintenance Facility	78343402													0
RICA	78343604													0
City of College Park	78343605													0
Ft. Washington Marina	78343606													0
City of New Carrollton	78343607		75				40				40		25	180
City of Hyattsville	78343801													0
City of Greenbelt	82030309						110	55		110				275
City of Bowie	82070607													0
Glenn Dale Hwy. Maintenance Facility	82070608													0
City of Laurel	82152301				208					275			275	758
														0
PRINCE GEORG	SE'S CO TOTAL	40	75	0	208	0	150	55	0	385	40	0	300	0 1253
PRINCE GEORE	JE S CO TOTAL	40	75	U	200	U	130	33	U	303	40	U	300	1233
QUEEN ANNE'S														
Centreville Landfill	72213312							140				100		240
Q.A. County Public Landing	72213313													0
Church Hill Transfer Station	72213314						150					100		250
Grasonville Transfer Station	72213315				130		120						75	325
Millington Transfer Station	72213316						65			130				195
Batts Neck Transfer Station	72213317						55		100				100	255
Q.A. County Bay Bridge Airport	72213318													0
Piney Narrows Yacht	72307702			100								100		200
														0
														0
QUEEN ANI	NE'S CO TOTAL	0	0	100	130	0	390	140	100	130	0	300	175	1,465
SAINT MARY'S														
Oakville Transfer Station	78021905		65	30	100					40	55			290
St. Andrews Transfer Station	78066803	130	40	130	80	40	60				80	····		560
Charlotte Hall Transfer Station	78066804	50	55	160	70	20	20		30	50	40			495
Valley Lee Transfer Station	78066805			40			70			30				140
Ridge Transfer Station	78343403			40	50									90
Clement's Transfer Station	78344101	5	30	10	20	60				120				245
Maryland Valley	78491301													
Public Works	78491901													
														0
ST MAE	RY'S CO TOTAL	185	190	410	320	120	150	0	30	240	175	0	0	0 1,820
OT WAI	TI O GO TOTAL	100	130	710	320	120	100	J	30	270	113	J	U L	1,020

LOCATIONS		Jan	Feb	Mar	Apr	May	Jun	Jul	Aug	Sep	Oct	Nov	Dec	Total
SOMERSET														
Chance Transfer Station	72072605													0
Marion-Crisfield Transfer Station	72072606							50						50
Somers Cove Marina	72072607													0
Mt. Vernon Transfer Station	72072608					50	50							100
Dublin-Costen Transfer Station	72072609													0
Somerset County Landfill	72213001							100						100
City of Crisfield	72214301													0
ony or orional	722 100 1													0
SOMI	ERSET CO TOTAL	0	0	0	0	50	50	150	0	0	0	0	0	0 250
								100						
TALBOT														
Dogwood Harbour	72092801		I			I			I					0
Hinckley Yacht Services	72213303					I								0
Midshore Landfill	72213319				100		100	60					150	410
														0
														0
TA	ALBOT CO TOTAL	0	0	0	100	0	100	60	0	0	0	0	150	410
WASHINGTON (6)														
Kaetzell Transfer Station	82030308									84				84 43 72 0
Dargan Transfer Station	82031701									43				43
Greensburg Transfer Station	82152901					72								72
Town of Boonsboro 82030307	82153003													0
Forty West Landfill (Reich)	83037023			314			187			65		227	227	1,020
Hancock Landfill	83042310			50										50
Town of Boonsboro	82030307													50 0 0
MA CHIA	IOTON CO TOTAL	0	0	20.4		70	407	0		400		007	007	
WASHIN	NGTON CO TOTAL	0	0	364	0	72	187	0	0	192	0	227	227	1269
WICOMICO														
Allen Transfer Station	72072601				175				80	50				305
Bivalve T.S.	72072602	50												50
Mardela T.S.	72120601								80					80
Wicomico Rec & Parks	72213301									55				80 55 55
Blackwater T.S. Delmar TS	72213302								55					55
Salisbury T.S.	72213304				80									80
New Land Park T.S.	72213305			311	500	160		290	210	100			470	2,041
Quantico T.S.	72213306								50					50
Wango T.S.	72213701								55				55	110
Hebron T.S.	72213702					Ī								0
Parsonsburg T.S.	72213703													0
Sharptown T.S.	72213704			66										66
														0
WICA	OMICO CO TOTAL	50	0	377	755	160	0	290	530	205	0		525	0 2,892
WICC	CIVILCO CO TOTAL	อบ	U	311	/ 55	100	U	290	530	205	0	0	525	2,892

LOCATIONS		Jan	Feb	Mar	Apr	May	Jun	Jul	Aug	Sep	Oct	Nov	Dec	Total
WORCESTER														
Central Landfill, Newark	72087401													0
Ocean City Fishing Center	72213307													0
Snow Hill Transfer Station	72213308												•••••	0
Ocean City Recycling Ctr	72213401													0
Berlin Transfer Station	72213705													0
Pocomoke Public Landfill	72213706													0
														0
	WORCHESTER CO TOTAL	0	0	0	0	0	0	0	0	0	0	0	0	0
	STATE TOTAL	2,899	1,863	5,681	4,291	2,520	4,924	1,446	1,780	5,823	2,619	1,776	4,792	40,414
		CY10 1QT	R TOTAL	10,443	CY10 2QT	R TOTAL	11,735	CY10 3Q1	R TOTAL	9,049	CY10 4Q1	TR TOTAL	9,187	