Larry Hogan, Governor Boyd K. Rutherford, Lt. Governor

Ben Grumbles, Secretary Horacio Tablada, Deputy Secretary

January 25, 2018

The Honorable Thomas V. Mike Miller, Jr. President of Senate State House, H-107 Annapolis MD 21401-1991

The Honorable Michael E. Busch Speaker of House of Delegates State House, H-101 Annapolis MD 21401-1991

Committee Members, Legislative Policy Committee Legislative Services Building, Room 200 B 90 State Circle Annapolis MD 21401

Re: <u>Annual Enforcement and Compliance Report</u>

Dear President Miller, Speaker Busch, and Committee Members:

As required by the §1-301(d) of the Environment Article, the Maryland Department of the Environment is required to submit a report to the Legislative Policy Committee in accordance with §2-1246 of the State Government Article each year. The report is to cover the enforcement activities conducted by the Department. The report for fiscal year 2017 is enclosed.

Sincerely,

Ben Grumbles

Secretary

cc: Ryane Necessary, Committee Staff, Legislative Policy Committee

Dana Tagalicod, Committee Staff, Legislative Policy committee

Sarah Albert, Mandated Report Specialist, Department of Legislative Services

Enclosure





ANNUAL ENFORCEMENT & COMPLIANCE REPORT

FISCAL YEAR 2017

TABLE OF CONTENTS

Section One – REPORT BASIS AND SUMMARY INFORMATION	3
Statutory Authority and Scope Organization of the Report MDE Executive Summary MDE Performance Measures – Executive Summary Enforcement Workforce Section 1-301(d) Penalty Summary MDE Performance Measures Historical Annual Summary FY 1998 – 2004 MDE Performance Measures Historical Annual Summary FY 2005 – 2010 MDE Performance Measures Historical Annual Summary FY 2011 – 2017 MDE Enforcement Actions Historical Annual Summary FY 1998 – 2017 MDE Penalties Historical Annual Summary Chart FY 1998 - 2017 MDE's Enforcement and Compliance Process and Services to Permittees and Businesses The Enforcement and Compliance Process	4 4 5 6 6 7 8 9 10 11 11 12
Enforcement Process Flow Chart Supplemental Environmental Projects (SEPs) Contacts or Consultations with Businesses Compliance Assistance Consultations with Businesses	13 14 15 15
Section Two - ADMINISTRATION DETAILS	17
Measuring Enforcement and Compliance Performance Measures Table Overview and Definitions Enforcement and Compliance Performance Measures Table Format	18 19 23
Air and Radiation Administration (ARA)	25
ARA Executive Summary ARA Performance Measures Ambient Air Quality Control Air Quality Complaints Asbestos Radiation Machines Radioactive Materials Licensing and Compliance	26 27 28 34 38 42 46
Land and Materials Administration (LMA)	53
LMA Executive Summary LMA Performance Measures Land Restoration Hazardous Waste Lead Poisoning Prevention Oil Control - Aboveground Facilities Oil Control - Pollution Remediation Activities Oil Control - Underground Storage Tank Systems	54 55 56 58 62 66 70 74

Refuse Disposal Scrap Tires Sewage Sludge Utilization Animal Feeding Operations Natural Wood Waste Recycling Mining – Coal Mining – Non-Coal Oil and Gas Exploration and Production Electronics Recycling	78 82 86 90 94 98 102 106 110
Water and Science Administration (WSA)	115
WSA Executive Summary WSA Performance Measures Discharges – Groundwater (Municipal and Industrial) Discharges – Surface Water (Municipal and Industrial) State/NPDES Discharges – Pretreatment (Industrial) Stormwater Management and Erosion and Sediment Control for Construction Activity Water Supply Program Waterway Construction – Dam Safety Wetlands and Waterways – Non-Tidal and Floodplain Wetlands – Tidal Office of Budget and Infrastructure Financing Water Supply and Sewerage Construction	116 118 120 124 128 132 136 150 154 158 163 164
Office of the Attorney General Environmental Crimes Unit (ECU) ECU Executive Summary and Performance Measures	169 170
Section Three – APPENDICES	177
Appendix A: Organizational Charts Appendix B: List of Enforcement Areas Included in This Report Appendix C: Environment Article Section 1-301(d) Appendix D: MDE Penalty Policy Appendix E: Environmental Audit Guidance Appendix F: Supplemental Environmental Projects Appendix G: Brownfield Master Inventory List – Active Sites Appendix H: Brownfield Master Inventory List – Archive Sites	178 183 184 186 187 190 195 216

SECTION ONE

REPORT BASIS AND SUMMARY INFORMATION

ANNUAL ENFORCEMENT AND COMPLIANCE REPORT FISCAL YEAR 2017

Statutory Authority and Scope

Environment Article §1-301(d), *Annotated Code of Maryland*, (see Appendix C for full text), requires the Maryland Department of the Environment (MDE) to report annual performance results for specific regulatory programs and the penalty dollars collected and deposited into several funds. This report is intended to fulfill that statutory requirement. In addition to the required information, this report also includes MDE's other enforcement programs, additional information about each program, and additional data about the activities and facilities that are subject to regulation under the Environment Article.

Organization of the Report

Section One includes an overall, Department-wide summary of the FY 2017 results. A table on pages eight through ten compares the historical annual Department-wide performance measures from FY 1998 – 2017. Two graphs on page 11 also illustrate trends for enforcement actions and penalties obtained for these years.

Section Two presents program-specific information concerning enforcement and compliance activities for the reported programs. Related materials appear as appendices in Section Three.

Inclusion of any facility on the cover is not an indication of its compliance status nor does it indicate that the facility is referenced in the report.

EXECUTIVE SUMMARY

The Maryland Department of the Environment's (MDE's) 21st Enforcement and Compliance Report, for Fiscal Year 2017 (July 2016-June 2017) reports data from MDE's enforcement and compliance programs and from the Environmental Crimes Unit of the Office of the Attorney General. This document has been prepared in accordance with the requirements of §1-301(d) of the Environment Article.

During FY 2017, MDE provided regulatory oversight for 162,068 regulated entities, with 64,766 permits in effect in 32 different enforcement areas. The number of permits in effect declined by 2,672, largely due to the continuing efforts to remove completed projects from the Erosion and Sediment Control section's data. The number of other regulated facilities decreased by more than 17,000, almost entirely due to a reduction in the number of properties required to register under the Lead Rental Registry. This reduction was mostly result of more property owners electing to get their properties certified lead free.

MDE inspected 70,607 sites, which is approximately the same number as FY 2016, and performed almost 190,000 inspections, audits, and spot checks, which is a 28% increase from FY 2016. Almost all of this increase is due to changes in the Water Supply Program monitoring of drinking water systems. The program implemented a new software system at the end of FY 2016. This new system provides for the tracking and auditing of several additional data items resulting in more than 41,000 additional audits.

There was a decrease in the number of enforcement actions this year as a continuing enforcement initiative for property owners who failed to renew rental registrations for the lead rental registry resulted in nearly 6,000 fewer enforcement action than in FY 2016. This initiative assists with the Department's ongoing efforts to reduce and eradicate childhood lead poisoning.

This year, penalties collected from environmental violators totaled \$3,233,531. This is a decrease from last year's total of \$3,735,405. Large changes in penalties collected often reflect the presence or absence of large settlements during the year. Collection of penalties sometimes takes place in a fiscal year after the violation is resolved. Large settlements can take longer to negotiate and collect than smaller amounts.

MDE has continued to prioritize compliance activities based on risks to public health and the environment.

MDE PERFORMANCE MEASURES EXECUTIVE SUMMARY

	2016 Totals	2017 Totals
PERMITTED SITES/FACILITIES Number of Permits/Licenses Issued Number of Permits/Licenses in Effect at Fiscal Year End	8,784 67,438	8,568 64,766
OTHER REGULATED SITES/FACILITIES Total Sites	179,779	162,068
INSPECTIONS Number of Sites Inspected Number of Sites Audited But Not Inspected Number of Inspections, Audits, Spot Checks	70,545 6,466 148,756	70,607 6,676 189,721
ENFORCEMENT ACTIONS Number of Compliance Assistance Rendered Number of Enforcement Actions Taken	17,069 14,829	16,811 8,249
PENALTIES Amount of Administrative or Civil Penalties Obtained*	\$3,731,060**	\$3,233,531
Supplemental Environmental Projects	6 (\$2,322,000)	3 (\$1,019,000)

^{*} This reflects the amount collected in the fiscal year, not the penalties assessed. Collection of penalties sometimes takes place in a fiscal year after the violation is resolved. Large settlements can take longer to negotiate and collect than smaller amounts.

ENFORCEMENT WORKFORCE

	Compon	action*		Work	force	
	Compen	Compensation*		Inspectors**		ancies***
	FY 2016	FY 2017	FY 2016	FY 2017	FY 2016	FY 2017
Air/Radiation	\$3,397,563	\$3,968,505	39.0	39.0	2.60	2.2
Land	\$5,396,387	\$5,813,401	72.0	74.0	6.92	5.0
Water	\$3,885,912	\$3,713,509	41.21	46.71	13.89	3.99
Total	\$12,679,862	\$13,495,415	152.21	159.71	23.41	11.19

^{* &}quot;Compensation" includes wages plus fringe benefits. The numbers do not include any operating expenses such as vehicles, travel, gasoline, supplies, or other related employment expenses.

^{**}Updated from previous report to account for refunds that were not taken out of the total.

^{** &}quot;Inspectors" represent the number of enforcement field inspectors budgeted for the fiscal year. These numbers do not include any administrative, management, or clerical staff associated with enforcement and compliance programs. This table represents total budgeted positions, not the actual number of inspectors currently on staff.

^{*** &}quot;FTE (full-time equivalent) vacancies" represent the number of full-time-equivalent positions that were vacant during the fiscal year.

SECTION 1-301(d) PENALTY SUMMARY

TOTAL AMOUNT OF MONEY DEPOSITED AS A RESULT OF ENFORCEMENT ACTIONS AS REQUIRED BY SECTION 1-301(d)*	FY 2016	FY 2017
Clean Air Fund (includes Air Quality and Asbestos)	\$132,660	\$136,800
Clean Water Fund (includes Water and Land administrations)	\$1,278,422	\$1,694,380
Hazardous Substance Control Fund	\$16,550	\$48,067
Nontidal Wetland Compensation Fund	\$45,000	\$0
Oil Disaster Containment Clean Up and Contingency Fund	\$150,357	\$70,198
Recovered from Responsible Parties (under §7-221)**	\$255,144	\$124,205
Sewage Sludge Utilization Fund (This fund is now included in the Clean Water Fund)	\$0	\$0

^{*} Includes <u>only</u> those funds <u>required</u> to be reported by the Environment Article, Section 1-301(d). Other penalties are reported by individual programs that total a higher amount since they are deposited into funds not required to be reported by 1-301(d). The Department total is \$3,233,531.

Please note this table reflects penalties <u>collected</u> during the fiscal year, not penalties assessed.

^{**} The number reported is strictly the total amount of money, as a result of enforcement, recovered by the Department from responsible parties in accordance with §7-221 of the Environment Article as called for in the statute.

MDE PERFORMANCE MEASURES ANNUAL SUMMARY

FY 1998 - 2004

MDE Performance Measure	1998	1999	2000	2001	2002	2003	2004
PERMITTED SITES/FACILITIES							
Number of Permits/Licenses							
Issued	8,972	8,350	9,710	9,573	9,671	11,988	11,264
Number of Permits/Licenses in							
Effect at Fiscal Year End	54,668	56,024	57,253	62,679	62,882	69,831	75,729
OTHER REQUIRATER							
OTHER REGULATED SITES/FACILITIES							
Other Sites	89,863	95,892	100,244	105,085	191,177	197,529	204,873
INSPECTIONS *							
Number of Sites Inspected	31,026	30,352	28,626	39,050	37,850	33,048	43,434
Number of Inspections, Audits,							
Spot Checks	81,372	83,899	90,488	103,782	108,043	98,550	106,845
ENFORCEMENT ACTIONS							
Number of Compliance	45.007	44700	45.004	45.000	40 500	44400	40.040
Assistance Actions Rendered Number of Enforcement Actions	15,837	14,709	15,831	15,032	16,523	14,120	18,646
Taken	1,134	1,391	977	1,542	1,541	2,311	1,856
Takon	1,134	1,001	577	1,042	1,541	2,011	1,000
PENALTIES							
Amount of Penalties Obtained							
(\$)**	1,145,731	1,206,629	2,093,526	1,334,499	1,523,890	2,321,563	1,781,526

^{*} Inspections:

Number of Sites Inspected: The number of individual sites physically visited and inspected for compliance.

Number of Inspections, Audits, Spot Checks: The total numbers of sites evaluated for compliance, including on-site inspections, record reviews, audits, and spot-check activities.

Each individual site can be inspected by several programs or by one program more than once, so the former is always less than the latter.

^{**} Amount of Penalties Obtained: The total dollar amount of penalty revenue collected during the fiscal year. Note that penalties can be collected in the fiscal year after the violation for which they are assessed. This table reflects the amount of revenue obtained ("collected") in the fiscal year as a result of all enforcement actions regardless of the fund into which they are deposited.

MDE PERFORMANCE MEASURES ANNUAL SUMMARY

FY 2005 - 2010

MDE Performance Measure	2005	2006	2007	2008	2009	2010
PERMITTED SITES/FACILITIES						
Number of Permits/Licenses Issued	10,799	10,737	10,455	11,463	10,043	8,982
Number of Permits/Licenses in Effect at Fiscal Year End	73,155	77,721	77,041	100,206	92,960	93,323
OTHER REGULATED SITES/FACILITIES						
Other Sites	222,673	239,612	253,715	257,744	117,421	158,112
INSPECTIONS *						
Number of Sites Inspected	43,722	55,294	47,723	44,161	44,587	45,332
Number of Inspections, Audits, Spot						
Checks	103,586	115,977	107,496	122,389	122,079	124,045
ENFORCEMENT ACTIONS						
Number of Compliance Assistance Actions Rendered	10,953	11,067	10,158	11,443	14,412	21,352
Number of Enforcement Actions		-			-	
Taken	1,395	1,946	2,004**	2,704**	2,901	3,099
PENALTIES						
Amount of Penalties Obtained (\$)***	1,631,054	2,803,685	2,248,131	3,970,275	6,516,601	5,099,340

* Inspections:

Number of Sites Inspected: The number of individual sites physically visited and inspected for compliance.

Number of Inspections, Audits, Spot Checks: The total numbers of sites evaluated for compliance, including on-site inspections, record reviews, audits, and spot-check activities.

Each individual site can be inspected by several programs or by one program more than once, so the former is always less than the latter.

^{**} These two numbers were corrected; they were previously reported as 2,011 and 2,699 respectively.

^{***} Amount of Penalties Obtained: The total dollar amount of penalty revenue collected during the fiscal year. Note that penalties can be collected in the fiscal year after the violation for which they are assessed. This table reflects the amount of revenue obtained ("collected") in the fiscal year as a result of all enforcement actions regardless of the fund into which they are deposited.

MDE PERFORMANCE MEASURES ANNUAL SUMMARY

FY 2011 - 2017

MDE Performance Measure	2011	2012	2013	2014	2015	2016	2017
PERMITTED SITES/FACILITIES							
Number of Permits/Licenses Issued	9,089	8,369	8,405	8,708	10,332	8,784	8,568
Number of Permits/Licenses in Effect at Fiscal Year End	92,195	92,271	92,537	78,588	69,088	67,438	64,766
OTHER RECHIATER							
OTHER REGULATED SITES/FACILITIES							
Other Sites	158,058	158,161	160,223	160,332	169,094	179,779	162,068
INSPECTIONS *							
Number of Sites Inspected	52,561	43,448	39,458	42,414	104,454	70,545	70,607
Number of Inspections, Audits, Spot Checks	129,213	122,046	118,836	126,337	183,192	148,756	189,721
ENFORCEMENT ACTIONS							
Number of Compliance Assistance Actions Rendered	21,323	21,121	18,200	20,536	16,762	17,069	16,811
Number of Enforcement Actions Taken	2,564	2,655	2,280	2,151	7,676	14,829	8,249
Turon	2,007	2,000	2,200	2,101	7,070	17,023	0,270
PENALTIES							
Amount of Penalties Obtained (\$)**	3,486,141	3,622,330	5,878,392	3,620,272	3,681,138	3,731,060***	3,233,531

* Inspections:

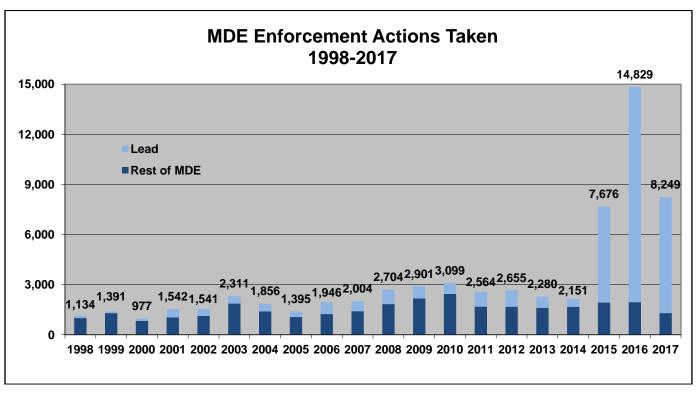
Number of Sites Inspected: The number of individual sites physically visited and inspected for compliance.

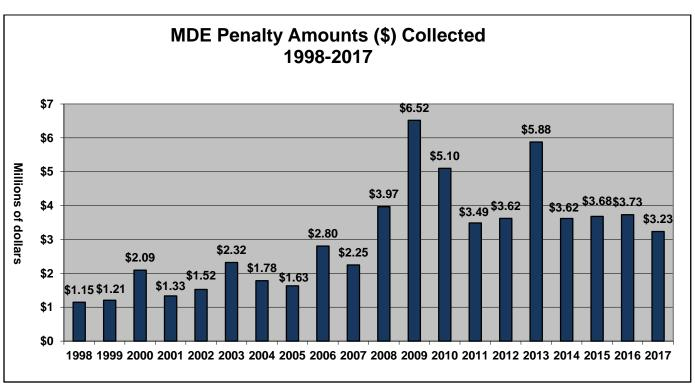
Number of Inspections, Audits, Spot Checks: The total numbers of sites evaluated for compliance, including on-site inspections, record reviews, audits, and spot-check activities.

Each individual site can be inspected by several programs or by one program more than once, so the former is always less than the latter.

^{**} Amount of Penalties Obtained: The total dollar amount of penalty revenue collected during the fiscal year. Note that penalties can be collected in the fiscal year after the violation for which they are assessed. This table reflects the amount of revenue obtained ("collected") in the fiscal year as a result of all enforcement actions regardless of the fund into which they are deposited.

^{***} FY 2016 updated from previous report to account for refunds that were not taken out of the total.





MDE'S ENFORCEMENT AND COMPLIANCE PROCESS and SERVICES TO PERMITTEES AND BUSINESSES

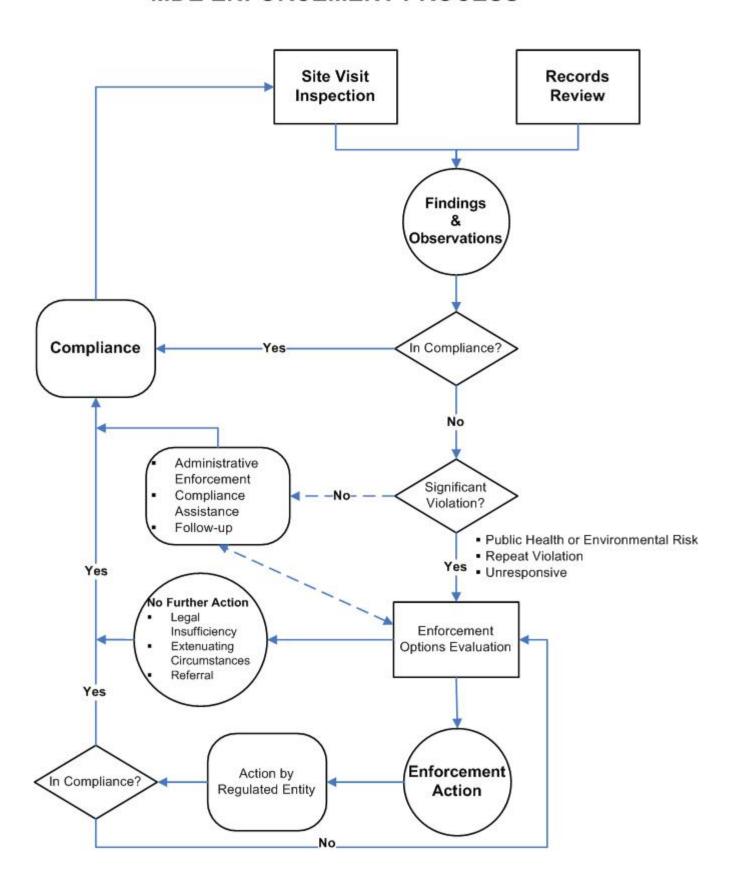
The Enforcement and Compliance Process

The enforcement and compliance processes used by MDE's air, water, and land administrations are authorized in different parts of the Environment Article and were established separately over a period of years. As a result, similar terminology may have technically different meanings for different programs. Despite technical differences, most enforcement programs share certain common functions that allow a year-to-year comparison. Most programs have inspection, monitoring, evaluation, and enforcement components.

Many programs also implement federal rules and regulations in addition to State requirements. In addition, the same individual, company, or facility may fall under the jurisdiction of several different environmental enforcement programs at the federal, state or local level.

If a minor violation such as a record-keeping or reporting error is discovered, a program may use discretion to allow the violator to correct the problem without imposing a penalty. In such cases, compliance assistance may be the most efficient method to achieve compliance with such requirements. Compliance assistance is a process that does not involve the use of a formal enforcement action and is explained in more detail on page 15. If an inspection reveals a significant violation, or if minor violations continue to recur and become a significant problem, then more enhanced actions are warranted. Such action may take the form of penalties, corrective orders, the filing of injunctions, and in some cases, criminal sanctions.

MDE ENFORCEMENT PROCESS



Supplemental Environmental Projects (SEPs)

MDE's approach to enforcement includes the use of Supplemental Environmental Projects (SEPs). SEPs are projects specifically undertaken to improve the environment by parties who are subject to penalty actions. Under certain limited circumstances, the value of the SEP is allowed by MDE to offset a portion of the penalty.

The U.S. Environmental Protection Agency encourages the use of SEPs for several reasons. First, SEPs add value to enforcement settlements because SEP dollars are spent directly on environmental projects. Second, SEPs require violators to go above and beyond technical compliance with minimum legal standards and thereby reach a higher level of environmental stewardship. Finally, and probably most importantly, SEPs are intended to achieve improvements to the environment that could not be accomplished with traditional penalties. Traditional penalties serve to punish current violations and deter future violations. SEPs accomplish those traditional purposes and provide a form of community service that improves the environment where the violation occurred.

MDE entered into three SEPs during FY 2017 with a total value of \$1,019,000. These SEPs were in the Air and Radiation Administration, the Land and Materials Administration, and the Water and Science Administration. The SEPs involved the replacement of lead-contaminated windows, electric vehicle infrastructure, producing a water quality-related conference, and other water quality projects.

Administration	Number of SEPs		Total Value	of SEPs
	2016	2017	2016	2017
Air and Radiation Administration				
	0	1	\$0	\$15,000
Land and Materials Administration				
	3	1	\$964,000	\$4,000
Water and Science Administration	3	1	\$1,358,000	\$1,000,000
TOTALS	6	3	\$2,322,000	\$1,019,000

Details about these SEPs can be found in Appendix F.

Contacts or Consultations with Businesses

Environment Article section 1-301(d) requires this report to "include information on the type and number of contacts or consultations with businesses concerning compliance with State environmental laws." This section identifies the two types of contacts MDE has with businesses to assist in bringing a site into compliance and to assure future compliance: compliance assistance and other consultations.

Compliance Assistance

Compliance assistance is used by MDE as one of the many tools to educate the regulated community before violations occur and--- in the case of non-serious violations--- to bring a site into complaince and to assure future compliance. This form of contact between businesses and MDE's inspectors is counted in the programs' performance measures tables under the category of "compliance assistance." As an element of MDE's compliance process, an inspector renders a tangible act of compliance assistance when the inspector:

- (a) Documents a specific past or current violation which the regulated entity corrects in the absence of a formal enforcement action; or
- (b) Documents a specific action or actions which the regulated entity has the option of undertaking to prevent the likelihood of potential future violations. The action or actions are voluntarily undertaken by the regulated entity in such manner and within such time period as deemed acceptable by MDE in the absence of a formal enforcement action.

For either (a) or (b), the MDE inspector must document the manner in which the regulated entity voluntarily achieved compliance. This definition of "compliance assistance" requires the action to be measurable, and objectively verifiable by a third party. This documents MDE's activities to keep facilities in compliance without the use of formal enforcement actions.

Consultations with Businesses

MDE provides other tools to educate businesses and other regulated entities. These include making guidance documents available, providing forms, and publishing information about new or updated requirements on MDE's website. MDE also works with businesses before they apply for permits to explain what permits will be required for a proposed activity and the application process for the required permits. Possible compliance requirements such as sampling, reporting, and record-keeping may also be explained.

The Department's website (http://www.mde.maryland.gov) provides additional information that businesses may use to determine compliance with environmental requirements:

- The Guide to Environmental Permits and Approvals provides detailed information about each of MDE's permit programs.
- MDE has made a number of permit applications and instructions for completion available online. MDE is also working to enable businesses to submit their permit applications via the Internet.

 MDE has created an Enforcement Webpage where information can be found concerning enforcement programs and current enforcement actions: http://www.mde.maryland.gov/AboutMDE/DepartmentalReports/Pages/AboutMDE/enfcomp.aspx

SECTION TWO ADMINISTRATION DETAILS

MEASURING ENFORCEMENT AND COMPLIANCE

MDE has been measuring, in a consistent fashion, the performance of its enforcement and compliance activities since 1998. This report standardizes the accomplishments of enforcement and compliance programs using metrics for the 31 enforcement areas that are the subject of this report.

Enforcement actions are taken by MDE's three media administrations:

Air: Includes air pollution and radiation programs.

Land: Includes oil control, solid and hazardous waste management, sewage sludge

utilization, animal feeding operations, scrap tire recycling, lead poisoning prevention, natural wood waste recycling, coal and mineral mining, oil and gas exploration and production, and hazardous substance clean-up programs.

Water: Includes drinking water, tidal and non-tidal wetlands, wastewater discharges,

water appropriation, waterway and floodplain construction, dam safety,

stormwater management and sediment and erosion control programs.

Organization of Section Two

Section Two is divided by administration and by enforcement area/program. First, an overall administration executive summary describes the enforcement and compliance efforts during this fiscal year, followed by key performance measures for that administration. Next, the sections for each enforcement area/program include the purpose of the program, its program's underlying authority. its enforcement process, summary of the successes/challenges, the performance measures table, and three charts comparing the past three fiscal years' data on inspection coverage; number of inspections, audits, and spot checks; and number of enforcement actions.

SAMPLE PERFORMANCE MEASURES TABLE

This key table presents an accounting of each program's activity. Definitions of each measure appear below. An example of the table with the lines numbered to correspond to the following definitions follows this list of definitions.

- 1. Permitted Sites/Facilities and Other Regulated Sites/Facilities: Measures of the MDE or Program workload.
 - Lines 2, 3, and 5-8: Identify the total universe of facilities over which the program has regulatory responsibility.
 - Line 2: Shows the number of new permits or permit renewals issued during the year.
 - Line 3: Shows the total number of permits that were in effect at fiscal year end.
 - Lines 5-8: Used by those programs that have regulatory responsibility for sites, facilities, and other entities that are not required to obtain a formal permit, but still fall under MDE's regulatory oversight.
- 9. Inspections and Audits: A measure of output.
 - Lines 10-12: Present numbers of sites evaluated for compliance. Inspections are defined as physical visits to the site to determine compliance, whether the visit involves walking around the site or a record review at the site. An audit is a review of records or self-monitoring reports performed off-site at MDE offices. These measures are reported separately to illustrate that many important regulatory oversight activities occur off-site.
 - Lines 13-15: Present numbers of inspections, audits and spot checks performed. The number of inspections is often substantially higher than the number of sites (comparing lines 12 and 15) because some sites are inspected more than one time during the year, depending on the degree of risk that the regulated entity poses to the public. Also, some individual sites are sufficiently large or diverse to warrant having different portions of the site, or different pieces of equipment, inspected separately.
- 16. Compliance Profile: A measure of the results accomplished.
 - Lines 17-19: A snapshot of the overall compliance status of the facilities inspected during the fiscal year.
 - Line 17: Identifies how many of the inspected sites were found with significant violations, providing a key element used to determine the inspection compliance rate (percentage) shown on line 18. If a site was found to have a significant violation, it was counted as being out of compliance, even if the site was brought back into compliance later in the year.

Line 18: The percentage of inspected sites with significant violations. Line 17 divided by Line 10 times 100.

Line 19: The enforcement "inspection coverage rate" measure. The "inspection coverage rate" is defined as the ratio of sites inspected divided by the total number of sites or regulated entities in that program's universe. "Sites" may include other than a single physical location since many programs have regulatory oversight responsibility for things other than facilities.

20. Significant Violations: A measure of what was found.

Lines 21 – 24: Record the total number and nature of the significant violations the program identified during the fiscal year. The specific definition of what constitutes a **significant** violation is determined by individual programs that have unique statutory and regulatory threshold requirements. MDE's general definition of a significant violation is any violation that requires MDE to take some form of remedial or enforcement action to bring the facility into compliance. MDE's Penalty Policy further clarifies this definition and can be found in Appendix E.

Line 21: Indicates how many significant violations resulted in an environmental or health impact.

Line 22: Counts how many significant violations were technical/preventative in nature. The distinction here is based on evidence or proof that MDE must present to establish the violation in a contested case.

- Cases that include evidence of actual physical damage to the environment or to a human being, such as samples, photographs, or direct observations, are counted as having an environmental or health impact.
- Cases in which documentary evidence, such as falsified discharge monitoring reports, lack of permits or failure to maintain records, are counted as technical/preventative on line 22.
- The distinction between physical and technical violations is made to avoid the misperception that all violations involve pollution or immediately endanger human health.
- Either environmental/health violations or technical/preventative violations can be considered significant or non-significant depending on the circumstances of the violations.

Line 23: Accounts for the number of significant violations carried over from last year. Note that for some programs this will not match the number of ongoing from the previous year's report. This is due updates in the database used for reporting that occur after the data is collected for this report. For these programs the number reported is what is in the database when the data for the report is collected.

Line 24: The sum of lines 21 through 23, the total number of significant violations the program attempted to resolve during the fiscal year.

25. Disposition of Significant Violations: What is the status?

Lines 26 and 27: Answer the question of how many enforcement responses were concluded for significant violations in the fiscal year and how many are going to be carried over to next year.

- Resolved means that (1) an enforcement action or compliance assistance has been taken, and (2) the violator either has completed any required corrective action or has an executed agreement to take the corrective action and has begun bringing the site back into compliance.
- An ongoing enforcement response is one that is still in process and the site or violator
 has not taken adequate steps to correct the violation. Cases remain ongoing if the
 violator does not respond to MDE's initial violation notification; hearings have been
 scheduled and not yet held; or the hearing is complete and the violator has chosen to
 appeal the order. "Ongoing" enforcement responses are those not yet finished.

28. Enforcement Actions and Penalties: What are the tools MDE uses to bring about compliance?

Lines 29 - 36: MDE has a number of different enforcement tools that can be used to achieve compliance.

Line 29: Captures how often the program used **compliance assistance**.

- Compliance assistance is rendered when written documentation states that the correction has been made or commenced. This number does not necessarily correspond to the number of significant violations found because potential problems, which have not yet become violations, when corrected and documented, are counted as compliance assistance.
- Using compliance assistance allows MDE to bring facilities into compliance and to assure future compliance. The first step in a process may turn into an enforcement action if violations are uncorrected or environmental harm is threatened. It is often implemented in less time and may reduce the environmental consequences of the violation.

Lines 30 through 32: Cover specific types of enforcement actions required to be reported under Environment Article Section 1-301(d). These are broken down into administrative and civil/judicial.

Line 33: The number of penalty actions and other enforcement actions not specifically designated above. These actions are primarily penalty actions, but they also include various forms of remedial requirements that do not fit the descriptions of the actions named in the statute.

Line 34: How often the program referred a matter to the Environmental Crimes Unit of the Attorney General's Office for possible criminal prosecution. These referrals are not

counted as resolved until there is a completed criminal case or the Crimes Unit has declined to take a criminal action, returned the case to the program and the program has taken an alternative form of enforcement.

Line 36: The amount of administrative or civil penalties obtained, monies collected during the fiscal year. The penalties recorded may have been imposed in prior years, but are collected in whole or in part during the reporting year.

SAMPLE FY 2017 PERFORMANCE MEASURES CHART

Performance Meas	sure		TOTAL
1. PERMITTED SITES/FACILITIES			•
2. Number of permits/licenses issued			
3. Number of permits/licenses in effect at fiscal year e	nd		
4. OTHER REGULATED SITES/FACILITIES			•
5. (other sites)			
6. (other sites)			
7. (other sites)			
8. (other sites)			
9. INSPECTIONS			
10. Number of sites inspected ("inspected" defined as	at the site)		
11. Number of sites audited but not inspected (places	,	wed submittals	
but did not go to the site)			
12. Number of sites evaluated for compliance (sum of	the two measure	es above, same	
as #11 on the prior charts)13. Number of inspections, spot checks (captures numbers)	shor of complian	an antivition of	
sites)	nber of compliant	de activities at	
14. Number of audits (captures number of reviews of	fila/aubmittala far	compliance)	
15. Number of inspections, audits, spot checks (sum of			
same as #12 on the prior charts)	n the two measu	res above,	
16. COMPLIANCE PROFILE			
	tuiolotiona		
17. Number of inspected sites/facilities with significant			
18. Percentage of inspected sites/facilities with signific			
19. Inspection coverage rate (number of sites inspect	ed/coverage univ	erse)	
20. SIGNIFICANT VIOLATIONS		mn a at	Γ
21. Number of significant violations involving environm			
22. Number of significant violations based on technical			
23. Number of significant violations carried over await	ing disposition in	om previous	
fiscal year 24. Total number of significant violations (sum of the t	hroe moodures o	hovo)	
		bove)	
25. DISPOSITION OF SIGNIFICANT VIOLATION	NO		
26. Resolved			
27. Ongoing			
28. ENFORCEMENT ACTIONS			
29. Number of compliance assistance rendered		I o : ::/: :: : . I :	
	Administrative	Civil/Judicial	TOTAL
30. Number of show cause, remedial, corrective			
actions issued			
31. Number of stop work orders			
32. Number of injunctions obtained			
33. Number of penalty and other enforcement			
actions	<u> </u>		
34. Number of referrals to Attorney General for possib	le criminal action		
35. PENALTIES			
36. Amount of administrative or civil penalties obtaine	d (\$ collected in I	FY)	

This page intentionally left blank.

AIR AND RADIATION ADMINISTRATION

Air and Radiation Administration Executive Summary

The Air and Radiation Administration (ARA) conducts enforcement and compliance activities in three programmatic areas: air quality, asbestos, and radiation.

The Air Quality Compliance Program devotes a significant portion of its capacity to ensuring compliance at approximately 600 high-impact sources. This category includes facilities such as power plants, incinerators, and large industrial operations. In addition to on-site inspections, compliance staff reviews report submittals, stack test results, sampling results, and continuous monitoring summaries to assess compliance at regulated facilities.

The low-impact facilities category is one in which only a small percentage of sources are inspected. This is due to the large numbers of these sources and the relatively low impact of any particular violation. This category includes sources such as paint spray booths, dry cleaners, emergency generators, and gas stations.

The Air Quality Compliance Program received over 400 air quality complaints in FY 2017. The Program responds to all complaints by telephone and, based on the nature of the complaint, identifies and places priority on those that require a field inspection. Some complaint situations may need multiple follow-up inspections to address the concerns of the complainants and to ensure compliance with air quality requirements.

In the Asbestos Division, contractors intending to abate asbestos are required to notify MDE. MDE inspects as many of these projects as possible, generally focusing on the more substantial projects. Some demolition projects are also inspected. The number of asbestos notifications received in FY 2017 was 2,835.

The Radiological Health Program (RHP) regulates both electronic sources of radiation and materials that are radioactive to prevent the general public and occupational workers from receiving any unnecessary exposure to radiation. Also, RHP is the primary State responder to public hazards involving radioactive materials, such as transportation incidents or a nuclear utility accident.

The Radiation Machines Division continues to implement the requirement for x-ray machine owners to conduct maintenance on a prescribed regular basis. X-ray machine owners are required to submit the maintenance reports to the Division where they are reviewed for possible compliance issues.

The Radioactive Materials Licensing and Compliance Division continues to maintain focus on implementing, through the licensing and inspection process, increased security controls for those licensees with sufficient quantities and types of radioactive materials. Other priorities include the evaluation of the radiation safety and engineering aspects of a sealed source medical device prior to allowing its use and sale across the nation, training of state and local personnel to assure statewide preparedness for a nuclear utility accident, and

assistance in statewide implementation of a preventive radiological nuclear detection system.

Air and Radiation Administration Performance Measures Executive Summary

	2016 Totals	2017 Totals
PERMITTED SITES/FACILITIES Number of Permits/Licenses Issued Number of Permits/Licenses in Effect at Fiscal Year End	1,506 30,648	1,327 30,010
OTHER REGULATED SITES/FACILITIES Other Regulated Sites	3,746	3,886
INSPECTIONS Number of Sites Inspected Number of Sites Audited but Not Inspected Number of Inspections, Audits, Spot Checks	3,256 1,045 22,786	3,743 1,118 24,533
ENFORCEMENT ACTIONS Number of Compliance Assistance Rendered Number of Enforcement Actions Taken *	309 131	535 140
PENALTIES Amount of Administrative or Civil Penalties Obtained	\$271,198	\$437,102

^{*} The total of enforcement actions for each program as listed in the chart for each.

Ambient Air Quality Control

PURPOSE

There are approximately 12,000 stationary sources of air emissions registered in Maryland. The Air Quality Compliance Program is responsible for ensuring that these sources comply with applicable air pollution control requirements. Approximately 200 of these sources emit more than 95% of all the pollutants emitted from stationary sources. These 200 highemitting sources and an additional 400 or so priority sources receive a high level of scrutiny. The additional priority sources are selected due to concerns regarding potential emissions, toxic air pollutant emissions, potential for nuisance impact, impact on the general welfare, or the potential for significant risk to public health or the environment. This group of approximately 600 sources includes facilities such as power plants, large industrial operations, manufacturing plants, asphalt plants, and incinerators. This group varies slightly in number from year to year due to start-up of new sources, shut-down of existing sources, or sources reducing emissions or using less toxic materials to the point where they are no longer considered priority sources and thus do not demand close scrutiny. The remainder of the 12,000 sources are generally smaller in terms of their emissions or their impacts and are considered to be of lesser risk to public health or the environment. Examples of these smaller sources include dry cleaning operations, gas stations, charbroilers, small boilers, paint spray booths, and degreasing machines. For this reason, performance measures information is presented in two categories, High-Impact Air Emission Facilities and Low-Impact Air Emission Facilities.

AUTHORITY

FEDERAL: Clean Air Act, Title I, Section 110

STATE: Environment Article, Title 2; COMAR 26.11

PROCESS

In inspecting facilities, a major focus is given to those approximately 600 sources described above that are considered a potential significant risk to public health or the environment. Often, multiple inspections are performed at these sources over the course of a year. Inspections are both announced and unannounced, depending on the nature and purpose of the inspection. Attention is given to smaller, lower-risk sources through special initiatives that may focus on inspecting all sources within a particular source category, spot checks of a percentage of sources in a category where the category contains a large number of small sources, and the education of trade groups and equipment operators and owners.

SUCCESSES/CHALLENGES

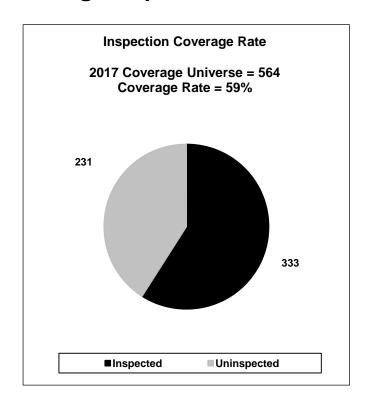
Ensuring compliance at high-impact sources continues to be the focus of the Program's resources, and this focused attention contributes to the high compliance rate for this category. In addition to on-site inspections, the Program reviews compliance certifications, report submittals, stack test results, sampling results, and continuous monitoring summaries to assess compliance at regulated facilities.

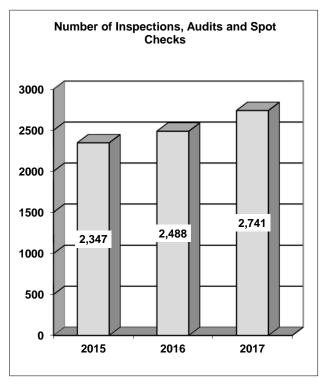
This page intentionally left blank.

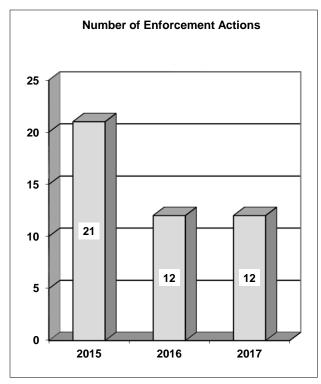
Ambient Air Quality Control High-Impact Facilities

Performance Measure					
PERMITTED SITES/FACILITIES					
Number of sites/facilities			564		
Number of permits/licenses issued			231		
Number of permits/licenses in effect at fiscal year end			3,899		
INSPECTIONS					
Number of sites inspected ("inspected" defined as at the	e site)		333		
Number of sites audited but not inspected			167		
Number of sites evaluated for compliance					
Number of inspections, spot checks (captures number	of compliance ac	ctivities at sites)	992		
Number of audits (captures number of reviews of file/si			1,749		
Number of inspections, audits, spot checks			2,741		
COMPLIANCE PROFILE					
Number of inspected sites/facilities with significant violation	ations		5		
Percentage of inspected sites/facilities with significant violations					
Inspection coverage rate (number of sites inspected/co	verage universe)	59%		
SIGNIFICANT VIOLATIONS					
Number of significant violations involving environmenta	al or health impac	ct .	6		
Number of significant violations based on technical/pre	ventative deficie	ncies	3		
Number of significant violations carried over awaiting d	isposition from p	revious fiscal			
year			11		
Total number of significant violations			20		
DISPOSITION OF SIGNIFICANT VIOLATIONS					
Resolved			8		
Ongoing			12		
ENFORCEMENT ACTIONS					
Number of compliance assistance rendered			82		
	Administrative	Civil/Judicial	Total		
Number of show cause, remedial, corrective actions					
issued	0	0	0		
Number of stop work orders	0	0	0		
Number of injunctions obtained	0	0	0 12		
Number of penalty and other enforcement actions 0 12					
Number of referrals to Attorney General for possible criminal action					
PENALTIES					
Amount of administrative or civil penalties obtained (\$	collected in FY)		\$130,000		

Ambient Air Quality Control High-Impact Facilities



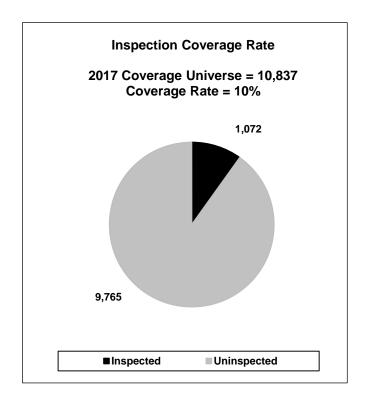


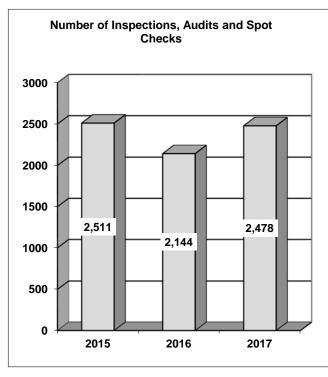


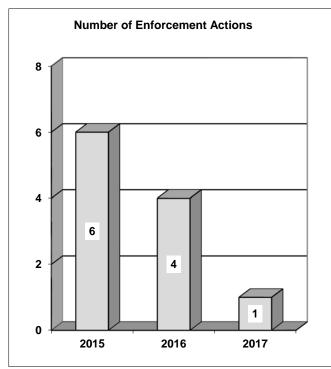
Ambient Air Quality Control Low-Impact Facilities

Performance Measure			TOTAL
PERMITTED SITES/FACILITIES			
Number of sites/facilities			10,837
Number of permits/licenses issued			268
Number of permits/licenses in effect at fiscal year end			20,144
INSPECTIONS			
Number of sites inspected ("inspected" defined as at the site)			1,072
Number of sites audited but not inspected			755
Number of sites evaluated for compliance			1,827
Number of inspections, spot checks (captures number of compliance activities at sites)			1,192
Number of audits (captures number of reviews of file/submittals for compliance)			1,286
Number of inspections, audits, spot checks			2,478
COMPLIANCE PROFILE			
Number of inspected sites/facilities with significant violations			2
Percentage of inspected sites/facilities with significant violations			<1%
Inspection coverage rate (number of sites inspected/coverage universe)			10%
SIGNIFICANT VIOLATIONS			
Number of significant violations involving environmental or health impact			1
Number of significant violations based on technical/preventative deficiencies			1
Number of significant violations carried over awaiting disposition from previous fiscal			
year			0
Total number of significant violations (sum of the three measures above)			2
DISPOSITION OF SIGNIFICANT VIOLATIONS			
Resolved			1
Ongoing			1
ENFORCEMENT ACTIONS			
Number of compliance assistance rendered			69
	Administrative	Civil/Judicial	Total
Number of show cause, remedial, corrective actions			
issued	0	0	0
Number of stop work orders	0	0	0
Number of injunctions obtained	0	0	0
Number of penalty and other enforcement actions	1	0	1
Number of referrals to Attorney General for possible criminal action			0
PENALTIES			
Amount of administrative or civil penalties obtained (\$ collected in FY)			\$800

Ambient Air Quality Control Low-Impact Facilities







Air Quality Complaints

PURPOSE

In addition to the almost 12,000 registered or permitted sources of air emissions in Maryland, there are numerous potential sources of air pollution that are not required to be registered or permitted by the Department. Examples include some composting operations, construction sites, open burning activities, hot-tar roofing operations, material storage piles, welding and burning activities, and certain portable operations of short duration. These sites or activities can create nuisance conditions such as odors or fugitive dust. The Air Quality Compliance Program responds to complaints regarding nuisance odors and dust from both permitted and non-permitted operations.

AUTHORITY

STATE: Environment Article, Title 2; COMAR 26.11

PROCESS

Complaints are addressed in a number of ways depending on the nature of the complaint. A complaint situation may be of sufficient severity to warrant an immediate site visit. Complaints arising from severe nuisance situations generally result in the Department receiving multiple and separate complaints for a single situation. A complaint situation can also be a sporadic occurrence, which may lead to increased surveillance of a site in an attempt to verify the existence of a problem, which may lead to a formal inspection. Some complaints, particularly where only an explanation of what is allowed is needed, can be resolved through phone contact or letters.

If the complaint investigation reveals a violation at a permitted site, the violation and subsequent enforcement action is counted under the ambient air quality control program's performance measures chart. Only those violations that occur at non-permitted sites are counted here; most violations in this category are related to open burning activities or the creation of off-site nuisances caused by odors or dust from sites. Violations such as these rarely result in actual harm, but have the potential to cause harm to the environment or public health, and on this basis are included in this report. Nearly all violations in this program are resolved without the need to take enforcement action, as they generally relate to short-lived activities, are quickly corrected (often at the time of inspection), do not reoccur, and result in no actual harm to public health or the environment.

SUCCESSES /CHALLENGES

The Air Quality Compliance Program received over 400 complaints in FY 2017. The Program responds to all complaints by telephone, prioritizing those that merit a field inspection. Some complaint situations need multiple follow-up inspections to ensure compliance with air quality requirements. Based on their nature, some complaints at non-permitted sites may need follow-up enforcement action to achieve compliance.

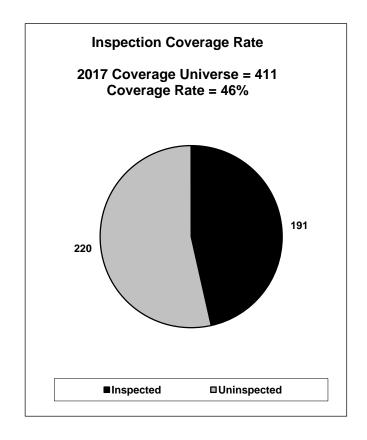
This page intentionally left blank.

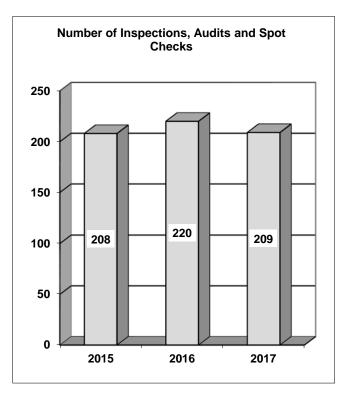
Air Quality Complaints

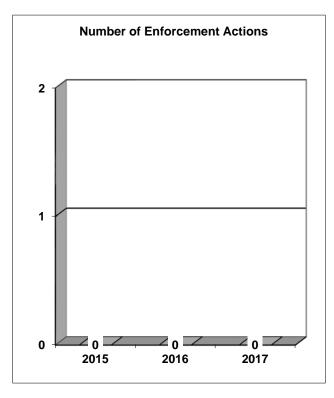
Performance Measure			TOTAL
PERMITTED SITES/FACILITIES			
Number of sites/facilities			N/A
Number of permits/licenses issued			N/A
Number of permits/licenses in effect at fiscal year end			N/A
OTHER REGULATED SITES/FACILITIES			
Complaints received at all sites			411
Complaints received at unregistered/unpermitted sites			302
INSPECTIONS			
Number of unregistered/unpermitted sites inspected ("i			123
Number of inspections, spot checks at unregistered/un	permitted sites (d	captures	
number of compliance activities at sites)			209
Number of initial complaint inspections at all sites*			191
COMPLIANCE PROFILE			
Number of inspected sites/facilities with significant violations			0
Percentage of inspected sites/facilities with significant			0%
Inspection coverage rate (number of sites inspected/co	verage universe)	46%
SIGNIFICANT VIOLATIONS			
Number of significant violations involving environmental or health impact			0
Number of significant violations based on technical/preventative deficiencies			0
Number of significant violations carried over awaiting disposition from previous fiscal			
year			0
Total number of significant violations (sum of the three measures above)			0
DISPOSITION OF SIGNIFICANT VIOLATIONS			
Resolved			0
Ongoing			0
ENFORCEMENT ACTIONS			
Number of compliance assistance rendered			18
	Administrative	Civil/Judicial	Total
Number of show cause, remedial, corrective actions			
issued	0	0	0
Number of stop work orders	0	0	0
Number of injunctions obtained	0	0	0
Number of penalty and other enforcement actions 0 0			0
Number of referrals to Attorney General for possible criminal action			0
PENALTIES			
Amount of administrative or civil penalties obtained (\$ collected in FY)			\$0

^{*}This line includes responses to complaints at permitted sites and unregistered/unpermitted sites and is used to calculate the coverage rate for complaints. The inspections and any enforcement actions at any permitted sites are captured in the sections for registered sources.

Air Quality Complaints







Asbestos

PURPOSE

The Air Quality Compliance Program's Asbestos Division manages the licensing of asbestos removal contractors and oversees their efforts when removing or encapsulating asbestos to ensure that asbestos is handled in a manner that is protective of human health. Any project that involves demolition or the removal of more than 240 linear feet or more than 160 square feet of asbestos-containing material is subject to federal standards under EPA's National Emission Standards for Hazardous Air Pollutants (NESHAP) program. All projects are subject to additional requirements under state laws and regulations. Projects can range from something as small as a single pipe wrapping to a major removal project at a power plant or other large facility.

AUTHORITY

FEDERAL: Clean Air Act, Title 1, Section 112

STATE: Environment Article, Title 6, Subtitle 4; COMAR 26.11.21

PROCESS

Removing or encapsulating asbestos is required to be done by a contractor licensed by MDE. The contractor is required to notify the Division of the location of the activity and the approximate amount of asbestos-containing material to be removed or encapsulated prior to undertaking the work. From the information contained in the notification, the Division will determine whether the project is required to meet federal standards. About a quarter of all asbestos projects undertaken are subject to federal program requirements. Projects subject to such requirements are considered a priority and an inspection will generally take place. Priority is also given to inspecting contractors with poor performance records, projects in close proximity to other priority projects (for inspection efficiency) and projects for which complaints have been lodged. The focus of an inspection is on determining whether a contractor is adhering to the standards designed to protect workers and the public from exposure to asbestos. Some sites, such as demolition sites, where no notification has occurred but where asbestos may be encountered, are also inspected.

INSPECTION COVERAGE RATE

The inspection coverage rate is computed as the number of sites inspected divided by the number of notifications received. Note that the Division receives notifications for any amount of asbestos that is disturbed. This will include notifications for one to two feet of removal in which the project will last for maybe two hours, to notification for thousands of linear and square feet, in which the project may last up to twelve months. State law governs the notification process for small projects, and requires only that the contractor notify the Department before the project begins. The larger projects are governed by federal requirements, and the contractor is required to notify at least ten days prior to beginning the project. It is more likely that an inspection will take place at a site where removal will last a day or more. The Division is required by state law to annually inspect at least one asbestos removal project by each contractor. The Division meets this requirement.

SUCCESSES/CHALLENGES

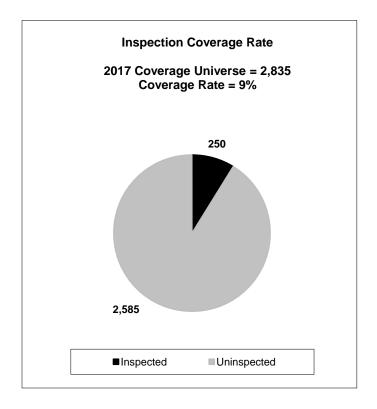
Contractors intending to abate asbestos are required to notify MDE. MDE generally inspects projects focusing on the more substantial projects. In FY 2017, the Asbestos Division inspected about 9% of sites that provided notification to MDE.

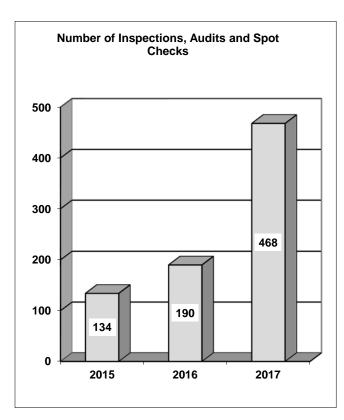
In FY 2017, inspection staff spent time administering the asbestos testing. MDE is seeking a third party test administrator to run the test so the staff can dedicate their time to inspections.

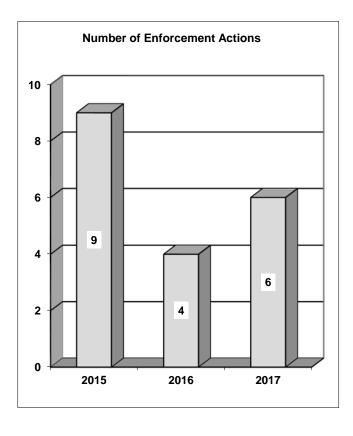
Asbestos

Performance Measure			TOTAL
PERMITTED SITES/FACILITIES			
Number of permits/licenses issued (Asbestos Contractor Licenses)			143
Number of permits/licenses in effect at fiscal year end	·		143
OTHER REGULATED SITES/FACILITIES			
Number of asbestos notifications received			2835
INSPECTIONS			
Number of sites inspected ("inspected" defined as at the	e site)		250
Number of sites audited but not inspected (places when	e MDE reviewed	submittals but	
did not go to the site)			0
Number of sites evaluated for compliance (sum of the t			250
Number of inspections, spot checks (captures number	of compliance acti	vities at sites)	468
Number of audits (captures number of reviews of file/su	ıbmittals for comp	liance)	0
Number of inspections, audits, spot checks (sum of the	two measures ab	ove)	468
COMPLIANCE PROFILE			
Number of inspected sites/facilities with significant viola			10
Percentage of inspected sites/facilities with significant v			4%
Inspection coverage rate (number of sites inspected/co	verage universe)		9%
SIGNIFICANT VIOLATIONS			
Number of significant violations involving environmental or health impact			40
Number of significant violations based on technical/preventative deficiencies			0
Number of significant violations carried over awaiting disposition from previous fiscal year			6
Total number of significant violations (sum of the three measures above)			46
DISPOSITION OF SIGNIFICANT VIOLATIONS			
Resolved			5
Ongoing			41
ENFORCEMENT ACTIONS			
Number of compliance assistance rendered			18
1	Administrative	Civil/Judicial	Total
Number of show cause, remedial, corrective actions			
issued	0	0	0
Number of stop work orders	0	0	0
Number of injunctions obtained	0	0	0
Number of penalty and other enforcement actions 6 0			6
Number of referrals to Attorney General for possible criminal action			0
PENALTIES			
Amount of administrative or civil penalties obtained (\$ collected in FY)			\$6,000

Asbestos







Radiation Machines Division

PURPOSE

The Radiation Machines Division (RMD) regulates manufactured electronic sources of radiation to minimize the amount of unnecessary radiation exposure received by the general public and machine operators. These electronic radiation sources include dental and veterinary x-ray machines, mammography (breast imaging) machines, diagnostic and therapeutic radiation machines, security screening devices and other electronic radiation devices used in research or industry.

State regulations, which derive in part from U.S. Food and Drug Administration (FDA) statutory and regulatory directives, require that all radiation exposures be "As Low As Reasonably Achievable" (ALARA). Radiation exposure can cause adverse health effects, with risk that varies depending upon the amount of radiation received, frequency of radiation exposures, and radio-sensitivity of body parts. Although the medical benefits of radiologic diagnostic and therapeutic treatment procedures far outweigh potential risks of sustained biological damage, evidence suggests that cells in the human body can be damaged by numerous small exposures over time and that these multiple exposures have a cumulative health effect that may be as detrimental as receiving a single large exposure. Due to the increased use of radiation for diagnostic and therapeutic procedures, there continues to be a growing awareness of the impacts on human health from radiation machines. To some degree, x-ray imaging has replaced procedures that do not require radiation, such as ultrasound or magnetic resonance imaging, causing the general public to have an increased level of radiation exposure.

AUTHORITY

FEDERAL: Radiation Control for Health and Safety Act of 1968, 21CFR1000;

Mammography Quality Standards Act; 21CFR900

STATE: Environment Article, Title 8 "Radiation";

COMAR 26.12. Radiation Management

PROCESS

The RMD ensures all radiation machine facilities are inspected on cycles required by statute, regulation, administrative policy, or contract. Note that mammography inspection reports are provided to the FDA for follow-up enforcement actions, but the FDA's response actions are not included in this report.

Dental, veterinary, and mammography facilities are required to renew the radiation machine facility registration of their x-ray equipment every two years. Facilities with x-ray machines subject to certification are required to renew the radiation machine facility registration on the same schedule as the certification inspection frequency presented in the chart shown later below.

SUCCESSES/CHALLENGES

Successes in FY 2017 include the continued high rate of compliance for medical, veterinary, and mammography facilities. A contributing factor to the high compliance rate is that radiation machine facilities are required to have preventive maintenance performed on their radiation machines at the interval recommended by the manufacturer for each machine. If an interval is not specified, the maintenance must be performed every 12 months. For a radiation machine, the potential consequence of failure to perform recommended maintenance is greater radiation exposure than clinically necessary to patients and occupational workers. Facility compliance with preventive maintenance requirements is maintained through compliance assistance and enforcement, as appropriate.

Regulated facilities have the capability to submit documents electronically, which allows for a more efficient and timely method of documents.

The chart below shows the types of facilities regulated and the frequency at which they are inspected. Note that the words machine and tube are used interchangeably.

Facility Type	Registered X-ray Tubes*	Inspection Frequency
High Energy & Particle Accelerators	2 facilities, 2 certified tubes	Annual
Medical (Therapy) Accelerators	44 facilities, 114 certified tubes	Annual
Hospitals	59 facilities, 1,272 certified tubes	Biennial
Physicians: Chiropractic, MD, GP, Podiatric	1,273 facilities, 2,474 certified tubes	Biennial
Industrial	336 facilities, 768 certified tubes	Triennial
Dental	2,801 facilites, 10,329 tubes	Triennial
Veterinary	644 facilities, 708 tubes	Triennial
Mammography	135 facilities, 212 tubes	Annual

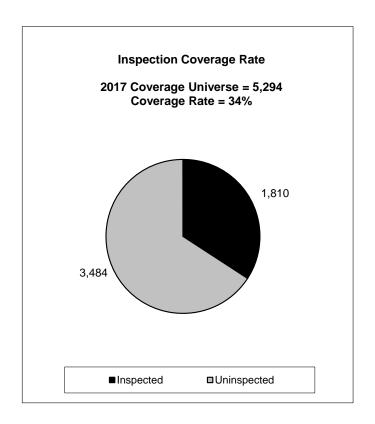
^{*}Code of Maryland Regulations (COMAR) 26.12.03 states that "Radiation Machine" means a device that is capable of producing radiation. On any radiation-producing equipment with more than one x-ray tube, or other single point from which radiation may be emitted, each x-ray tube or radiation emission point is considered a separate radiation machine. "Tube" is defined in COMAR 26.12.01.01 as an x-ray tube or other single point from which radiation may be emitted.

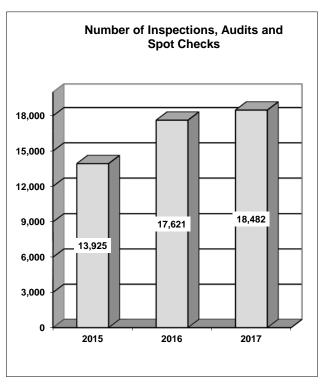
Radiation Machines

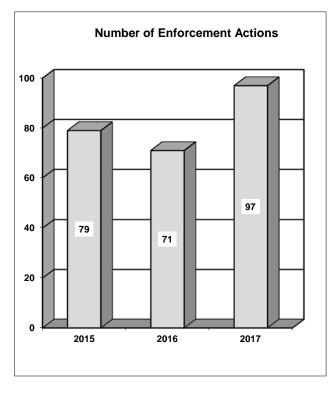
Performance Measure				
PERMITTED SITES/FACILITIES				
Number of new facility registrations issued				
Number of facility registrations in effect at fiscal year end			5,294	
OTHER REGULATED SITES/FACILITIES				
Number of service companies registered at fiscal year	end		312	
Number of licensed private inspectors at fiscal year en	d		81	
Number of plan review or area surveys reviewed at fisc	cal year end		196	
INSPECTIONS				
Number of sites inspected ("inspected" defined as at the	ne site)		1,810	
Number of sites audited but not inspected (places whe	re MDE reviewed	submittals but		
did not go to the site) (shielding reviews)			196	
Number of sites evaluated for compliance (sum of the	two measures ab	ove)	2,006	
Number of inspections, spot checks (captures number			4,434	
Number of audits (captures number of reviews of file/s			14,048	
Number of inspections, audits, spot checks (sum of the			18,482	
COMPLIANCE PROFILE		• • • • • • • • • • • • • • • • • • • •	,	
Number of inspected sites/facilities with significant violations	ations		232	
Percentage of inspected sites/facilities with significant			13%	
Inspection coverage rate (number of sites inspected/co) *	34%	
SIGNIFICANT VIOLATIONS				
Number of significant violations involving environmental or health impact				
Number of significant violations based on technical/preventative deficiencies			405	
Number of significant violations carried over awaiting disposition from previous fiscal			143	
year**				
Total number of significant violations (sum of the three	measures above	()	548	
DISPOSITION OF SIGNIFICANT VIOLATIONS				
Resolved			455	
Ongoing			93	
ENFORCEMENT ACTIONS				
Number of compliance assistance rendered			0	
	Administrative	Civil/Judicial	Total	
Number of show cause, remedial, corrective actions				
issued	9	0	9	
Number of stop work orders	0	0	0	
Number of injunctions obtained	0	0	0	
Number of penalty and other enforcement actions	88	0	88	
Number of referrals to Attorney General for possible criminal action			0	
PENALTIES				
Amount of administrative or civil penalties obtained (\$	collected in FY)		# 004.000	
			\$281,302	

^{*} Coverage is computed as the number of sites inspected divided by the sum of the number of facility registrations, the number of registered service providers, and the number of licensed private inspectors.

Radiation Machines







Radioactive Materials Licensing and Compliance

PURPOSE

The Radioactive Materials Licensing and Compliance Division (RAMLCD) regulates the use, handling and control of radioisotopes at hospitals, cancer treatment facilities, diagnostic imaging centers, private medical practices, industrial irradiators, engineering firms, research laboratories, academic institutions, nuclear pharmacies, and manufacturers and distributors of sealed sources and devices (SS&D) in accordance with U.S. Nuclear Regulatory Commission(NRC) guidance and criteria. Regulation is accomplished through the issuance of licenses and though inspection of the licensees and serves to protect the health and safety of radiation workers and the general public. Facility radiation safety programs and authorized activities are evaluated during the licensing and inspection process to ensure compliance with Maryland Regulations for the Control of Ionizing Radiation in such areas as radiation safety, security, storage and control, transportation, disposal, training of personnel, possession of protective devices, and control of radiation hazards. The RAMLCD also regulates companies licensed in other jurisdictions that use radioactive material in Maryland under the terms and conditions of reciprocal recognition. The RAMLCD is the primary State responder to radiological events such as transportation incidents, loss of control and theft of radioactive material in Maryland. The RAMLCD also provides radiological technical input and coordination for statewide emergency preparedness in the areas of shipment of high level radioactive waste through Maryland: increased security at certain types of facilities possessing high risk radioactive material, facilitation of training of local responders to radiation emergencies and assistance in the evaluation, coordination, and implementation of policies and procedures for preventive radiological nuclear detection. The RAMLCD performs engineering and radiation safety evaluations of the ability of sealed sources and devices to safely contain radioactivity under the conditions of use for sealed sources and devices manufactured in Maryland. These evaluations are summarized in registrations that are maintained by the NRC in the National Sealed Source and Device Registry. General Licenses are used to regulate low strength radiation devices that have inherent safety features. Such licenses are issued by the manufacturer and registered with the RAMLCD. The RAMLCD monitors and tracks the transfer and disposal of these generally licensed devices.

AUTHORITY

FEDERAL: Atomic Energy Act of 1954, as amended;

10 CFR (Nuclear Regulatory Commission) Parts 1-171

STATE: Environment Article, Title 8; "Radiation";

COMAR 26.12. Radiation Management

PROCESS

The RAMLCD issues licenses with a seven-year term for approximately 50 types of radioactive material uses. The RAMLCD inspects facilities for compliance with radiation regulations and adherence to license conditions and radiation safety procedures and practices. Inspections are performed by one inspector or a team of inspectors at a frequency based on the quantity, activity and toxicity of the material, the potential hazard resulting from the use, and the nature of the operation. Inspection frequency ranges from

annual to every five years. When violations occur, corrective actions are required and verified. RAMLCD also conducts investigations throughout Maryland in response to incidents and allegations. The RAMLCD also oversees the decommissioning of previously-licensed facilities, conducts safety evaluations on sources and devices, and performs prelicensing visits to all applicants prior to the issuance of a new license. Additionally, the RAMLCD performs inspections on at least 25% of the most hazardous radiation operations conducted in Maryland by out-of-state radioactive material licensees under reciprocal recognition of their licenses. RAMLCD maintains an equipped and trained radiological emergency response team with a mission to respond on a 24/7 basis to radiological emergencies in the public domain and to provide technical assistance to local law enforcement and emergency responders.

SUCCESSES/CHALLENGES

Successes in FY 2017 include maintaining an adequate and compatible Radioactive Materials Program in accordance with NRC criteria, continued implementation of the State's Preventive Radiological Nuclear Detection activities and maintenance of response capabilities, the full implementation of federally mandated radioactive material security regulations for licensee's with high risk sources and the continuation of training of State and local personnel to ensure statewide preparedness for a nuclear utility accident. The RAMLCD, with the assistance of the U.S. Department of Energy's National Nuclear Security Administration, continues to remove large quantities of unwanted radioactive material from the state in the effort to eliminate potential security threats. Furthermore, the RAMLCD licensed the first GammaPod, a new high-precision, image-guided radiation therapy system specifically designed to treat early-stage breast cancer. The license has enabled clinical trials to begin at the University of Maryland Medical Center. GammaPod has the potential to significantly shorten the treatment time to a few sessions over the course of a week and, in the future, potentially eliminate the need for surgery in select patients. In parallel, the RAMLCD completed the Sealed Source Device Registration of the GammaPod that will enable the manufacturer to fabricate and distribute this device from their Maryland facility.

INSPECTION COVERAGE RATE

The following chart shows the inspection frequency, the number of licenses that are inspected at that frequency, and an example of the type of licenses:

Inspection Frequency	Number of Licenses	Examples of License Types
		Gamma Knife (cancer therapy)
Annual	4	Gamma Pod (breast cancer therapy)
		Industrial Radiography
		Manufacturing and Distribution
		Panoramic Irradiators
2 Years	46	Medical Research
		Nuclear Pharmacies
		Remote Afterloader (cancer therapy)
		Self Shielded Irradiators
		Hospitals and Medical Facilities
3 Years	130	Brachytherapy (cancer therapy)
		Mobile Nuclear Medicine
		Academic Research
		Portable and Fixed Nuclear Gauges
E Voors	350	Diagnostic Nuclear Medicine
5 Years	Research Laboratories	
		General License Distribution

Notes for above table:

Licenses inspected in the annual, two-year and three-year inspection frequencies are the most complex and represent those types of radioactive material activities with the greatest radiation hazards to users and members of the general public.

This page intentionally left blank.

Radioactive Materials

Performance Measure			
PERMITTED SITES/FACILITIES			
Number of permits/licenses issued			325
Number of permits/licenses in effect at fiscal year end			530
OTHER REGULATED SITES/FACILITIES			
Sources from other jurisdictions			51
INSPECTIONS			
Number of sites inspected ("inspected" defined as at the	ne site) [*]		155
Number of sites audited but not inspected (places whe did not go to the site)	re MDE reviewed	d submittals but	0
Number of sites evaluated for compliance (sum of the	two measures ab	ove)	172***
Number of inspections, spot checks (captures number	of compliance ac	ctivities at sites)	155
Number of audits (captures number of reviews of file/s	ubmittals for com	pliance)	0
Number of inspections, audits, spot checks (sum of the	e two measures a	ibove)	155
COMPLIANCE PROFILE			
Number of inspected sites/facilities with significant violations	ations		22
Percentage of inspected sites/facilities with significant	violations		14%
Inspection coverage rate (number of sites inspected/co	overage universe	**	27%
SIGNIFICANT VIOLATIONS			
Number of significant violations involving environmenta			0
Number of significant violations based on technical/preventative deficiencies			137
Number of significant violations carried over awaiting disposition from previous fiscal year			0
Total number of significant violations (sum of the three measures above)			137
DISPOSITION OF SIGNIFICANT VIOLATIONS			
Resolved			117
Ongoing			20
ENFORCEMENT ACTIONS			
Number of compliance assistance rendered			348
	Administrative	Civil/Judicial	Total
Number of show cause, remedial, corrective actions issued	2	0	2
Number of stop work orders	0	0	0
Number of injunctions obtained	0	0	0
Number of penalty and other enforcement actions	22****	0	22
Number of referrals to Attorney General for possible criminal action			0
PENALTIES			
Amount of administrative or civil penalties obtained (\$ collected in FY)			\$19,000

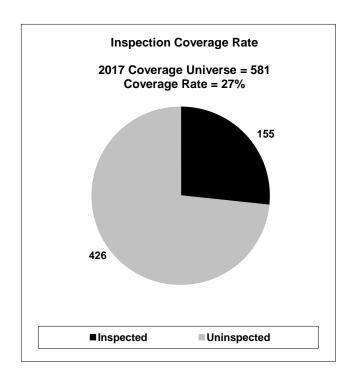
^{*} Number of licensees inspected at least once

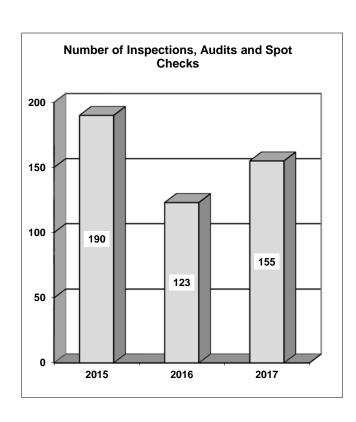
^{**} Coverage is computed as the number of licenses inspected divided by the sum of the number of permits/licenses in effect plus the number of sources from other jurisdictions since each could be cause for inspection.

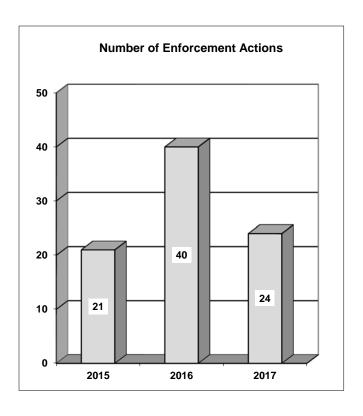
^{***}This value exceeds the sum of the two rows above due to radioactive material inspections sometimes being conducted at more than one site for a given source.

^{****}This number includes notices of violation issued for non-significant violations.

Radioactive Materials







This page intentionally left blank.

LAND AND MATERIALS ADMINISTRATION

Land and Materials Administration Executive Summary

The Land and Materials Administration's (LMA's) mission is to protect human health and preserve and restore land and water resources. LMA works to reduce the quantity and toxicity of generated wastes through recycling and source reduction, ensures the control and proper disposal of waste, manages lead paint compliance activities, assures that oil is handled in an environmentally-safe manner, and oversees the remediation of contaminated sites for viable economic development. This mission is achieved by maintaining a highly visible presence in the regulated community, providing assistance to stakeholders, and developing long-term strategies for waste management needs.

FY 2016 was the final year for a separate inspection program for the handling of mercury containing automotive switches by the Resource Management Program. Going forward, mercury switch inspections will only be performed in conjunction with scrap tire inspections. Facilities that fall under the scope of Maryland's mercury switch recovery program are still required to remove mercury switches from end-of-life vehicles in compliance with the requirements of the program. Maryland's Mercury Switch Law sunsets on December 31, 2017.

Overall in FY 2017, LMA issued 2,942 permits/registrations compared to 2,856 in FY 2016. This is an increase of 86 permits/registrations. The total permits/registrations in effect at the end of FY 2017 also increased to 9,760 from 9,409 in FY 2016. The Lead Poisoning Prevention Program saw an increase of accreditations due to the increase demand from property owners to obtain a lead free certificate.

The number of other regulated sites for LMA decreased in FY 2017 by 17,827. There were 154,599 other sites regulated in FY 2017 compared to 172,426 in FY 2016. The biggest impact resulted from a project started in FY 2016 by TSOP to correct the Universe of Rental Properties. A large number of properties were removed from the Universe due to properties being certified as lead free, forfeited/bankrupt, sold, or no longer offered for rent. The removal of these properties resulted in a decrease of 17,725 properties. In FY 2017, the Universe of Rental Properties was 135,658 compared to 153,383 in FY 2016.

The total number of sites inspected in LMA decreased to 61,213 in FY 2017 from 62,550 in FY 2016. The decrease of 1,337 sites inspected in LMA was mainly due to a decrease in Lead Poisoning Prevention Program inspections. The majority of LMA programs saw an increase site inspected in FY 2017. The Electronics Recycling Program conducted 103 more inspections resulting in 450 retailers being inspected in FY 2017 compared to 347 in FY 2016.

The number of sites audited but not inspected decreased to 2,205 in FY 2017 for LMA compared to 2,221 in FY 2016. This was a slight decrease of 16 audits. The Scrap Tire Unit changed their priorities in FY 2017 to focus on issuing registrations and cleaning of stockpiles of scrap tires which resulted in a decrease in sites being audited but not inspected and the number of audits conducted.

The number of inspections, audits and spot checks performed in LMA decreased by 3,681 in FY 2017 to 75,510 from 79,191 in FY 2016. The Non-Coal Program in Mining saw a significant decrease in FY 2017 of 740 inspections, audits, and spot checks. A new policy in the Non-Coal Mining Program on how inspections, audits and spots checks are performed and tracked,

in conjunction with a focus on the renewal of the five year permit term contributed to the decrease.

Enforcement actions decreased in FY 2017 by 5,932, mainly due to the Lead Rental Registry Section. In FY 2017, the Section only issued enforcement actions for failure to register units during one calendar year (2016) versus three calendar years (2013, 2014 and 2015) in FY 2016. The Animal Feed Operations Division saw an increase of 51 enforcement actions in FY 2017 for failure to submit or submission of an incomplete Notice of Intent.

In FY 2017, LMA collected \$1,143,746 in penalties, which was a 50 percent decrease from FY 2016. The majority of the penalty reduction is likely a result of TSOP issuing violations for failure to register units for one calendar year in FY 2017, versus three calendar years in FY 2016.

The Scrap Tire Program continues to remove scrap tires from illegal stockpiles across Maryland. In FY 2017, over 191,120 scrap tires were removed from 52 sites. Since the inception of the Scrap Tire Program in 1992, over 10.8 million scrap tires have been removed from 1,082 stockpiles. There are approximately 336,426 tires remaining to be cleaned up at 53 sites. The cleanup of the 200,000 tires discovered in FY 2016 will continue into FY 2018.

In the Lead Poisoning Prevention Program, there was a slight decrease in the percentage of children with blood lead levels equal to or greater than 10 micrograms per deciliter (µg/dL).

Land and Materials Administration Performance Measures Executive Summary

	2016 Totals	2017 Totals
PERMITTED SITES/FACILITIES Number of Permits/licenses Issued Number of Permits/Licenses in Effect at Fiscal Year End	2,856 9,409	2,942 9,760
OTHER REGULATED SITES/FACILITIES	0,100	3,. 33
Other Sites	172,426	154,599
INSPECTIONS Number of Sites Inspected Number of Sites Audited but Not Inspected Number of Inspections, Audits, Spot Checks	62,550 2,221 79,191	61,213 2,205 75,510
ENFORCEMENT ACTIONS Number of Compliance Assistance Rendered Number of Enforcement Actions Taken	8,452 13,266	8,565 7,334
PENALTIES Amount of Administrative or Civil Penalties Obtained	\$ 2,287,331 \$2,282,986*	\$1,143,747

^{*}Amount changed in FY 2016 due to pending refunds that were not taken out of the grand total

Land Restoration Program

PURPOSE

The Land Restoration Program (LRP) protects public health and the environment by identifying sites that are, or potentially are, contaminated by controlled hazardous substances (CHS). Until 1997, Maryland placed sites where hazardous substances were released, or possibly released, on the State Master List and in the Disposal Site Registry. The sites were prioritized for remedial activities. Starting in 2013, the State Master List was revised and renamed. Newly identified sites are now recorded on the Brownfield Master Inventory (BMI) List - Active Sites (Appendix H) or the Brownfield Master Inventory List - Archive Sites (Appendix I). The Brownfield Master Inventory List is available on the Department's website at:

http://www.mde.maryland.gov/programs/Land/MarylandBrownfieldVCP/Pages/BrownfieldMasterInventory.aspx

AUTHORITY

FEDERAL: Comprehensive Environmental Response, Compensation and Liability Act

(CERCLA)

STATE: Environment Article, Title 7, Subtitle 2; COMAR 26.14

PROCESS

The LRP conducts and/or oversees environmental assessment and cleanup projects in Maryland. The assessment activities include investigating and sampling sites to determine whether cleanup is necessary. If the identified contamination is determined to represent a risk to public health or the environment, remedial activities are conducted to address the sites contaminated by controlled hazardous substances. Assessments and cleanups are conducted based on available resources. The Disposal Site Registry includes all the sites for which the State performed a preliminary site assessment and determined hazardous waste is present. For these sites, State funds may be used to conduct remedial action as no viable responsible party has been identified. This list is updated annually. The Disposal Site Registry includes all the information and ranking set forth in Title 7-233(f)(2).

SUCCESSES/CHALLENGES

The LRP maintains a list of potential hazardous waste sites in the State. Before the development of the Brownfield Master Inventory (BMI) in 2013, this list was known as the "State Master List." It included properties known by the State to be contaminated or potentially contaminated and included sites on the federal Compensation and Liability Information System (CERCLIS) and on EPA's Archive list. This list included sites that met the brownfields definition. The LRP also maintained a Site-Specific Assessments list, otherwise known as the State "Non-Master List" of sites.

The current BMI list serves as the tool for tracking new and closed sites. As of June 30, 2017, there were 1,130 active sites and 1,058 archived sites on the BMI list, which includes Voluntary Cleanup Program sites; sites assessed using federal grant funding; formerly used defense facilities; assessment and cleanup activities at sites subject to the CHS Response Plan; and sites identified as being impacted by CHS but subject to other regulatory

authorities such as the federal Corrective Action Program, the federal Toxic Substances Control Act, or Maryland's Solid Waste Program.

The LRP is continuing to work with EPA on seven active, private National Priority List (NPL) sites and one site that is being managed under the EPA's Superfund Alternative Site Initiative, which allows the Responsible Party to implement a NPL-caliber remediation without NPL listing. The Program is also addressing ten Federal NPL sites, produced five federally-funded Pre-CERCLIS Screening Reports, conducted two preliminary assessments, and one site investigation during FY 2017.

Hazardous Waste

PURPOSE

The federal Resource Conservation and Recovery Act (RCRA) established a national program of hazardous waste management. The Maryland Department of the Environment has been granted authorization by the U.S. Environmental Protection Agency (EPA) to be the primary implementer of most elements of the federal hazardous waste regulatory program in Maryland. Regulations govern management of hazardous waste from the point of initial generation through its final disposition by reuse, recycling, treatment, or disposal. Maryland's regulatory program includes elements that are more stringent and broader in scope than the federal program. Important elements of this regulatory program include the following:

- identification and tracking of hazardous waste handlers (generators, transporters, and operators of permitted facilities) through issuance of identification numbers and maintenance of a related database;
- detailed standards for hazardous waste management;
- tracking shipments of hazardous waste from generation to disposal through the hazardous waste manifest system;
- certification of transporters of hazardous waste;
- tracking waste generation and management through a biennial reporting requirement; a permitting program requiring permits for persons who treat hazardous waste, store hazardous waste for periods of time longer than 90 days, operate a hazardous waste disposal unit, or maintain a closed hazardous waste disposal unit; and
- compliance evaluation to assess compliance with applicable requirements, and institute enforcement actions and corrective measures as necessary.

AUTHORITY

FEDERAL: Resource Conservation and Recovery Act (RCRA) - Subtitle C

STATE: Environment Article, Title 7, Subtitle 2; COMAR 26.13

PROCESS

The LMA's Resource Management Program (RMP) is responsible for reviewing Controlled Hazardous Substance (CHS) Facility permit applications to treat, store or dispose hazardous waste. Through the permitting process, the RMP evaluates the permit applicant's ability to manage hazardous waste safely and in conformance with applicable regulatory requirements. The permit specifies all requirements that the permit holder is subject to in conducting the permitted activities. Tentative determinations by the RMP to issue or deny an application for a permit include opportunities for public review and comment. The permit holder is evaluated for compliance with the terms of the permit in compliance inspections of the permit holder's facility

The Technical Services and Operations Program (TSOP) is responsible for issuance of RCRA Subtitle C Site Identification Numbers (EPA ID Number), collecting and reporting the Biennial Report (BR) data, collecting and tracking manifests, and certification of transporters of CHS. TSOP issues new EPA ID Numbers, updates information for existing EPA ID numbers, and submits this information to EPA's RCRAInfo database. TSOP collects the BRs, which summarize waste generated during each odd-numbered calendar year. BRs are analyzed and information reported by large-quantity generators (LQGs) is submitted to EPA.

Manifests are completed when generated wastes are shipped off-site and copies are submitted to TSOP for monitoring and tracking. Any transporter who picks up or drops off CHS must be certified as a hauler and have all vehicles/trailers certified. Failure to comply with Maryland and federal laws and regulations can result in corrective actions.

The Solid Waste Program (SWP) is responsible for compliance at hazardous waste facilities, which include permitted Treatment, Storage and Disposal (TSD) facilities and federally defined large and small quantity generators (LQGs and SQGs). All permitted TSD facilities and those that receive off-site waste are inspected at least once a year. LQGs, defined by federal regulations as generating 2,200 pounds or more of hazardous waste in any calendar month are inspected at least once every five years. New LQGs and those who have not been inspected in the last three years are first priorities. Maryland has approximately 455 LQGs and 13,000 SQGs. Resource constraints limit inspections of SQGs to complaint-response situations.

SUCCESSES/CHALLENGES

While there was a decrease of inspections, the Solid Waste Program's Compliance Division focused on performing actual physical inspections to meet EPA's grant commitments rather than audits conducted through an in-office file review.

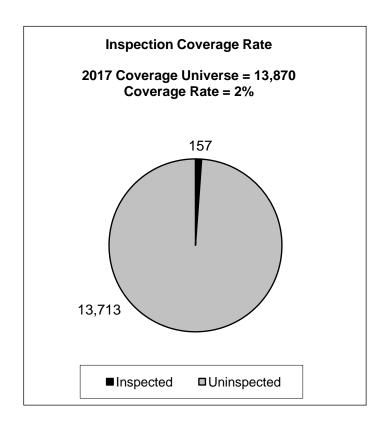
The FY 2016 inspection coverage rate of 2% remained the same in FY 2017. Enforcement actions increased from 28 in FY 2016 to 35 in FY 2017. In addition to civil actions, the SWP's Compliance Division referred one case to the Environmental Crimes Unit.

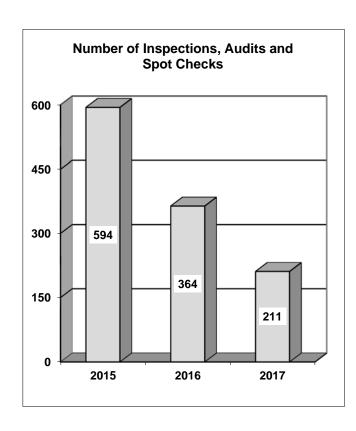
A major cleanup of EPA identification numbers including deactivating closed facilities continues to be conducted by TSOP and will continue into the next fiscal year in preparation for EPA's National eManifest Rule anticipated going live in June 2018. The universe remains relatively consistent due to the continuing issuance of new generator identification numbers. A majority of retail stores and pharmacies continue to claim LQG status regardless of their actual quantity of CHS generated. It is anticipated that the universe could increase in the next fiscal year as facilities apply for a generator identification number in preparation of the eManifest Rule.

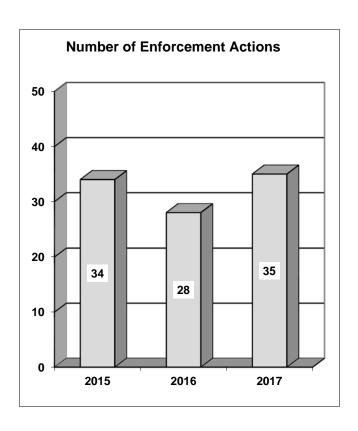
Hazardous Waste

Performance Measure			TOTAL
PERMITTED SITES/FACILITIES			
Number of permits/registrations issued			
Number of permits/registrations in effect at fiscal year	end		21
OTHER REGULATED SITES/FACILITIES			
Hazardous waste generators			13,870
New EPA ID numbers Issued			149
INSPECTIONS			
Number of sites inspected ("inspected" defined as at the	e site)		157
Number of sites receiving off-site audits and record rev	riews, but not ins	pected	0
Number of sites evaluated for compliance (sum of the	wo measures ab	ove)	157
Number of inspections, spot checks (captures number			211
Number of off-site audits (captures number of reviews	of file/submittals	for compliance)	0
Total number of inspections, audits and spot checks			211
COMPLIANCE PROFILE			
Number of inspected sites/facilities with significant violations	ations		22
Percentage of inspected sites/facilities with significant	violations		14%
Inspection coverage rate (number of sites inspected/co	verage universe)	2%
SIGNIFICANT VIOLATIONS			
Number of significant violations involving environmental or health impact			29
Number of significant violations based on technical/preventative deficiencies			52
Number of significant violations carried over awaiting disposition from previous fiscal			69
year			
Total number of significant violations (sum of the three measures above)			150
DISPOSITION OF SIGNIFICANT VIOLATIONS			
Resolved			96
Ongoing			54
ENFORCEMENT ACTIONS			
Number of compliance assistance rendered			1
	Administrative	Civil/Judicial	Total
Number of show cause, remedial, corrective actions			
issued	0	0	0
Number of stop work orders	0	0	0
Number of injunctions obtained	0	0	0
Number of penalty and other enforcement actions 35 0			
Number of referrals to Attorney General for possible criminal action			
PENALTIES			
Amount of administrative or civil penalties obtained (\$ o	collected in FY)		\$48,067

Hazardous Waste







Lead Poisoning Prevention

PURPOSE

The Lead Poisoning Prevention Program (LPPP) oversees activities designed to reduce the incidence of childhood lead poisoning. These activities involve accreditation and oversight of lead abatement service contractors, maintenance of a registry of blood lead levels, investigation of childhood lead poisoning cases, and enforcement of the statute and regulations. The Technical Services and Operations Program (TSOP) works closely with LPPP and is responsible for the maintenance of the registry of rental properties.

AUTHORITY

FEDERAL: Toxic Substances Control Act

Centers for Disease Control

STATE: Environment Article, Title 6, Subtitles 3, 8 & 10; COMAR 26.16.01-.04 and

Environment Article, Title 7, Subtitle 2; COMAR 26.02.07

PROCESS

Maryland law requires that all blood lead level (BLL) test results be reported to the Department, which in turn reports all results for children at risk to the local health departments for case management. Through these BLL referrals and by other means, if LPPP discovers that an affected property (pre-1978 rental dwelling properties) does not meet the required standards of care (risk reduction, registration of the rental property, and distribution to tenants of two documents explaining tenant rights and the hazards of lead paint), appropriate corrective actions against a violating party may be taken. In order to meet the required standards of care, accredited third-party inspectors and/or contractors may be hired by property owners to meet these compliance standards. LPPP may perform oversight of these inspectors and/or contractors to ensure compliance with regulatory standards as outlined in the statute and regulations so that further exposure to lead hazards is kept to a minimum.

TSOP regulates all affected properties (pre-1978 rental dwelling properties). TSOP collects information from owners of affected properties and issues tracking numbers for the purpose of registration, inspections, certification and annual renewals of affected properties.

SUCCESSES/CHALLENGES

Lead data is collected on a calendar-year basis. During CY 2016 a total of 118,619 (21.9%) children were tested from a universe of 541,994 children 0-72 months of age. There was an increase in the percentage testing compared to 20.6% in 2015. The population of children 0-72 months of age increased from CY15 to CY16 by 6,900 children.

Of those 118,619 children tested in CY16, a total of 355 (0.3%) were identified with a venous or capillary blood lead level > 10 micrograms per deciliter (μ g/dL). This was a decrease of 22 children compared to 377 during CY15. Children identified with a first-time venous or capillary blood lead level > 10 μ g/dL during CY16 totaled 270 (0.2%). This was also a decrease of 10 children with a new incidence case compared to in CY15. It should be noted that the incidence and prevalence percentages remained the same in CY16 and there was a decrease in numbers of blood lead levels > 10 micrograms per deciliter (μ g/dL) even though there was an increase in the population tested.

In 2016 a revised Targeting Plan (Plan) for children recommended a revised strategy for testing Maryland children for lead exposure. It was the first comprehensive reassessment of lead testing strategies in the State since 2004 and incorporates new recommendations from the U.S. Centers for Disease Control and Prevention (CDC) regarding blood lead levels that will require follow up action from clinicians, government agencies, and other stakeholders. As a result of the Plan, all health care providers are now required to test all 1 and 2 year olds in Maryland.

The number of compliance inspections performed by the Department's inspectors decreased from 3,719 in FY 2016 to 3,265 in FY 2017. During FY 2017, the staff in Lead Accreditation and Oversight (LAO) Division spent a significant time on the ongoing investigation of the validity of lead free certificates issued by an accredited contractor and company. The Program continues to build compliance partnerships with other government agencies throughout Maryland. This coordination has allowed the Program to do more targeted enforcement.

The inspection coverage of the regulated community increased from 38% in FY 2016 to 42% in FY 2017. The increase in the coverage rate resulted from a significant decrease in the number of affected properties since more property owners have elected to meet the lead-free standards for their properties. Accredited inspectors are hired by property owners primarily to perform lead inspections required by law on pre-1978 residential rental properties. Inspections are mandated before tenants move into pre-1978 residential rental units. The results of these inspections are submitted to the Department.

On January 1, 2015 there was a change in the lead law that defined "affected property" to include properties built between 1950 and 1977 increasing the universe of regulated properties significantly

The Rental Registry Section in TSOP continues to work on an audit project started in FY 2016 to more clearly identify the Universe of Rental Properties. During the project, the Universe of Properties has declined due to removal of properties from the database that are no longer for rent, forfeited/bankrupt, sold or certified lead free. Those owners who have not registered their rental properties are being contacted and, if warranted issued a Notice of Violation (NOV). In FY 2017, the Rental Registry Section issued over 6,000 NOVs for failure to register properties for calendar year 2016.

Lead Poisoning Prevention

Performance Measure	<u>.g </u>		TOTAL
PERMITTED SITES/FACILITIES			
Number of permits/registrations issued (accreditations)			
Number of permits/registrations (accreditations) in effect at fiscal year end			1,546 3,021
OTHER REGULATED SITES/FACILITIES			-,-
Number of registrations processed			8,759
Number of units registered as of end of FY			135,658
INSPECTIONS			·
Number of sites inspected ("inspected" defined as at the	site)		
By accredited lead paint service providers			54,182
By MDE			3,265
Number of sites audited but not inspected (places where	MDE reviewed s	ubmittals but	,
did not go to the site)			13
Number of sites evaluated for compliance (sum of the thr	ee measures abo	ove)	57,460
Number of inspections, spot checks (captures number of			-
By accredited lead paint service providers	•	,	54,182
By MDE			3,499
Number of audits (captures number of reviews of file/sub	mittals for compli	ance)	13
Number of inspections, audits, spot checks (sum of the tl		,	57,694
COMPLIANCE PROFILE			,
Number of inspected sites/facilities with significant violations			
Percentage of inspected sites/facilities with significant violations **			
Inspection coverage rate (number of sites inspected/coverage universe) ***			42%
SIGNIFICANT VIOLATIONS			
Number of significant violations involving environmental or health impact			
Number of significant violations based on technical/preventative deficiencies			3,
Number of significant violations carried over awaiting disposition from previous fiscal year			488
Total number of significant violations (sum of the three measures above)			1,899
DISPOSITION OF SIGNIFICANT VIOLATIONS			
Resolved			1,071
Ongoing			828
ENFORCEMENT ACTIONS****			
Number of compliance assistance rendered			33
	Administrative	Civil/Judicial	Total
Number of show cause, remedial, corrective actions			400
issued	186	0	186
Number of stop work orders	0	0	0
Number of injunctions obtained	1	0	1
Number of penalty and other enforcement actions	6,770	0	6,770
Number of referrals to Attorney General for possible criminal action			10
Number of SEPs entered into / units affected			1/1
PENALTIES	Handadia (SA)		# 000 044
Amount of administrative or civil penalties obtained (\$ co	ilected in FY)		\$932,011

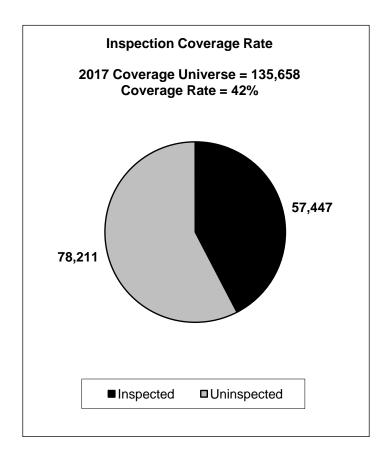
^{*} This total number also includes government fee exempt units.

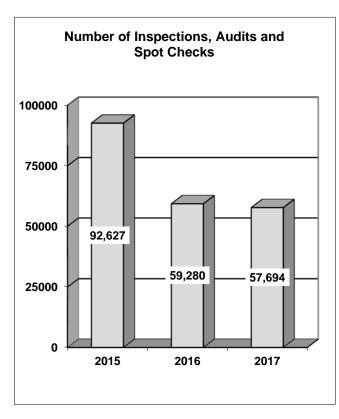
** Significant violation percentage is based on MDE inspections only.

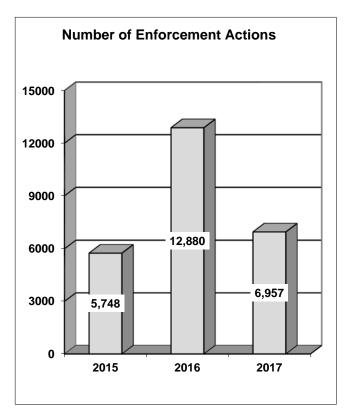
***Inspection coverage rate includes MDE and third-party inspections.

****There was a change in tracking method starting in FY 2013

Lead Poisoning Prevention







Oil Control Program - Aboveground Facilities

PURPOSE

The Oil Control Program (OCP) performs a broad range of activities related to the safe handling, storage, and remediation of petroleum products. The OCP issues permits and performs oversight of aboveground storage facilities, transportation facilities, and oil-contaminated soil treatment facilities. Permits are also issued by the OCP for the discharge of treated oil-contaminated water. In addition, the OCP issues licenses and collects fees for the import of petroleum products into Maryland.

AUTHORITY

STATE: Environment Article, Title 4, Subtitle 4; COMAR 26.10

PROCESS

The OCP is responsible for reviewing permit applications, inspecting sites prior to writing permits, and issuing Oil Operations Permits for facilities handling oil in Maryland. Site visits may also lead to the discovery of compliance violations. During inspections, facility conditions are documented and the permittee is advised of the status of compliance. If corrective action is warranted, the facility is directed in accordance with Department guidelines and procedures. The OCP also responds to aboveground oil spills throughout the State. In addition, the OCP licenses entities that transfer oil into Maryland and collects a fee on the transfer.

SUCCESSES/CHALLENGES

The management of aboveground storage tanks containing petroleum continues to be in good standing as a result of a combination of compliance assistance, permit application review, and enforcement. Site visits and permit application reviews have revealed opportunities for compliance assistance at facilities to avoid releases into the environment or other possible emergencies. This shows in the inspection of 244 facilities in FY 2017, an increase from 229 in FY 2016. In addition, the 245 oil transfer licenses issued was an increase in FY 2017 from 204 in FY 2016.

This page intentionally left blank.

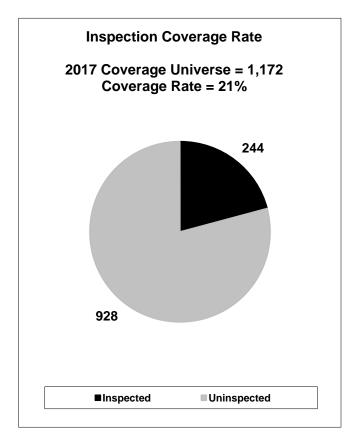
OCP - Aboveground Facilities

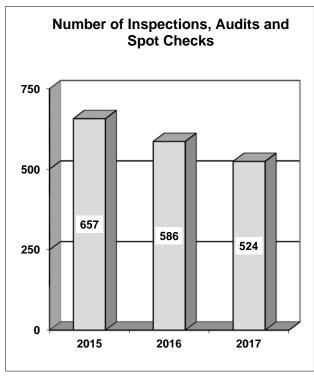
Performance Measure	TOTAL				
PERMITTED SITES/FACILITIES			<u> </u>		
Number of permits/licenses issued	245				
Number of permits/licenses in effect at fiscal year end*			1,172		
OTHER REGULATED SITES/FACILITIES					
Oil transfer licenses			272		
INSPECTIONS					
Number of sites inspected ("inspected" defined as at the			244		
Number of sites receiving off-site audits and record rev			5		
Number of sites evaluated for compliance (sum of the t			249		
Number of inspections, spot checks (captures number			438		
Number of audits (captures number of reviews of file/si			86		
Number of inspections, audits, spot checks (sum of the	two measures a	ıbove)	524		
COMPLIANCE PROFILE					
Number of inspected sites/facilities with significant viola			3		
Percentage of inspected sites/facilities with significant			1%		
Inspection coverage rate (number of sites inspected/co	verage universe)**	21%		
SIGNIFICANT VIOLATIONS					
Number of significant violations involving environmenta			3		
Number of significant violations based on technical/preventative deficiencies					
Number of significant violations carried over awaiting disposition from previous fiscal					
year					
Total number of significant violations (sum of the three	5				
	DISPOSITION OF SIGNIFICANT VIOLATIONS				
Resolved			4		
Ongoing			1		
ENFORCEMENT ACTIONS					
Number of compliance assistance rendered			521		
	Administrative	Civil/Judicial	Total		
Number of show cause, remedial, corrective actions					
issued	0	0	0		
Number of stop work orders	0	0	0		
Number of injunctions obtained	0 7	0	0		
Number of penalty and other enforcement actions	7				
Number of referrals to Attorney General for possible cr	0				
PENALTIES					
Amount of administrative or civil penalties obtained (\$ collected in FY)			\$3,500		

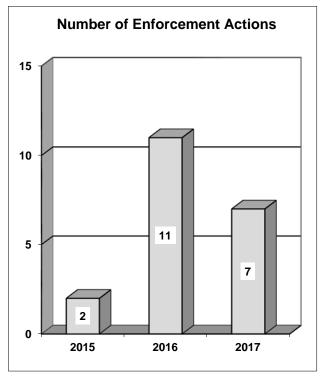
^{*} Permits/licenses. This includes aboveground storage tanks and oil-contaminated soil operations. The Oil (Contaminated Soil) Operations Permit is issued to facilities that store and/or treat soil contaminated with petroleum product from underground storage tank leaks or surface spills. Due to the small number of facilities involved, these numbers were incorporated into the Oil Aboveground Facilities numbers beginning in FY 1999.

^{**} Coverage rate above is computed as the total number of permitted sites inspected and dividing that by the sum of the total number of permits/licenses in effect.

OCP - Aboveground Facilities







Oil Control Program - Pollution Remediation Activities

PURPOSE

The Oil Control Program (OCP) oversees remediation activities at sites where petroleum products have been discharged and are impacting soil or groundwater. The oversight ensures that responsible parties remediate sites in a timely manner, protecting the public's health and the environment. The majority of sites are gasoline service stations, both operating and closed. Sites also include commercial and residential heating oil systems, and businesses that have their own petroleum distribution systems for use in vehicle fleets.

AUTHORITY

FEDERAL: Resource Conservation and Recovery Act - Subtitle I STATE: Environment Article, Title 4, Subtitle 4; COMAR 26.10

PROCESS

When a release of petroleum product is reported to the OCP, appropriate staff is assigned to the investigation. Groundwater and soil cleanups can be technical in nature and require detailed oversight. The OCP will prioritize the response to the release based on multiple factors including the oil type, amount released, and the potential impact to the health of the public and the environment. Most remedial sites will require frequent inspections and meetings. During an inspection, the responsible party will be advised of the direction of the cleanup and status of compliance. Each site is in violation by virtue of the fact that a release has occurred and corrective action will be performed in accordance with the Department's guidelines and procedures. Enforcement actions may be taken if the responsible party is not complying with cleanup orders.

SUCCESSES/CHALLENGES

Three major factors maintain the success of the OCP in managing cleanups: 1) the presence of a strong technically-proficient field staff, 2) an emphasis on removing the worst contamination from the ground by over excavating during the removal of the UST, and 3) a strong presence by the Underground Storage Tanks (UST) Compliance Division. The number of active remediation sites increased in FY 2017 to 953 from 842 in FY 2016.

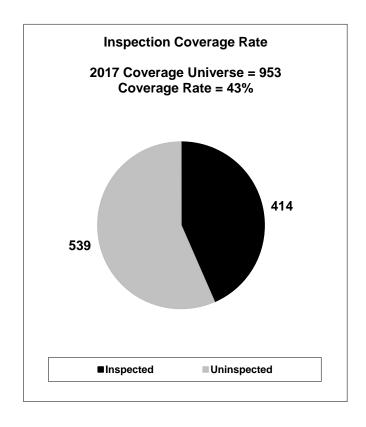
This page intentionally left blank.

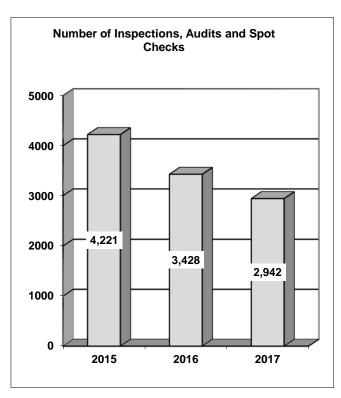
Oil Pollution Remediation Activities

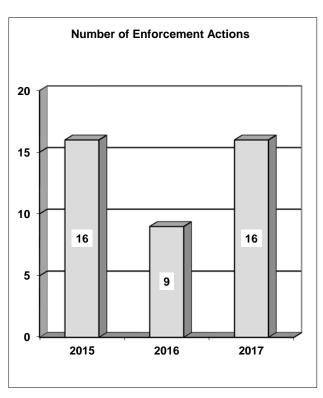
Performance Measure				
PERMITTED SITES/FACILITIES				
Number of permits/licenses issued			0	
Number of permits/licenses in effect at fiscal year end			0	
OTHER REGULATED SITES/FACILITIES				
Groundwater remediation sites active at fiscal year end	d*		953	
INSPECTIONS				
Number of sites inspected ("inspected" defined as at the			414	
Number of sites audited but not inspected (places whe	ere MDE reviewed	d submittals but		
did not go to the site)			416	
Number of sites evaluated for compliance (sum of the	two measures ab	ove)	830	
Number of inspections, spot checks (captures number	of compliance ac	ctivities at sites)	996	
Number of audits (captures number of reviews of file/s			1,946	
Number of inspections, audits, spot checks (sum of the	e two measures a	above)	2,942	
COMPLIANCE PROFILE				
Number of inspected sites/facilities with significant viol			5 1%	
Percentage of inspected sites/facilities with significant violations				
Inspection coverage rate (number of sites inspected/coverage universe)				
SIGNIFICANT VIOLATIONS			5	
Number of significant violations involving environmental or health impact				
Number of significant violations based on technical/preventative deficiencies				
Number of significant violations carried over awaiting of	disposition from p	revious fiscal	11	
year				
Total number of significant violations (sum of the three measures above)				
DISPOSITION OF SIGNIFICANT VIOLATIONS				
Resolved			10	
Ongoing			6	
ENFORCEMENT ACTIONS			T	
Number of compliance assistance rendered	T		2,937	
	Administrative	Civil/Judicial	Total	
Number of show cause, remedial, corrective actions				
issued	1	0	1	
Number of stop work orders	0	0	0	
Number of injunctions obtained	0	0	0	
Number of penalty and other enforcement actions	15	0	15 0	
Number of referrals to Attorney General for possible criminal action				
PENALTIES (Colored Colored Col			Ф 7 .050	
Amount of administrative or civil penalties obtained (\$ collected in FY) \$7,250				

^{*} This number is only sites that are active at the end of the fiscal year. Additional sites that open and close within the year, and sites that are evaluated but do not lead to an open remediation case, are not counted in this number, but they are counted as compliance evaluations.

Oil Pollution Remediation Activities







Oil Control Program – Underground Storage Tank Systems

PURPOSE

The Oil Control Program (OCP) inspects underground storage tanks (UST) with the goal of reducing the incidence and severity of releases associated with the storage of regulated substances in USTs. This is accomplished by ensuring compliance with operational requirements including: release detection; corrosion protection; overfill prevention; financial responsibility requirements; and construction standards. Sites can include service stations, oil terminals, hospitals, schools, military facilities, and marinas.

AUTHORITY

FEDERAL: Resource Conservation and Recovery Act - Subtitle I STATE: Environment Article, Title 4, Subtitle 4; COMAR 26.10

PROCESS

The Department requires all regulated UST systems to be registered with the Oil Control Program. In addition, all UST system technicians, removers, and inspectors must pass a test given by the OCP and maintain a valid certification. Every three years, at a minimum, each federally regulated UST system is inspected as required by the U.S. Environmental Protection Agency (EPA). A tank owner is required to hire a certified third party inspector to complete the inspection. When violations are found, an OCP inspector will conduct a follow up inspection and issue corrective action if warranted.

SUCCESSES/CHALLENGES

The EPA requires that UST facilities be inspected once every three years. The OCP Compliance Division met this requirement in FY 2017 by overseeing the inspection of 1,076 of the 2,805 registered UST facilities in FY 2017. The facilities inspected continue to show a good compliance rate due to the diligence and compliance assistance that the OCP Compliance Division has been able to provide over the last several years. A strong field presence of technically-proficient staff is necessary for achieving and maintaining compliance at facilities and thereby protecting Maryland's water resources from one of the most prevalent environmental risks across the State.

This page intentionally left blank.

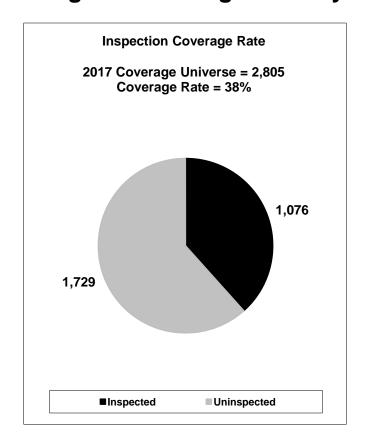
Oil Underground Storage Tank Systems

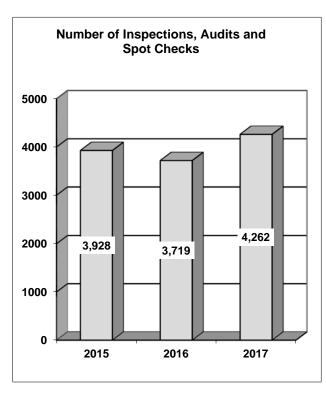
Performance Measure	TOTAL			
PERMITTED SITES/FACILITIES	PERMITTED SITES/FACILITIES			
Number of permits/licenses issued	220			
Number of permits/licenses in effect at fiscal year end	*		412	
OTHER REGULATED SITES/FACILITIES				
Registered UST facilities			2,805	
INSPECTIONS				
Number of sites inspected ("inspected" defined as at the	ne site)		1,076	
Number of sites receiving off-site audits and record rev	riews, but not ins	pected.	50	
Number of sites evaluated for compliance (sum of the	two measures ab	ove)	1,126	
Number of inspections, spot checks (captures number	of compliance ac	ctivities at sites)	3,052	
Number of audits (captures number of reviews of file/s	ubmittals for com	pliance)	1,210	
Number of inspections, audits, spot checks (sum of the	two measures a	ibove)	4,262	
COMPLIANCE PROFILE				
Number of inspected sites/facilities with significant violations			23	
Percentage of inspected sites/facilities with significant	violations		2%	
Inspection coverage rate (number of sites inspected/co	38%			
SIGNIFICANT VIOLATIONS				
Number of significant violations involving environmenta	23			
Number of significant violations based on technical/pre	0			
Number of significant violations carried over awaiting d				
year	40			
Total number of significant violations (sum of the three	63			
DISPOSITION OF SIGNIFICANT VIOLATIONS				
Resolved			29	
Ongoing			34	
ENFORCEMENT ACTIONS			4,908	
Number of compliance assistance rendered	Number of compliance assistance rendered			
	Administrative	Civil/Judicial	Total	
Number of show cause, remedial, corrective actions				
issued	1	0	1	
Number of stop work orders	10	0	10	
Number of injunctions obtained	0	0	0	
Number of penalty and other enforcement actions 52 0		52		
Number of referrals to Attorney General for possible cr	0			
PENALTIES		1		
Amount of administrative or civil penalties obtained (\$ collected in FY)			\$59,448	

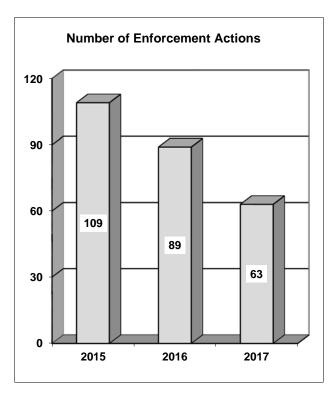
^{*} Certified UST technicians and removers are part of the regulated community and, therefore, the inspection universe, and were included in this report starting in FY 2000.

^{**} Coverage rate is computed as the total number of sites inspected divided by the total number of registered UST sites. Technician and Remover Certifications are part of the Program's universe. However, this number is not included in coverage rate in order not to bias the evaluation of the Program's goal to visit each underground storage tank system on a routine basis.

Oil Underground Storage Tank Systems







Refuse Disposal

PURPOSE

Improper handling of society's byproducts in the form of domestic, commercial and industrial wastes can pose direct threats to the public health and the quality of Maryland's water resources. The Solid Waste Program (SWP) is responsible for the review of the technical information needed to support applications for new solid waste disposal facilities and coal combustion by-product (CCB) landfills. Inspections and enforcement of regulations are conducted routinely at permitted and unpermitted disposal facilities, CCB landfills, CCB storage sites, and for CCB transportation vehicles. Regulated solid waste acceptance facilities include municipal landfills, rubble landfills, land-clearing debris landfills, non-hazardous industrial waste landfills, municipal incinerators, solid waste processing facilities, and transfer stations. Corrective action will be performed in accordance with the Department's guidelines and procedures if violations are found.

AUTHORITY

FEDERAL: Resource Conservation and Recovery Act - Subtitle D; 40 CFR 257 and 258

STATE: Environment Article, Title 9, Subtitle 2; COMAR 26.04.07, 26.04.10

PROCESS

Permits are required for the construction and operation of solid waste acceptance facilities. The permit review activities cover a broad range of environmental and engineering elements to ensure state-of-the-art techniques protect the public health and environment. SWP geologists and engineers review groundwater monitoring and soil gas data required by the permit to detect aqueous and gaseous pollutants, which may be migrating through the ground from landfills and dumpsites. When releases are detected, plans for landfill caps, groundwater and gas extraction, and treatment systems are required, and subject to SWP's review and approval prior to implementation. Routine unannounced inspections are preformed to ensure compliance. Inspectors also conduct complaint inspections regarding unpermitted facilities and open dumps. Inspections and investigations are conducted to find, stop, and clean up illegal dumps and reduce the problems they cause, including odors, soil erosion, discharge of pollutants to surface water, and groundwater pollution. If violations are found, corrective actions are conducted in accordance with the Department's guidelines and procedures.

SUCCESSES/CHALLENGES

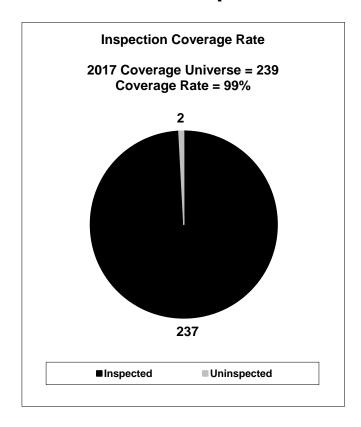
The inspection coverage rate increased to 99% in FY 2017 from 97% in FY 2016. The number of sites inspected increased slightly from 225 in FY 2016 to 237 in FY 2017. The total number of inspections, audits, and spot checks declined from 1,370 in FY 2016 to 1,325 in FY 2017. Refuse Disposal enforcement actions remained relatively consistent in FY 2017 with 66 enforcement actions compared to 63 in FY 2016.

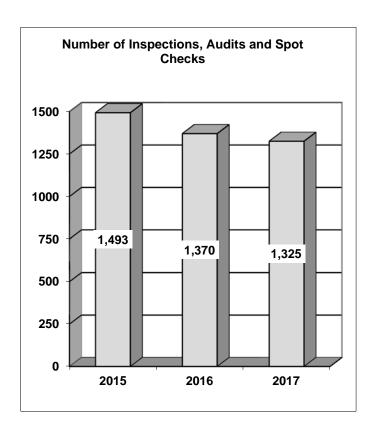
This page intentionally left blank.

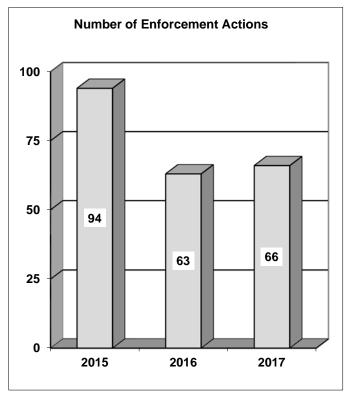
Refuse Disposal

Performance Measure			TOTAL
PERMITTED SITES/FACILITIES			
Number of permits/licenses issued			
Number of permits/licenses in effect at fiscal year end*			103
OTHER REGULATED SITES/FACILITIES			
Unpermitted sites			136
INSPECTIONS			
Number of sites inspected ("inspected" defined as at the			237
Number of sites receiving off-site audits and record rev			45
Number of sites evaluated for compliance (sum of the			282
Number of inspections, spot checks (captures number			1,073
Number of audits (captures number of reviews of file/s			252
Number of inspections, audits, spot checks (sum of the	e two measures a	above)	1,325
COMPLIANCE PROFILE			
Number of inspected sites/facilities with significant violation			44
Percentage of inspected sites/facilities with significant			19%
Inspection coverage rate (number of sites inspected/co	overage universe)	99%
SIGNIFICANT VIOLATIONS			122
Number of significant violations involving environmental or health impact			
Number of significant violations based on technical/preventative deficiencies			3
Number of significant violations carried over awaiting disposition from previous fiscal			
year			162
Total number of significant violations (sum of the three measures above)			287
DISPOSITION OF SIGNIFICANT VIOLATIONS			
Resolved			115
Ongoing			172
ENFORCEMENT ACTIONS			
Number of compliance assistance rendered	A -la-1-1-1-1-1-1-1	0:::1/1:::1:::1	<u> 1</u>
Niverbandaharan dan samatan dan samatan samata	Administrative	Civil/Judicial	Total
Number of show cause, remedial, corrective actions		0	0
issued	0	0	0
Number of stop work orders	_	_	0
Number of injunctions obtained	0	0	
Number of penalty and other enforcement actions 64 0			64 0
The state of the s			
PENALTIES Amount of administrative or civil popultion obtained (© collected in EV)			#22.002
Amount of administrative or civil penalties obtained (\$ collected in FY)			\$33,983

Refuse Disposal







Scrap Tires

PURPOSE

Licenses and approvals are required for the hauling, collection, storage, processing, recycling, and burning (tire-derived fuel) of scrap tires. These licenses and approvals ensure that scrap tires are managed in a manner protective of public health and the environment. In coordination with the Maryland Environmental Service (MES), the Scrap Tire Unit may arrange for cleanup of illegal scrap tire dumps. Enforcement actions may be taken to ensure compliance with the scrap tire laws, regulations, and license and approval conditions.

AUTHORITY

STATE: Environment Article, Title 9, Subtitle 2;

Environment Article, Title 10, Nuisance Abatement;

COMAR 26.04.

PROCESS

Any person who collects, stores, or hauls as part of a commercial business, recycles, or processes scrap tires is required to obtain the applicable license or approval. To obtain a license or approval, a person must submit a completed application and the required information. The Scrap Tire Unit may conduct a public information meeting on certain types of license or approval applications.

The Scrap Tire Unit requires property owners to cleanup illegally stockpiled scrap tires. Depending on available revenue, a State special fund can be used when a landowner fails to cleanup a scrap tire dump. Cost recovery from the landowner or other identifiable responsible party for all costs associated with the cleanup is required, unless the owner qualifies for an inheritance exemption. Corrective orders and penalties may be issued for violations in accordance with the Department's guidelines and procedures.

SUCCESSES/CHALLENGES

The Scrap Tire Unit continues the cleanup of scrap tires from illegal stockpiles. New stockpiles continue to be discovered every year and during FY 2017 a total of 39 new sites containing approximately 26,684 scrap tires were discovered. A total of 52 stockpiles were cleaned up in FY 2017 resulting in the removal of 191,120 scrap tires. Since the inception of the Scrap Tire Unit in 1992, over 10.8 million scrap tires have been cleaned up from 1,082 stockpiles. At the end of FY 2017, there were 53 stockpiles containing approximately 336,426 scrap tires remaining to be cleaned up, including 200,000 tires located at one site that was discovered in FY 2016.

Since the Harford Waste-to-Energy facility permanently closed in 2016, the Scrap Tire Unit continues to face challenges in finding processors for scrap tires, especially dirty scrap tires. There are currently four scrap tire processors in Maryland that are accepting scrap tires from the public. Of the four processors, only three will accept dirty scrap tires. The tipping fees for dirty scrap tires are significantly higher than those for clean scrap tires. There are processors in neighboring states, but most will not accept dirty scrap tires. The Scrap Tire Unit has asked the MES to evaluate the current status of the Maryland Scrap Tire Recycling System (System) and to make recommendations for expanding the System.

One promising development in the scrap tire market is the emergence of pyrolysis as a potential viable option for processing scrap tires. Pyrolysis is the process of breaking chemical bonds in the rubber using heat and pressure to produce other products, such as pyrolytic oils and carbon black. There are plans for establishing pyrolysis facilities in Maryland, Pennsylvania, and Virginia within the next several years. The Department has tasked MES with researching the technology of pyrolysis and laws and regulations developed by other states.

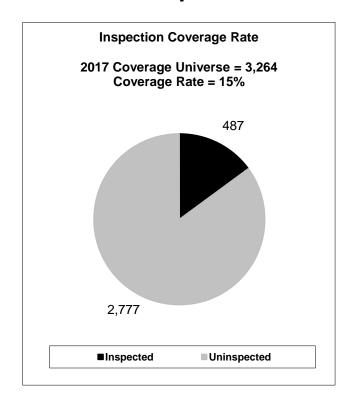
Scrap tire inspections are performed by inspectors in the Solid Waste Program (SWP). Larger scrap tire facilities are inspected more frequently than smaller ones through routine unannounced inspections. Inspectors also investigate citizen complaints about illegal dumping or handling of scrap tires. The SWP's Compliance Division conducted 755 scrap tire site inspections and spot checks at 487 sites in FY 2017. Enforcement actions increased from 78 in FY 2016 to 81 in FY 2017. Additionally, three referrals were submitted to the Environmental Crimes Unit in FY 2017.

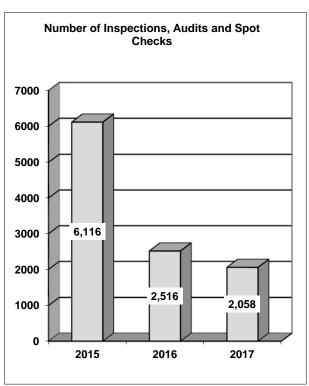
Scrap Tires

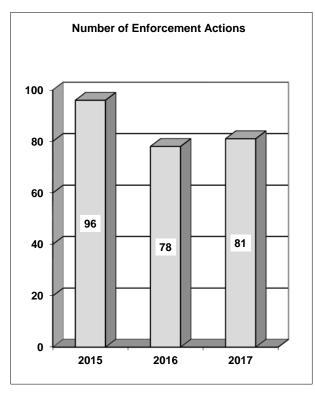
Performance Measure			TOTAL
PERMITTED SITES/FACILITIES			
Number of permits/registrations issued			374
Number of permits/registrations in effect at fiscal year	end		3,211
OTHER REGULATED SITES/FACILITIES			
Stockpiles with removal activities during the fiscal year			53
INSPECTIONS			
Number of sites inspected ("inspected" defined as at the			487
Number of sites audited but not inspected (places whe	re MDE reviewed	d submittals but	
did not go to the site)			922
Number of sites evaluated for compliance (sum of the	two measures ab	ove)	1,409
Number of inspections, spot checks (captures number	of compliance ac	ctivities at sites)	755
Number of audits (captures number of reviews of file/s	ubmittals for com	pliance)	1,303
Number of inspections, audits, spot checks (sum of the	two measures a	ibove)	2,058
COMPLIANCE PROFILE			
Number of inspected sites/facilities with significant violations			65
Percentage of inspected sites/facilities with significant			13%
Inspection coverage rate (number of sites inspected/co	verage universe) *	15%
SIGNIFICANT VIOLATIONS			
Number of significant violations involving environmental or health impact			26
Number of significant violations based on technical/preventative deficiencies			48
Number of significant violations carried over awaiting disposition from previous fiscal			
year			94
Total number of significant violations (sum of the three measures above)			168
DISPOSITION OF SIGNIFICANT VIOLATIONS			
Resolved			75
Ongoing			93
ENFORCEMENT ACTIONS			
Number of compliance assistance rendered	_		0
	Administrative	Civil/Judicial	Total
Number of show cause, remedial, corrective actions			
issued	2	0	2
Number of stop work orders	0	0	0
Number of injunctions obtained	0	0	0
Number of penalty and other enforcement actions 79 0		79	
Number of referrals to Attorney General for possible criminal action			3
PENALTIES			
Amount of administrative or civil penalties obtained (\$ collected in FY)			\$7,250

^{*} Coverage rate above is computed as the total number of sites inspected divided by the total number of permits/licenses in effect plus the number of stockpiles with removal activities.

Scrap Tires







Sewage Sludge Utilization

PURPOSE

Sewage Sludge (also known as biosolids) is one of the final products of the treatment of sewage at a wastewater treatment plant. A Sewage Sludge Utilization (SSU) Permit issued by the Resource Management Program (RMP) is required for any activities involving sewage sludge treatment, composting, transportation, storage, distribution, land application, energy generation or incineration, marketing, innovative or research project, disposal, or alternative utilization at a municipal landfill in Maryland. The purpose of the permits is to ensure that sewage sludge is managed in a manner that is protective of public health and the environment. Sewage sludge is not sewage.

AUTHORITY

STATE: Environment Article, Title 9, Subtitle 2; COMAR 26.04

PROCESS

A person must submit a completed application and the required information for a SSU permit. A person applying for a SSU Permit to apply treated sewage sludge on agriculture land must submit a nutrient management plan (NMP) in accordance with Maryland Department of Agriculture (MDA) requirements. Copies of SSU Permit Applications are provided to local governments for their review, comments, and depending on the type of activity, an opportunity for a public meeting.

Sewage sludge composting facilities, pelletizers, and storage facilities are inspected by the Solid Waste Program several times per year. Landfill disposal operations are inspected during the course of routine landfill inspections. Land application sites are inspected when the workload allows or when complaints are received. If required, inspectors may recommend corrective action be taken. If a significant violation is found, a site complaint is issued. Corrective orders and penalties may be issued for violations in accordance with the Department's guidelines and procedures. Inspectors also investigate citizens' complaints about sewage sludge utilization.

SUCCESSES/CHALLENGES

The number of inspections and spot checks decreased from 224 in FY 2016 to 179 in FY 2017. A total of 1,640 audits were completed in FY 2017 which was a significant increase from 874 conducted in FY 2016. The RMP Biosolids Division was able to review a backlog of reports which contributed to the increase in audits in FY 2017.

While the coverage rate for sewage sludge utilization sites is 12%, it should be noted that many of these sites are farm fields that may only receive sewage sludge once or twice during a five-year permit life. Inspection efforts are concentrated toward those sites that are active during the year. The RMP will continue reporting the total coverage value for consistency with past values, and for comparison to other programs.

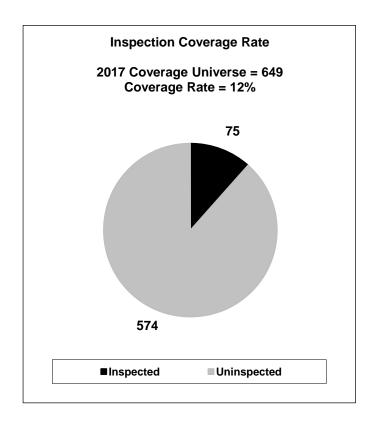
This page intentionally left blank.

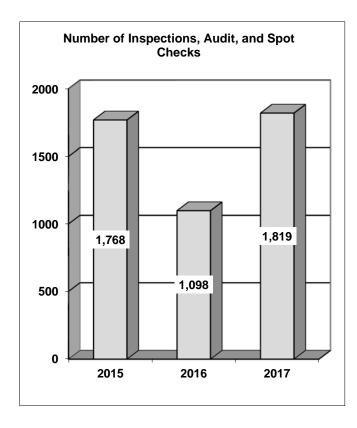
Sewage Sludge Utilization

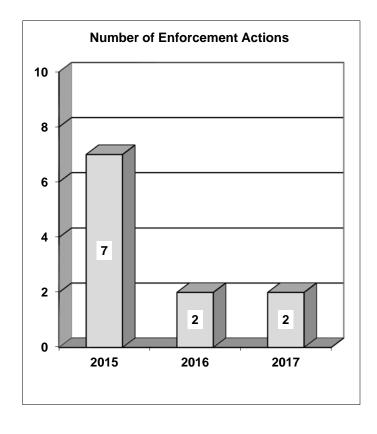
Performance Measure			TOTAL
PERMITTED SITES/FACILITIES			
Number of permits/registrations issued			
Number of permits/registrations in effect at fiscal year	end		645
OTHER REGULATED SITES/FACILITIES			
Unpermitted sites			4
INSPECTIONS			
Number of sites inspected ("inspected" defined as at the			75
Number of sites receiving off-site audits and record rev			310
Number of sites evaluated for compliance (sum of the			385
Number of inspections, spot checks (captures number			179
Number of audits (captures number of reviews of file/s	ubmittals for com	pliance)	1,640
Number of inspections, audits, spot checks (sum of the	two measures a	above)	1,819
COMPLIANCE PROFILE			
Number of inspected sites/facilities with significant violations			1
Percentage of inspected sites/facilities with significant			1%
Inspection coverage rate (number of sites inspected/co	verage universe)*	12%
SIGNIFICANT VIOLATIONS			
Number of significant violations involving environmental or health impact			
Number of significant violations based on technical/preventative deficiencies			0
Number of significant violations carried over awaiting disposition from previous fiscal			
year			0
Total number of significant violations (sum of the three measures above)			1
DISPOSITION OF SIGNIFICANT VIOLATIONS			
Resolved			1
Ongoing			0
ENFORCEMENT ACTIONS			
Number of compliance assistance rendered	I	I a	0
	Administrative	Civil/Judicial	Total
Number of show cause, remedial, corrective actions			
issued	0	0	0
Number of stop work orders	0	0	0
Number of injunctions obtained	0	0	0
Number of penalty and other enforcement actions 2 0			2
Number of referrals to Attorney General for possible criminal action			
PENALTIES Associated for the initial properties and the second in EXX			0.0
Amount of administrative or civil penalties obtained (\$ collected in FY)			\$0

^{*} Coverage rate above is computed as the total number of sites inspected divided by the total number of permits/licenses in effect.

Sewage Sludge Utilization







Animal Feeding Operations

PURPOSE

The Animal Feeding Operations (AFO) Division within the Resource Management Program (RMP) regulates discharges from farms with animals that are stabled or confined for 45 days or more in any 12-month period in an area where crops/forage are not grown. AFOs have the potential to discharge nutrients and sediments to surface waters if improperly designed, constructed, operated, or maintained.

AUTHORITY

FEDERAL: Federal Clean Water Act

STATE: Environment Article, Title 9, Subtitle 3; COMAR 26.08.

PROCESS

AFOs are subject to regulations through registration as a Concentrated Animal Feeding Operation (CAFO) or a Maryland Animal Feeding Operation (MAFO) under a General Discharge Permit (GD Permit) for AFOs. This GD Permit requires these operations to be designed, constructed, operated, and maintained according to specific standards which control or eliminate discharges of pollutants to the waters of the State. All large, and certain medium, AFOs are required to apply for coverage under the GD Permit.

During the five-year duration of the GD Permit, every registered operation will be inspected at least once to ensure compliance with the permit conditions. These conditions incorporate relevant portions of farm-specific required plans, including, but not limited to, a Comprehensive Nutrient Management Plan (CNMP) or a Nutrient Management Plan and Soil Conservation and Water Quality Plan, written in accordance with State and federal requirements. Complaints involving CAFOs or MAFOs are addressed by inspectors specifically assigned to the AFO Compliance Unit. Enforcement is accomplished through site complaints, notices of violation, and administrative, civil, and criminal mechanisms.

SUCCESSES/CHALLENGES

In FY2017, the AFO Division issued 193 permits compared to 158 in FY 2016. The number of permits in effect increased by 16 to 565 in FY 2017 from 549 in FY 2016. On December 1, 2014 a new GD Permit (14AF) went into effect with an expiration date of November 30, 2019. Currently, 275 permits are pending approval. All applications for new construction of AFOs, expansion of existing AFOs, or those that have allowed their coverage to expire are given priority. The remaining AFOs that were covered by the previous permit (09AF) are operating under an administratively extended registration.

The AFO Division inspected 181 sites in FY 2017 which was an increase from 174 in FY 2016. The number of inspections, audits and spot checks decreased in FY 2017 to 1,067 from 2,363 in FY 2016. The decrease was mainly due to audits conducted by the AFO Division decreasing to 844 in FY 2017 from 2,097 in FY 2016. The AFO Division audited one calendar year (2016) of Annual Implementation Reports (AIRs) compared to two calendar years (2014 and 2015) in FY 2016.

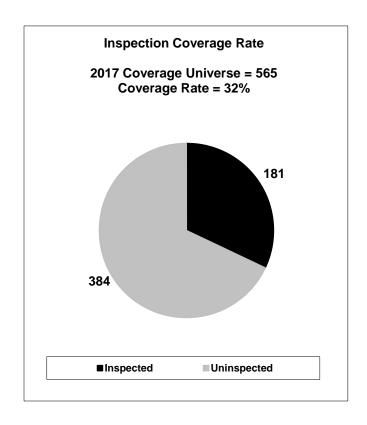
A new challenge for the AFO Division is the threat of Avian Influenza. The bio-security protocols limit inspections of poultry farms to one per day impacting the number of inspections being conducted.

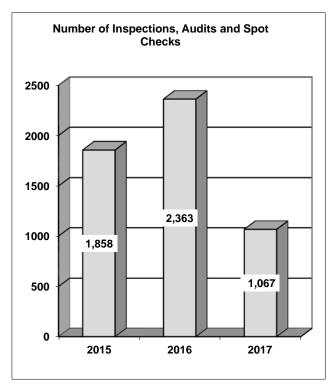
Animal Feeding Operations

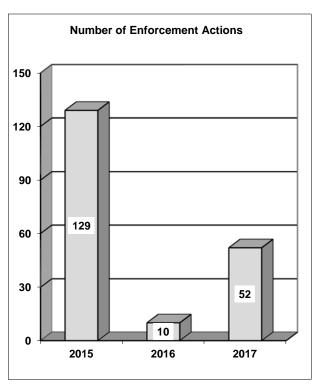
Performance Measure			TOTAL
PERMITTED SITES/FACILITIES			
Number of permits/registrations issued			193
Number of permits/registrations in effect at fiscal year er	nd		565
INSPECTIONS			
Number of sites inspected ("inspected" defined as at the	site)*		181
Number of sites receiving off-site audits and record review	ews, but not inspe	ected	435
Number of sites evaluated for compliance (sum of the tv	vo measures abo	ve)	616
Number of inspections, spot checks (captures number of	f compliance acti	vities at sites)	223
Number of audits (captures number of reviews of file/sul			844
Number of inspections, audits, spot checks (sum of the	two measures ab	ove)	1,067
COMPLIANCE PROFILE			
Number of inspected sites/facilities with significant violation	tions		5
Percentage of inspected sites/facilities with significant vi	olations		2%
Inspection coverage rate (number of sites inspected/cov	rerage universe)		22%
SIGNIFICANT VIOLATIONS			
Number of significant violations involving environmental	or health impact		5
Number of significant violations based on technical/preventative deficiencies			4
Number of significant violations carried over awaiting disposition from previous fiscal			
year			5
Total number of significant violations (sum of the three measures above)			14
DISPOSITION OF SIGNIFICANT VIOLATIONS			
Resolved			9
Ongoing			5
ENFORCEMENT ACTIONS			
Number of compliance assistance rendered			19
	Administrative	Civil/Judicial	Total
Number of show cause, remedial, corrective actions			
issued	0	0	0
Number of stop work orders	0	0	0
Number of injunctions obtained	0	0	0
Number of penalty and other enforcement actions	52	0	52
Number of referrals to Attorney General for possible criminal action			0
PENALTIES			
Amount of administrative or civil penalties obtained (\$ collected in FY) \$14			4,938

^{*}This includes inspections of sites that have not applied for coverage to determine the regulatory status.

Animal Feeding Operations







Natural Wood Waste Recycling

PURPOSE

The Solid Waste Program (SWP) issues Natural Wood Waste (NWW) Recycling permits to ensure that NWW is managed in a manner that will not cause harm to the public health and the environment. Recycling is conducted by chipping the wood waste (stumps, root mat, branches, logs, and brush) and converting it into products, including mulch and compost. The permitting system was designed to prevent large-scale fires at NWW facilities.

Natural wood waste facilities were targeted for additional inspections in FY 2003 and FY 2004 after several severe fires at this type of facility in FY 2002.

AUTHORITY

STATE: Environment Article, Title 9, Subtitle 17; COMAR 26.04.

PROCESS

Permits are required for the operation of facilities that recycle NWW (stumps, root mat, branches, logs, and brush). NWW activities are authorized by a General Permit or Individual Permit. Permits are not required for these kinds of operations at landfills, if the activities are performed by an individual or business recycling its own wood wastes on its own premises, or for wood waste recycling operations performed by a government or non-profit agency. Routine unannounced inspections are performed at these facilities several times a year to ensure compliance with the permit, as well as investigating citizen complaints. If violations are found, corrective actions are required in accordance with the Department's guidelines and procedures.

SUCCESSES/CHALLENGES

The majority of the NWW facilities were in compliance with General/Individual Permit conditions. As a result, only seven site complaints were issued in FY 2017.

This page intentionally left blank.

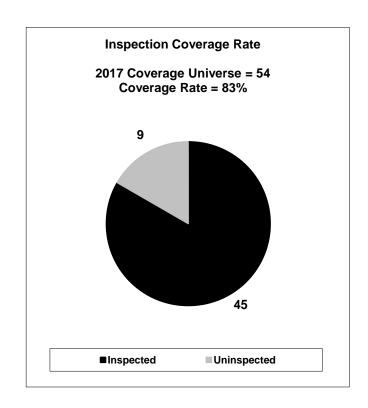
Natural Wood Waste Recycling

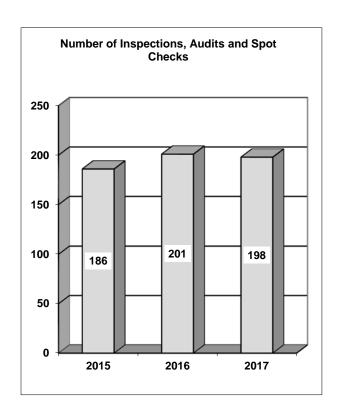
Performance Measure			TOTAL
PERMITTED SITES/FACILITIES			
Number of permits/registrations issued			11
Number of permits/registrations in effect at fiscal year en	nd		46
OTHER REGULATED SITES/FACILITIES			
Unpermitted sites at fiscal year end			8
INSPECTIONS			
Number of sites inspected ("inspected" defined as at the			45
Number of sites receiving off-site audits and record review			9
Number of sites evaluated for compliance (sum of the tw			54
Number of inspections, spot checks (captures number of			157
Number of audits (captures number of reviews of file/sul			41
Number of inspections, audits, spot checks (sum of the	two measures ab	ove)	198
COMPLIANCE PROFILE			
Number of inspected sites/facilities with significant violation			5
Percentage of inspected sites/facilities with significant vi			11%
Inspection coverage rate (number of sites inspected/cov	rerage universe)**		83%
SIGNIFICANT VIOLATIONS			
Number of significant violations involving environmental or health impact			13
Number of significant violations based on technical/preventative deficiencies			0
Number of significant violations carried over awaiting disposition from previous fiscal			
year			16
Total number of significant violations (sum of the three measures above)			29
DISPOSITION OF SIGNIFICANT VIOLATIONS			
Resolved			20
Ongoing			9
ENFORCEMENT ACTIONS			
Number of compliance assistance rendered			0
	Administrative	Civil/Judicial	Total
Number of show cause, remedial, corrective actions	_	_	_
issued	0	0	0
Number of stop work orders	0	0	0
Number of injunctions obtained	0	0	0
Number of penalty and other enforcement actions 7 0			7
Number of referrals to Attorney General for possible criminal action 0			
PENALTIES CONTRACTOR OF THE PROPERTY OF THE PR			
Amount of administrative or civil penalties obtained (\$ collected in FY) \$0			\$ 0

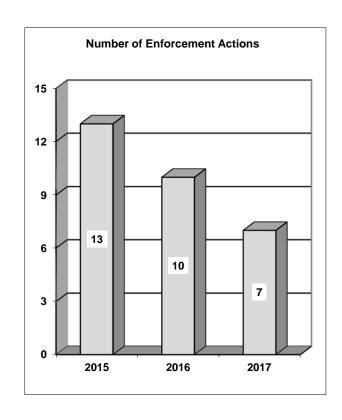
^{*} Number of inspected sites includes permitted facilities, government facilities that do not require permits, unpermitted natural wood waste operations and citizen complaints.

^{**} Coverage rate is computed as the total number of sites inspected and dividing that by the total number of permits/licenses in effect plus the number of unpermitted sites discovered and inspected.

Natural Wood Waste Recycling







Mining - Coal

PURPOSE

Federal law requires that a person obtain a permit in accordance with the federal Surface Mining Control and Reclamation Act (SMCRA or Act) to mine coal anywhere in the United States. The purpose of the Act was to establish a nationwide program to protect the public and the environment from the adverse effects of surface coal mining operations. In Maryland, the Department is authorized by the federal Office of Surface Mining to administer a surface mining control program consistent with the federal law. The Bureau of Mines Division (BOM) is responsible for processing, reviewing, and issuing all permits and enforcing all laws and regulations enacted by the State related to coal mine operations. These operations include extraction of coal by surface or underground mining methods, processing, and loading coal after extraction, recovering coal from coal refuse piles left by previous coal mining operations, and prospecting for coal. The Abandoned Mine Land Division uses funds available through Title IV of SMCRA, the EPA, and various State funds to eliminate health, safety, and environmental issues caused by coal mines that were inadequately reclaimed and abandoned prior to the date of the federal law (August 3, 1977).

AUTHORITY

FEDERAL: P.L. 95-87 Surface Mining Control and Reclamation Act of 1977 STATE: Environment Article, Title 15, Subtitle 1 through 11; COMAR 26.20

PROCESS

A person wanting to obtain a coal mining operations permit must file an application which includes maps, plans, and designs detailing how the operation is to be conducted and evaluations of potential environmental impacts that could result from the operations. The BOM reviews the designs and environmental evaluations and solicits comments on the proposed operations from the general public through public notifications and from government agencies through direct notification. If the BOM finds the application is in compliance with program requirements, a permit will be issued. The applicant is required to post a bond sufficient to assure reclamation of the site.

Permitted operations are inspected, at a minimum, twelve times per year for compliance with the plans contained in the permit application, conditions of the permit, and State coal mining laws and regulations. Permitted operations are also required to submit on a regular basis monitoring data for surface and ground water quality, data related to blasting, coal production, and progress reports relating to reclamation of the sites. This submitted data is reviewed for regulatory compliance.

Coal mining operations are required to reclaim the land to a condition similar to what existed prior to mining. Areas disturbed by the operations must be regraded to a similar shape and aspect as existed pre-mining and vegetated with diverse permanent species of plants that will stabilize the soil, prevent erosion, and support the intended post-mining use of the land. The bond posted for the permit will not be released for five years following completion of the mining operations, during which time the site will continue to be inspected and reclamation success evaluations will be performed by the BOM and the Maryland Land Reclamation Committee (LRC). The LRC is a group established by law comprised of government, industry, and private citizen representatives who, among other duties, are charged with

evaluating the success of reclamation on individual surface mine permits and without whose approval the bond cannot be released.

In addition, the Abandoned Mine Lands Division carries out the reclamation of pre-law areas mined prior to 1977 which were not adequately reclaimed. These reclamation activities improve the quality of the environment, increase the beneficial use of the land and water resources, and eliminate any dangers to public health and safety. Projects are selected from an inventory of documented sites developed by the Abandoned Mine Lands (AML) Division and approved by the Federal Office of Surface Mining.

SUCCESSES/CHALLENGES

The Mining Program met 100% of all legally-mandated inspection frequencies in FY 2017. State capital funds were used to assess the feasibility of Acid Mine Drainage (AMD) remediation in Matthew Run, measure quantity and quality of AMD discharges from three drainage tunnels, and assess AMD impacts in Jennings Run.

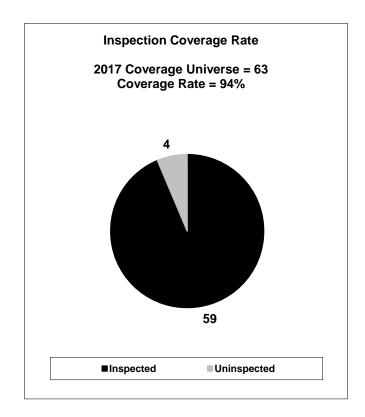
Using Federal Abandoned Mine funds provided by SMCRA and EPA, the AML completed projects that stabilized mine subsidence under a State road, stabilized two landslides impacting a county road and a railroad, repaired drainage infrastructure damaged by AMD, constructed several new AMD treatment systems, and performed operation and maintenance of fifty-three existing AMD treatment systems.

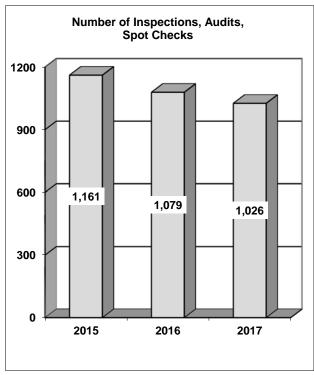
The BOM oversees the compliance of 58 inspectable units under Maryland's federally approved coal mining regulatory program. Reviewing, monitoring, and adjusting the reclamation liability of all active permitted mine sites to ensure that the posted bond is sufficient to fully reclaim the sites, should an operator vacate or forfeit a permit, is continuously being conducted by the BOM. Vindex Energy, one of the State's major permitees, recently emerged from bankruptcy and the BOM is continuing to monitor the company's sites to ensure that all necessary reclamation requirements are being fulfilled as the company winds down their operations in the State. A number of permittees have begun revising their reclamation plans to incorporate the newly formulated Undeveloped: Conservation Lands Alternative (CLA) reclamation guidelines. At the request of operators and landowners to enhance the wildlife habitat, the CLA was developed by the BOM in conjunction with the LRC to find a viable reclamation approach between undeveloped grasslands and forestlands.

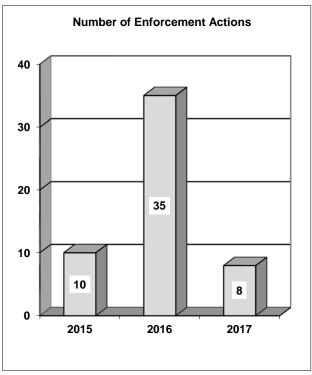
Mining - Coal

Performance Measure			TOTAL
PERMITTED SITES/FACILITIES			
Number of permits/licenses issued			
Number of permits/licenses in effect at fiscal year end			53
Prospect and forfeiture sites			10
OTHER REGULATED SITES/FACILITIES			
Coal mining operator licenses issued			25
Coal mining operator licenses in effect at fiscal year er	ıd		25
Surface coal mining blaster certifications issued			11
Surface coal mining blaster certifications at fiscal year	end		24
INSPECTIONS			
Number of sites inspected ("inspected" defined as at the	e site)		59
Number of sites audited but not inspected (places whe	re MDE reviewed	submittals but	
did not go to the site)			0
Number of sites evaluated for compliance (sum of the	two measures ab	ove)	59
Number of inspections, spot checks (captures number	of compliance ac	ctivities at sites)	770
Number of audits (captures number of reviews of file/s	ubmittals for com	pliance)	256
Number of inspections, audits, spot checks (sum of the	two measures a	lbove)	1,026
COMPLIANCE PROFILE			
Number of inspected sites/facilities with significant viol-	ations		7
Percentage of inspected sites/facilities with significant violations			12%
Inspection coverage rate (number of sites inspected/coverage universe)			94%
SIGNIFICANT VIOLATIONS			
Number of significant violations involving environmental or health impact			5
Number of significant violations based on technical/preventative deficiencies			3
Number of significant violations carried over awaiting disposition from previous fiscal			17
year			
Total number of significant violations (sum of the three measures above)			25
DISPOSITION OF SIGNIFICANT VIOLATIONS			23
Resolved			
Ongoing			2
ENFORCEMENT ACTIONS			
Number of compliance assistance rendered			142
	Administrative	Civil/Judicial	Total
Number of show cause, remedial, corrective actions			
issued	0	0	0
Number of stop work orders	0	0	0
Number of injunctions obtained	0	0	0
Number of penalty and other enforcement actions 8 0		8	
Number of referrals to Attorney General for possible criminal action			0
PENALTIES TO THE PENALT			
Amount of administrative or civil penalties obtained (\$ collected in FY)			\$4,800

Mining - Coal







Mining - Non-Coal

PURPOSE

The extraction of minerals is a basic and essential activity for the economic well being of the State and nation. This activity must be balanced against potential safety and environmental effects. The mining permit review evaluates possible impacts on surrounding properties, the local environment, and the public safety of the operation. Other impacts such as historical resources and habitat protection are reviewed as well. Each site is bonded to ensure compliance with the permit.

AUTHORITY

STATE: Environment Article – Title 15, Subtitle 8; COMAR 26.21

PROCESS

Upon issuance of a permit, the site is assigned an inspection frequency. This frequency can be adjusted at any time based on site conditions and workload. All water quality permits, wetland, waterway and sediment approvals are inspected as part of the mine permit inspection.

The Department does not have statutory authority to collect administrative penalties for non-coal mining permits but violations of other media associated with mining may be penalized as warranted. Mining laws do provide for civil and criminal penalties.

Improperly maintained environmental controls have the potential to degrade water quality through the transport of sediment-laden water from drainage and stormwater runoff, and can adversely impact the aquatic habitat. The program evaluates mining practices, reclamation, and stormwater management for compliance to ensure that adverse impacts to surface and groundwater are minimized.

SUCCESSES/CHALLENGES

The Department has worked closely with mine operators and surrounding communities to reduce the impacts of the mine sites to the communities. Mud tracking from mine sites onto community roadways continues to be a frequent issue that impacts communities. The Department has increased inspections at active sites and imposed penalties where problems have continued. Implementations of preventive measures have increased including installation of wheel washes have reduced impacts.

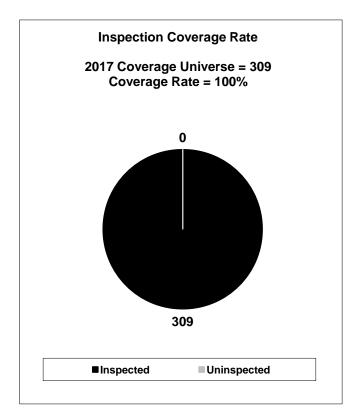
Another area of concern is blasting impacts on communities that have developed in areas proximate to quarry operations. The Department has met frequently with community leaders and has worked closely with quarry operators to reduce the impact of blasting. Changes in blast design, timing of shots, and more communication with impacted residents has helped to reduce the number of complaints from residents in areas with active quarries.

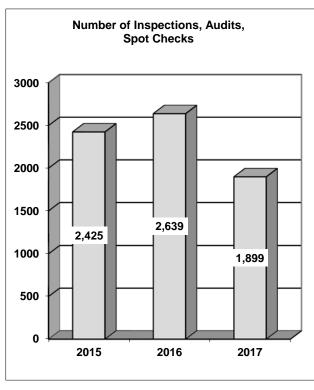
This page intentionally left blank.

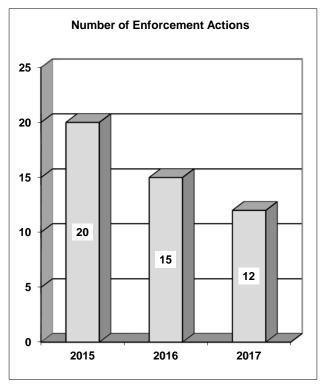
Mining – Non-Coal

Performance Measure			TOTAL
PERMITTED SITES/FACILITIES			
Number of permits/licenses issued			57
Number of permits/licenses in effect at fiscal year end			299
OTHER REGULATED SITES/FACILITIES			
Unpermitted Sites			10
INSPECTIONS			
Number of sites inspected ("inspected" defined as at the			309
Number of sites audited but not inspected (places whe	re MDE reviewed	d submittals but	
did not go to the site)			0
Number of sites evaluated for compliance (sum of the		,	286
Number of inspections, spot checks (captures number			459
Number of audits (captures number of reviews of file/s			1,440
Number of inspections, audits, spot checks (sum of the	two measures a	ibove)	1,899
COMPLIANCE PROFILE			
Number of inspected sites/facilities with significant violations			14
Percentage of inspected sites/facilities with significant			4%
Inspection coverage rate (number of sites inspected/coverage universe)			100%
SIGNIFICANT VIOLATIONS			
Number of significant violations involving environmental or health impact			8
Number of significant violations based on technical/preventative deficiencies			7
Number of significant violations carried over awaiting disposition from previous fiscal			
year Takaharan (airaifi aan kaisaifi aan (aran af tha tharan aan an			1
Total number of significant violations (sum of the three measures above)			16
DISPOSITION OF SIGNIFICANT VIOLATIONS			45
Resolved			15
Ongoing			1
ENFORCEMENT ACTIONS			
Number of compliance assistance rendered	A desiral a tora the sa	0:::1/1:::1:::1	0 T-1-1
Number of the surgery and distance which	Administrative	Civil/Judicial	Total
Number of show cause, remedial, corrective actions issued	2	0	
Number of stop work orders	0	0	0
Number of injunctions obtained	0	0	0
Number of penalty and other enforcement actions	10	0	10
Number of referrals to Attorney General for possible criminal action		0	
PENALTIES			
Amount of administrative or civil penalties obtained (\$ collected in FY)			\$32,500

Mining – Non-Coal







Oil and Gas Exploration and Production

PURPOSE

In the State of Maryland, drilling and operations of gas or oil wells, operations of a natural gas storage facilities and oil and natural gas exploration using seismic operations require a permit. Permits include environmental controls to ensure public safety, provide protection of public and private property, and minimize the impacts resulting from the operation.

AUTHORITY

STATE: Environment Article - Title 14, Subtitles 1, 2 and 3; COMAR 26.19.

PROCESS

Sites are assigned an inspection frequency during issuance of a permit, license, or authorization. Routine inspections of the facilities are scheduled in accordance with the assigned priorities and may be adjusted to reflect changes in workloads or inspection priorities. The inspector assesses compliance with permit conditions and determines if corrective action may be required. During active drilling operations, the frequency of inspection is higher compared to when a well is completed.

SUCCESSES/CHALLENGES

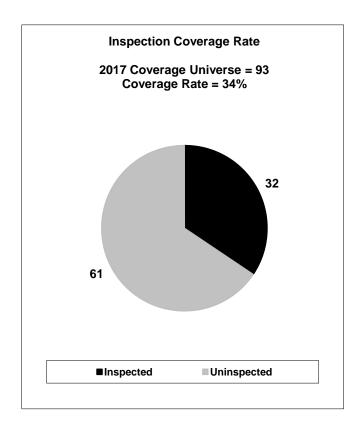
In FY 2017, there were no new applications for drilling and operating permits. During the 2017 General Assembly, legislation passed and was signed by the Governor that prohibits any hydro-fracking in the State of Maryland for the purpose of gas or oil production. Drafting of regulations that were previously proposed will not be completed. Existing storage wells will continue to be in use and will be inspected for structural integrity, environmental impacts, and public safety.

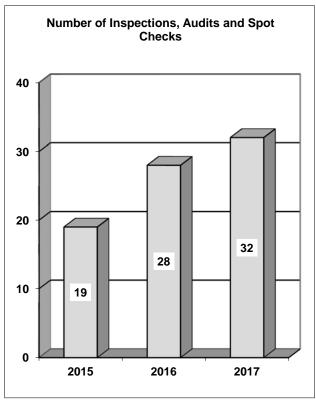
This page intentionally left blank.

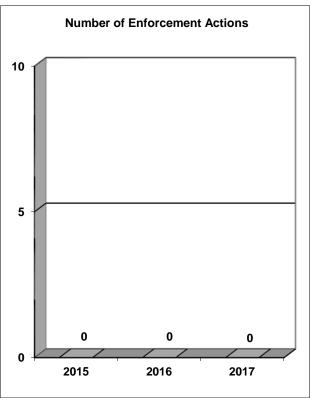
Oil and Gas Exploration and Production

Performance Measure			TOTAL	
PERMITTED SITES/FACILITIES				
Number of permits/licenses issued				
Number of permits/licenses in effect at fiscal year end			93	
INSPECTIONS				
Number of sites inspected ("inspected" defined as at the	e site)		32	
Number of sites audited but not inspected (places whe	re MDE reviewed	d submittals but		
did not go to the site)			0	
Number of sites evaluated for compliance (sum of the	two measures ab	ove)	32	
Number of inspections, spot checks (captures number			32	
Number of audits (captures number of reviews of file/s	ubmittals for com	pliance)	0	
Number of inspections, audits, spot checks (sum of the	two measures a	ibove)	32	
COMPLIANCE PROFILE				
Number of inspected sites/facilities with significant violations	ations		0	
Percentage of inspected sites/facilities with significant			0%	
Inspection coverage rate (number of sites inspected/co	verage universe)	34%	
SIGNIFICANT VIOLATIONS				
Number of significant violations involving environmenta			0	
Number of significant violations based on technical/preventative deficiencies			0	
Number of significant violations carried over awaiting disposition from previous fiscal				
year			0	
Total number of significant violations (sum of the three measures above)			0	
DISPOSITION OF SIGNIFICANT VIOLATIONS				
Resolved			0	
Ongoing			0	
ENFORCEMENT ACTIONS				
Number of compliance assistance rendered				
	Administrative	Civil/Judicial	Total	
Number of show cause, remedial, corrective actions				
issued	0	0	0	
Number of stop work orders	0	0	0	
Number of injunctions obtained 0 0				
Number of penalty and other enforcement actions 0 0				
Number of referrals to Attorney General for possible criminal action			0	
PENALTIES				
Amount of administrative or civil penalties obtained (\$ collected in FY)			\$0	

Oil and Gas Exploration and Production







Electronics Recycling

PURPOSE

The Maryland Statewide Electronics Recycling Program (MSERP) regulates the manufacturers and retailers of Covered Electronic Devices (CEDs). A CED is a computer or video display device with a screen that is greater than 4 inches measured diagonally. This includes computers, computer monitors, televisions, portable DVD players, cell phones, tablets, etc. A CED does not include a video display device that is part of a motor vehicle or that is contained within a household appliance or commercial, industrial, or medical equipment. Manufacturers of CEDs that intend to sell these devices in Maryland are required to register with the Maryland Department of the Environment and pay a registration fee. The fee, which is paid annually, is based on the number of CEDs the manufacturer sold in Maryland during the previous year, as well as whether the manufacturer has a Department approved CED takeback program. To qualify, the takeback program must meet certain requirements, such as provision of a free method for consumers to return the manufacturer's CEDs for recycling and a method for consumers to remove personal data from CEDs prior to return for recycling (if applicable). Both manufacturers and retailers are prohibited from selling or offering for sale CEDs in the State unless the manufacturer of those CEDs is registered with the Department.

AUTHORITY

STATE: Environment Article, Title 9, Subtitle 17.

PROCESS

Each manufacturer of a qualifying CED must complete and submit a registration form with the proper accompanying registration fee to the Department by the annual submission deadline of March 1st. The Department tracks registrations and payments submitted by manufacturers of CEDs. The annual registration is valid until the last day of February of the following year (e.g., registrations due March 1, 2017 are valid until February 28, 2018).

The annual registration fee is determined based upon the number of CEDs sold by a manufacturer in Maryland the previous year (e.g., the 2017 registration fee is based upon 2016 sales data) and whether or not the manufacturer has a Department approved CED takeback program. Industry sales data, purchased by the Department, is used to verify the quantity of CEDs sold and reported to the Department by each manufacturer via the annual registration form. The Department also reviews and approves or denies manufacturer takeback programs.

A list of registered manufacturers is generated and posted on the Department's website. The listings for manufacturers with an approved takeback program are hyperlinked and/or are accompanied with a toll-free phone number to be used by customers to obtain details on a manufacturer's takeback program.

The Department inspects CED manufacturer web pages, brick-and-mortar stores, and web based retailers to determine manufacturer compliance with the MSERP.

SUCCESSES/CHALLENGES

Manufacturers who sold unregistered CEDs in Maryland, which were discovered through retailer inspections, registered their brands after being notified by a retailer. In FY 2017, 88% of manufacturers registered by the March deadline. This shows the continued effectiveness of the registration process in conjunction with the retailers' inspections. In FY 2017, the Department renewed the purchase of national electronic manufacturer sales information which allows a faster and more accurate review of manufacturer registration forms and verification of fees owed.

Because manufacturer registrations are issued throughout the year and a fiscal year (July – June) spans two registration years (March – February), the number of registrations issued during a fiscal year may vary from the number that are in effect at the end of that fiscal year. This explains why 136 annual registrations were issued during FY 2017 and only 109 were in effect as of the end of that fiscal year.

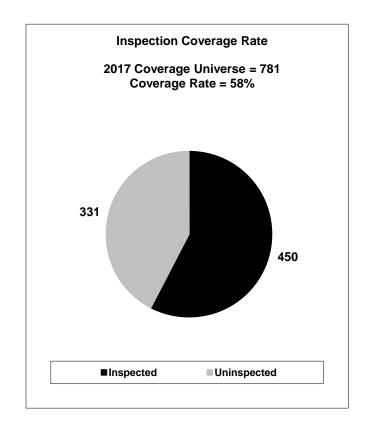
All brick-and-mortar electronic retailers were in compliance with the MSERP at the end of FY 2017. The Department inspected 450 sites in FY 2017, a significant increase from 347 in FY 2016.

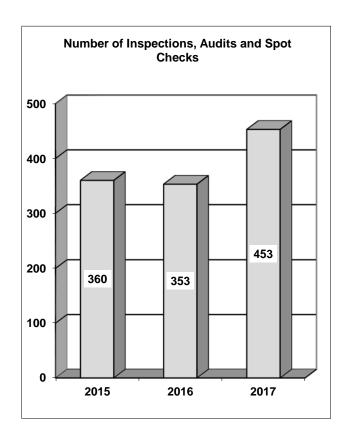
Electronics Recycling

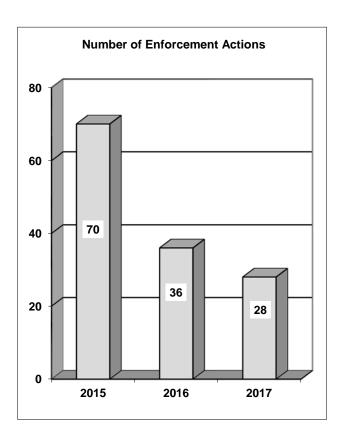
Performance Measure			TOTAL
PERMITTED SITES/FACILITIES			
Number of registrations issued			136
Number of registrations in effect at fiscal year end			109
OTHER REGULATED SITES/FACILITIES			
Number of retail sites*			781
INSPECTIONS			
Number of sites inspected ("inspected" defined as at the			450
Number of sites receiving off-site audits and record review	ews, but not inspe	ected	0
Number of sites evaluated for compliance (sum of the tv			450
Number of inspections, spot checks (captures number of	f compliance acti	vities at sites)	453
Number of audits (captures number of reviews of file/su	bmittals for comp	liance)	0
Number of inspections, audits, spot checks (sum of the	two measures ab	ove)	453
COMPLIANCE PROFILE			
Number of inspected sites/facilities with significant viola	tions		0
Percentage of inspected sites/facilities with significant v	iolations		0%
Inspection coverage rate (number of sites inspected/cov	verage universe)		58%
SIGNIFICANT VIOLATIONS			
Number of significant violations involving environmental or health impact			0
Number of significant violations based on technical/preventative deficiencies			0
Number of significant violations carried over awaiting disposition from previous fiscal			
year			0
Total number of significant violations (sum of the three measures above)			0
DISPOSITION OF SIGNIFICANT VIOLATIONS			
Resolved			0
Ongoing			0
ENFORCEMENT ACTIONS			3
Number of compliance assistance rendered			
	Administrative	Civil/Judicial	Total
Number of show cause, remedial, corrective actions			
issued	0	0	0
Number of stop work orders	0	0	0
Number of injunctions obtained 0 0			
Number of penalty and other enforcement actions 28 0			
Number of referrals to Attorney General for possible criminal action 0			
PENALTIES			
Amount of administrative or civil penalties obtained (\$ co	ollected in FY)		\$0

^{*} The number of retail sites is used to calculate the universe.

Electronics Recycling







This page intentionally left blank.

WATER AND SCIENCE ADMINISTRATION

Water and Science Administration Executive Summary

The Water and Science Administration (WSA) has compliance and enforcement responsibilities for the water quality and resource conservation programs that follow in this report. The Compliance Program is responsible for compliance associated with state groundwater discharges, federal and state surface water discharges, pretreatment, erosion and sediment control for construction activity, waterway construction, and tidal and non-tidal wetlands. The Water Supply Program (WSP) is responsible for public drinking water and water appropriation and use permit compliance, and the Sediment, Stormwater and Dam Safety Program (SSDSP) is responsible for dam safety compliance.

WSA's Compliance Program inspects sites for compliance with numerous laws, regulations and permits or other authorizations addressing wastewater discharges, surface water and groundwater pollution, stormwater discharges and erosion and sediment control, tidal and nontidal wetlands, and waterway construction. As a result, many of the enforcement cases may address numerous categories of violations and injunctive relief.

WSA's Compliance Program continues to prioritize inspections to ensure compliance with environmental laws. All people holding general permits for stormwater associated with construction activities are required to inspect their sites for erosion and sediment controls weekly and after every major storm event. Thirteen county governments and 10 municipalities are delegated erosion and sediment control enforcement authority for these projects and perform inspections of projects in their jurisdictions. In 2013, the Compliance Program revised its erosion and sediment control inspection priorities to focus on large construction sites. Larger sites take longer to inspect and may hold multiple Agency permits, which may translate to fewer sites visited, but their environmental impact when in noncompliance can be much greater than small sites.

The Sediment, Stormwater, and Dam Safety Program (SSDSP) is responsible for reviewing and approving erosion and sediment control and stormwater management plans for State and federal construction projects and has seen an increase in best management practice (BMP) retrofit project submissions in the last year. Over the course of the last year, SSDSP completed the transfer of sediment control and stormwater management plan review and approval authority to the State Highway Administration (SHA) and the Maryland Transit Administration (MTA). Currently, all new construction projects undertaken by these agencies will be reviewed and approved by SHA and MTA. This will allow SSDS staff to concentrate on new development projects from all other State and federal agencies.

SSDSP is also responsible for administering Maryland's Dam Safety Program. This involves issuing permits and inspecting new dam construction and maintenance and repair of existing structures. The State's current inventory contains 572 dams, 66 of which are breached and not inspected on a regular basis. A total of 665 permits have been issued for Maryland's inventory. This amount includes the number of new dams built and the total number of maintenance and repair permits issued. In past years, a significant compliance concern for the SSDSP is that many of Maryland's high and significant hazard dams lacked current Emergency Action Plans (EAPs), which are critical for storm preparedness and

public safety. In May 2017, the State enacted new legislation requiring that owners of High and Significant hazard dams must submit updated EAPs by May 1st of each year.

The Dam Safety Division (DSD) receives requests for technical expertise regarding small embankment facilities. The addition of two engineers in FY 2017 to the DSD was instrumental in addressing this issue. The DSD continues to engage the soil conservation districts and local county stormwater management officials. The DSD will continue these efforts in the future.

The mission of the Water Supply Program (WSP) is accomplished through planning and permitting for water withdrawal, protection of water sources that are used for public water supplies, oversight and enforcement of routine water quality monitoring at public water systems, regular on-site inspections of public water systems, review of design plans for new or upgraded water treatment, and prompt response to water supply emergencies.

In FY 2017, Maryland continued implementation and enforcement of the Safe Drinking Water Act (SDWA) for all public water systems (PWS) in Maryland in accordance with the most recent primacy MDE has received. To assist PWS with meeting the compliance requirements of the rules, WSP provided training and on-site technical assistance throughout the State. It is expected that even with the additional assistance from the WSP, the systems with limited resources will encounter challenges in the implementation of the most recent regulations in the first couple of years after the rules become effective; this is generally seen as an increase in the number of technical violations. During this period, the compliance rate for PWSs in Maryland improved in comparison to the previous year.

WSP recorded almost 39,000 additional audits of reports submitted by drinking water systems. This is more than double the number of audits performed in past years. The migration of data to the Safe Drinking Water Information System-State (SDWIS-State) was completed in late FY 2016. The new database is designed to capture more of the compliance data that are submitted to MDE by the public water systems and allows the auditing of this additional data.

For FY 2017, the program heightened its concerns about lead in drinking water as a result of the problems in Flint, Michigan, legionella outbreaks in hospitals and preventative measures to avoid Legionella outbreaks, monitoring schools for lead (FY2017 House Bill 270), and emerging contaminants such as perfluorinated compounds (PFOS and PFOA).

During FY 2017, WSP worked with permittees with Water Appropriation and Use Permits to bring them into compliance. Larger public water systems conduct water audits and submit water loss plans to reduce unaccounted for water. Reviews of the audits showed that many systems need to devote additional resources into reducing the amount of unaccounted-for water. Notices of Violation were sent to permit holders with outstanding reporting requirements, expired permits, and those who used water in excess of their permitted allocation.

Water and Science Administration Performance Measures Executive Summary

	2016 Totals	2017 Totals
PERMITTED SITES/FACILITIES Number of Permits/Licenses Issued Number of Permits/Licenses in Effect at Fiscal Year End	4,257 26,950	4,175 24,548
OTHER REGULATED SITES/FACILITIES Other Sites	3,602	3,583
INSPECTIONS Number of Sites Inspected Number of Sites Audited but Not Inspected Number of Inspections, Audits, Spot Checks	4,630 3,200 46,569	5,563 3,353 89,417
ENFORCEMENT ACTIONS Number of Compliance Assistance Rendered Number of Enforcement Actions Taken*	8,308 1,432	7,711 771
PENALTIES Amount of Administrative or Civil Penalties Obtained	\$1,176,876	\$1,652,682

^{*} Calculated as the sum of all enforcement actions for each program as listed in the chart for each program.

This page intentionally left blank.

Discharges – Groundwater (Municipal & Industrial)

PURPOSE

Excessive nutrients, bacteria, and industrial pollutants in wastewater have the potential to impact the quality of groundwater. The groundwater discharge permitting process provides a means of managing these impacts through monitoring, inspection and enforcement. The Wastewater Permits Program issues groundwater discharge permits to control the disposal of treated municipal or industrial wastewater into the State's groundwater via spray irrigation or other land-treatment methods such as subsurface discharge. Upon permit issuance, the Compliance Program is responsible for inspections and compliance assurance. Groundwater discharge permits establish pollutant discharge limits and require the permit holder to meet self-monitoring, record-keeping, and reporting requirements to protect public health and minimize groundwater pollution.

AUTHORITY

STATE: Environment Article, Title 9, Subtitle 3; COMAR 26.08

PROCESS

The Compliance Program performs inspections of sites with groundwater discharge permits as part of its overall inspection priority scheme, with priority given to sites that are the subject of complaints or are in violation based on failure to perform required self-monitoring and reporting, or due to violations of the effluent limitations in the permit. The inspector may conduct unannounced inspections and may collect samples for independent laboratory analysis as necessary to verify compliance with permit limits. Self-monitoring results are filed at the frequency specified by the permit (usually monthly or quarterly) in the form of Discharge Monitoring Reports (DMRs). DMRs are reviewed in the office, including queries of electronic data in the Integrated Compliance Information System to identify violations, and during inspections at the facilities in order to determine whether the facility is in compliance with applicable requirements. DMR reviews are shown in the following table on the line identified as "Inspections, Audits, Spot Checks." DMR reviews are not included in the determination of the inspection coverage rate.

SUCCESSES/CHALLENGES

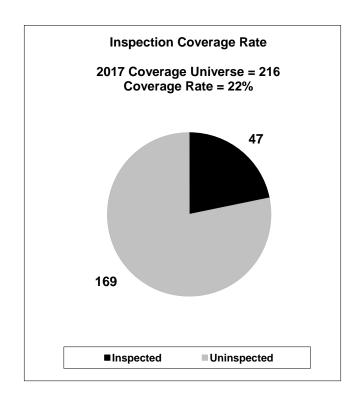
WSA continues to investigate and pursue enforcement cases to address groundwater pollution. WSA works with the Attorney General's Office on enforcement cases to address groundwater pollution concerns.

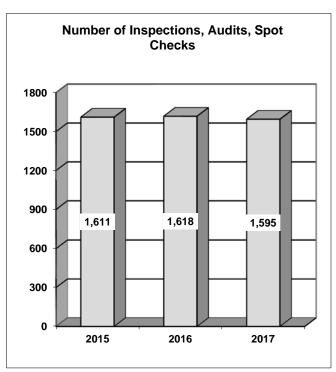
This page intentionally left blank.

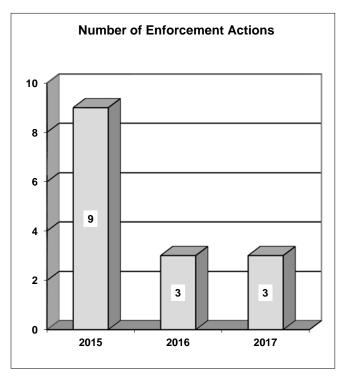
Discharges – Groundwater (Municipal and Industrial)

Performance Measure			TOTAL
PERMITTED SITES/FACILITIES			
Number of permits/licenses issued			52
Number of permits/licenses in effect at fiscal year end			216
INSPECTIONS			
Number of sites inspected ("inspected" defined as at the	ne site)		47
Number of sites audited but not inspected (places whe	re MDE reviewed	submittals but	
did not go to the site)			106
Number of sites evaluated for compliance (sum of the			153
Number of inspections, spot checks (captures number			84
Number of audits (captures number of reviews of file/s	ubmittals for com	pliance)	1,511
Number of inspections, audits, spot checks (sum of the	e two measures a	ibove)	1,595
COMPLIANCE PROFILE			
Number of inspected sites/facilities with significant viol	ations		2
Percentage of inspected sites/facilities with significant	violations		4%
Inspection coverage rate (number of sites inspected/co	overage universe)	22%
SIGNIFICANT VIOLATIONS			•
Number of significant violations involving environmenta	al or health impac	t	0
Number of significant violations based on technical/preventative deficiencies			2
Number of significant violations carried over awaiting disposition from previous fiscal			
year			15
Total number of significant violations (sum of the three measures above)			17
DISPOSITION OF SIGNIFICANT VIOLATIONS			_
Resolved			7
Ongoing			10
ENFORCEMENT ACTIONS			
Number of compliance assistance rendered			
	Administrative	Civil/Judicial	Total
Number of show cause, remedial, corrective actions	_	_	
issued	2	0	2
Number of stop work orders	0	0	0
Number of injunctions obtained	0	0	0
Number of penalty and other enforcement actions 1 0			
Number of referrals to Attorney General for possible criminal action			0
PENALTIES			
Amount of administrative or civil penalties obtained (\$ collected in FY)			\$15,170

Discharges – Groundwater (Municipal and Industrial)







Discharges - Surface Water (Municipal & Industrial) State and NPDES Permits

PURPOSE

The federal Clean Water Act's National Pollutant Discharge Elimination System (NPDES) Program controls water pollution generated from a wide variety of sources including industrial activities, sewage treatment plants, certain agricultural activities and stormwater runoff from industrial, municipal and agricultural sources. All industrial, commercial or institutional facilities that discharge wastewater, including stormwater from certain industrial facilities, directly to surface waters of Maryland need a permit. Permit holders include local, state, and federal government agencies, as well as privately-owned treatment systems.

The NPDES permit system includes a stormwater component to control pollution generated from runoff associated with certain industrial sites, municipal storm sewer systems, construction activities, and concentrated animal feeding operations. Eleven categories of industry, and storm sewer systems operated by certain government agencies, are required under the Clean Water Act to have their stormwater discharges covered under an NPDES permit. For any construction activity that disturbs one or more acres, coverage must be obtained under MDE's general and individual NPDES permits for construction activity. These permits require developers to perform self-inspection and record keeping to ensure that sediment and erosion control measures are maintained and functioning in accordance with approved plans to prevent water pollution and stream bank erosion caused by excess erosion, siltation, and stormwater flows from construction sites.

Surface water discharge permits may combine all applicable State and NPDES requirements into one permit for facilities that discharge to State surface waters. The permit is designed to protect water quality in the water receiving the discharge.

AUTHORITY

FEDERAL: Clean Water Act

STATE: Environment Article, Title 9, Subtitle 3; COMAR 26.08

PROCESS

The Compliance Program performs inspections of sites with surface water discharge permits as part of its overall inspection priority scheme, with priority given to sites that are the subject of complaints or in violation based on failure to perform permit required self-monitoring and reporting or due to violations of the effluent limitations in the permit. The inspector may conduct unannounced inspections and may collect samples for independent laboratory analysis as necessary to verify compliance with permit limits. Self-monitoring results are filed at the frequency specified by the permit (usually monthly or quarterly) in the form of Discharge Monitoring Reports (DMRs). During FY 2017 EPA regulations that require all DMRs to be submitted by the regulated entities via an electronic system took effect. Maryland uses the NetDMR system for this purpose, and the DMRs permittees submit through NetDMR are passed electronically to EPA's Integrated Compliance Information System database (ICIS). DMRs are reviewed in the office, including queries of ICIS to identify violations, and during inspections at the facilities in order to determine whether the criteria for "Significant Noncompliance" have been met. DMR reviews performed by the Compliance Program's Enforcement Division are included in the following

Table on the line identified as "Inspections, Audits, Spot Checks." DMRs were reviewed for all permitted sites that require DMR submittals as a part of their permit.

SUCCESSES/CHALLENGES

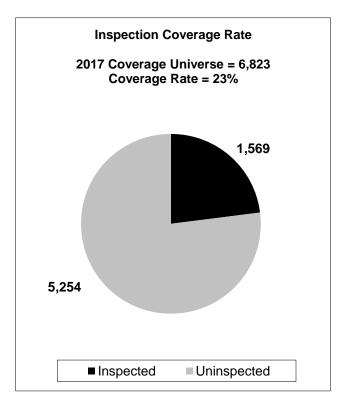
The Compliance Program inspects sites to check for compliance with numerous laws, regulations and permits or other authorizations addressing wastewater discharges, surface water and groundwater pollution, stormwater discharges and erosion and sediment control, tidal and nontidal wetlands and waterway construction, so many of the enforcement cases address numerous categories of violations and injunctive relief.

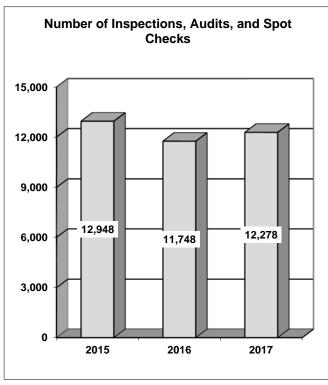
Discharges – Surface Water (Municipal and Industrial) State and NPDES Permits

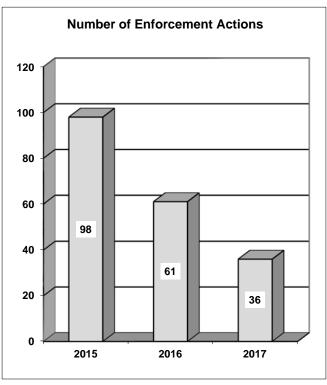
Performance Measure			TOTAL
PERMITTED SITES/FACILITIES			
Number of permits/licenses issued*			1,317
Number of permits/licenses in effect at fiscal year end			6,823
INSPECTIONS			
Number of sites inspected ("inspected" defined as at the	ne site)		1,569
Number of sites audited but not inspected (places whe	re MDE reviewed	d submittals but	
did not go to the site)			1,002
Number of sites evaluated for compliance (sum of the			2,571
Number of inspections, spot checks (captures number			3,794
Number of audits (captures number of reviews of file/s		<u> </u>	8,484
Number of inspections, audits, spot checks (sum of the	two measures a	above)	12,278
COMPLIANCE PROFILE			
Number of inspected sites/facilities with significant violations			16
Percentage of inspected sites/facilities with significant			1%
Inspection coverage rate (number of sites inspected/co	overage universe)	23%
SIGNIFICANT VIOLATIONS			
Number of significant violations involving environmenta	al or health impac	ot	33
Number of significant violations based on technical/preventative deficiencies			2
Number of significant violations carried over awaiting disposition from previous fiscal			
year			129
Total number of significant violations (sum of the three measures above)			164
DISPOSITION OF SIGNIFICANT VIOLATIONS			
Resolved			67
Ongoing			97
ENFORCEMENT ACTIONS			
Number of compliance assistance rendered			323
	Administrative	Civil/Judicial	Total
Number of show cause, remedial, corrective actions	_		
issued	7	1	8
Number of stop work orders	0	0	0
Number of injunctions obtained 0 0			
Number of penalty and other enforcement actions 27 1			
Number of referrals to Attorney General for possible criminal action			0
PENALTIES			
Amount of administrative or civil penalties obtained (\$ collected in FY) \$1,53			\$1,532,625

^{*} This number includes new permits, renewals, and conversions/modifications of permits.

Discharges – Surface Water (Municipal & Industrial) State and NPDES Permits







Discharges – Pretreatment (Industrial)

PURPOSE

The Pretreatment Program is responsible for regulating wastewaters from industrial and other non-domestic sources discharged into publicly-owned treatment works (POTW). The Pretreatment Program seeks to prevent the discharge of toxic or corrosive discharges to the collection systems serving POTWs that may result in process upsets and failure of critical infrastructure. In accordance with its authority as delegated by EPA, MDE oversees 20 local pretreatment programs that are responsible for 180 industrial sources. In addition, pretreatment permits are issued directly to five industries discharging to non-delegated POTWs. Local pretreatment program responsibilities include issuing discharge permits to industrial users, conducting industrial inspections and performing compliance monitoring, developing and enforcing local limits, enforcing federal pretreatment standards, and assessing penalties against industrial users. These requirements are included in a delegation agreement, which is signed by the operator of the POTW and WSA, and incorporated by reference into the NPDES permit issued by WSA. Local governments are responsible for issuing penalties and enforcement actions associated with this program; therefore, those numbers are not reflected in WSA's enforcement statistics.

AUTHORITY

FEDERAL: Clean Water Act

STATE: Environment Article, Title 9, Subtitle 3; COMAR 26.08

PROCESS

The Pretreatment Program oversees local pretreatment program implementation. This oversight is performed by the permitting program staff by conducting pretreatment compliance inspections of pretreatment programs; audits of pretreatment programs; joint review of industrial user permits; independent and joint industrial inspections with the POTW; review of quarterly status reports from the delegated POTWs; and initiation of enforcement actions when the POTW fails to act in accordance with its delegated responsibilities. The Pretreatment Program also issues permits to categorical industrial users discharging to wastewater treatment plants in areas of the state without delegated pretreatment programs. Compliance of these industrial users is tracked by review of periodic compliance reports and the results of annual inspections.

WSA oversees delegated pretreatment programs and takes enforcement action when needed to support the proper treatment of industrial discharges to wastewater collection and treatment systems to prevent damage to the treatment processes or infrastructure and pass through of pollutants to waters of the State.

The Pretreatment Program currently issues permits to categorical industrial users located in areas not serviced by jurisdictions with delegated pretreatment programs. In addition it provides oversight to 20 delegated pretreatment programs with technical and regulatory assistance. The Pretreatment Program also performs inspections at several industrial users that are permitted by local delegated pretreatment programs. The inspection coverage rate includes these industrial users as well as the entities directly permitted by WSA.

SUCCESSES/CHALLENGES

The Program is responsible for inspecting the permittees, the POTWs and only some of the industrial users permitted by the delegated POTWs. The Program is required by statute to provide a 100% coverage rate of those facilities. In FY 2017, the program successfully met that requirement.

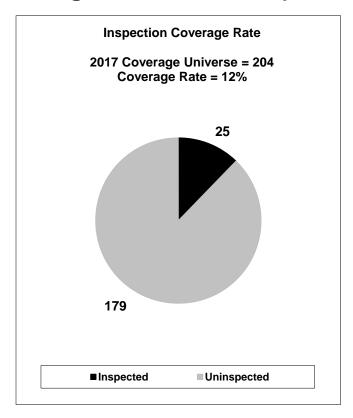
Discharges – Pretreatment (Industrial)

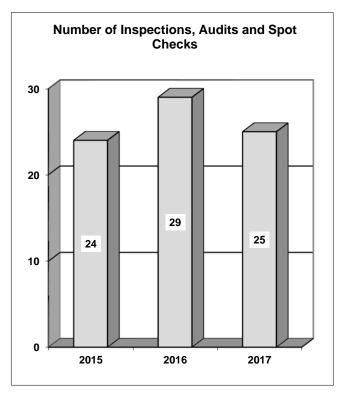
Performance Measure			TOTAL	
PERMITTED SITES/FACILITIES				
Number of permits/licenses issued				
Number of permits/licenses in effect at fiscal year end	*		4	
OTHER REGULATED SITES/FACILITIES				
POTWs			20	
POTW issued permits (delegated programs)			180	
INSPECTIONS				
Number of sites inspected ("inspected" defined as at the			25	
Number of sites audited but not inspected (places whe	re MDE reviewed	d submittals but	:	
did not go to the site)			0	
Number of sites evaluated for compliance (sum of the			25	
Number of inspections, spot checks (captures number				
Number of audits (captures number of reviews of file/s			0	
Number of inspections, audits, spot checks (sum of the	two measures a	ibove)	25	
COMPLIANCE PROFILE				
Number of inspected sites/facilities with significant violations			1	
Percentage of inspected sites/facilities with significant	violations		4%	
Inspection coverage rate (number of sites inspected/co	overage universe) **	12%	
SIGNIFICANT VIOLATIONS				
Number of significant violations involving environmental or health impact				
Number of significant violations based on technical/preventative deficiencies			1	
Number of significant violations carried over awaiting disposition from previous fiscal				
year			0	
Total number of significant violations (sum of the three measures above)			1	
DISPOSITION OF SIGNIFICANT VIOLATIONS				
Resolved			1	
Ongoing			0	
ENFORCEMENT ACTIONS				
Number of compliance assistance rendered			2	
	Administrative	Civil/Judicial	Total	
Number of show cause, remedial, corrective actions			0	
issued	0	0	0	
Number of stop work orders 0 0				
Number of injunctions obtained 0 0				
Number of penalty and other enforcement actions 1 0			1	
Number of referrals to Attorney General for possible criminal action			0	
PENALTIES			40	
Amount of administrative or civil penalties obtained (\$ collected in FY)			\$0	

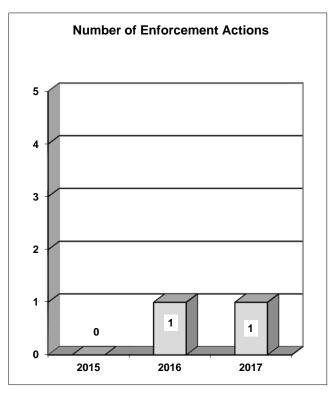
^{*} These are State-permitted industries subject to Categorical Pretreatment Standards under U.S. EPA regulations 40 CFR 403.6 and 40 CFR Chapter I, Subpart N.

** Coverage rate is defined as the number of sites inspected divided by the sum of permits/licenses in effect, the POTWs and the significant industrial users.

Discharge – Pretreatment (Industrial)







Stormwater Management and Erosion & Sediment Control for Construction Activity

PURPOSE

The purpose of the erosion and sediment control program is to lessen the impact to the aquatic environment caused by sediment leaving construction sites. The purpose of the stormwater management program is to reduce stream channel erosion, pollution, siltation, and local flooding caused by land use changes associated with urbanization, by maintaining, after development, the pre-development runoff conditions. Any construction activity in Maryland that disturbs 5,000 square feet or more of land or results in 100 cubic yards or more of earth movement must have approved erosion and sediment control and stormwater management plans before construction begins.

AUTHORITY

FEDERAL: Clean Water Act, Section 402; 40 CFR

STATE: Environment Article, Title 4, Subtitle 1 and Subtitle 2; COMAR 26.17

PROCESS

Inspection and enforcement authority for erosion and sediment control has been delegated or partially delegated to 13 counties, and eight municipalities and the Washington Suburban Sanitary Commission (WSSC) by the state. MDE inspections cover construction projects in non-delegated counties and State and federal projects. This report does not reflect the erosion and sediment control inspection and enforcement activities conducted by local governments in delegated jurisdictions.

Stormwater management approval for all non-state and non-federal projects is, by law, the responsibility of each local jurisdiction. MDE inspections of stormwater management facilities are performed for State and federal projects only. Upon issuance of a permit or authorization [whether by WSA's Sediment, Stormwater and Dam Safety Program (SSDSP) or by the local sediment control approval authority], a project file is transferred to the Compliance Program where an inspection priority is assigned. Routine inspections are scheduled based on the assigned priority and as workload allows. Facilities are not given advance notification of routine inspections. At any time during the process, the inspection frequency can be adjusted as site conditions or workload demand.

Stormwater and Erosion and Sediment Control are combined into one table because at the State level these projects are reviewed and approved as one project. For State and federal projects, plan review is performed by SSDSP and inspections are performed by the Compliance Program. All other projects are reviewed at the local level, and if delegated, inspected at the local level. In non-delegated jurisdictions, the MDE Compliance Program performs sediment control inspections.

Inspections performed related to an NPDES permit for the discharge of stormwater associated with construction activities are included in the table for surface water discharges.

SUCCESSES/CHALLENGES

Inspections are prioritized by focusing on large construction sites in non-delegated areas and State and federal projects, along with sites brought to MDE's attention by citizen complaints. In 2013, Larger sites take longer to inspect, which results infewer sites visited, but their impact when in noncompliance can be much greater than small sites.

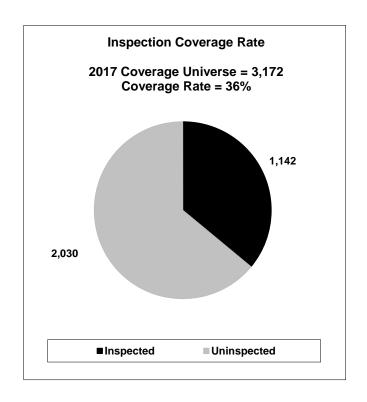
As in previous years, the Allegany, Caroline, Frederick, Queen Anne's and Washington Soil Conservation Districts continued to perform Erosion and Sediment Control inspections on behalf of MDE under Memoranda of Understanding. These districts are independent of county government. The numbers of sites inspected and numbers of inspections on the following table only include MDE's activities.

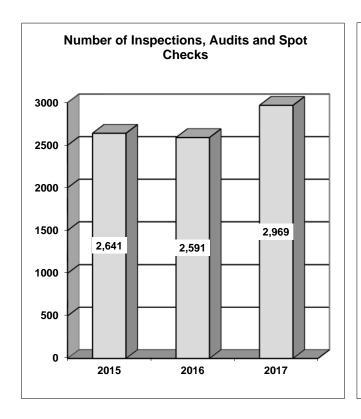
The Compliance Program continues to review files to ensure expired and completed projects are removed from the Program's list of approvals in effect. Similarly to last year's report, this review has resulted in a significant decrease in the number of sediment approvals reported as in effect in this year's report when compared with the FY 2016 report.

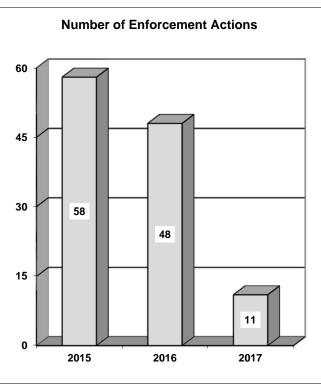
Stormwater Management and Erosion & Sediment Control for Construction Activity

Performance Measure			TOTAL
PERMITTED SITES/FACILITIES			
Number of approvals issued			263
Number of approvals in effect at fiscal year end			3,127
INSPECTIONS			
Number of sites inspected ("inspected" defined as at the	•		1,142
Number of sites audited but not inspected (places whe	re MDE reviewed	d submittals but	
did not go to the site)			0
Number of sites evaluated for compliance (sum of the			1,142
Number of inspections, spot checks (captures number			2,969
Number of audits (captures number of reviews of file/s	ubmittals for com	pliance)	0
Number of inspections, audits, spot checks (sum of the	two measures a	ibove)	2,969
COMPLIANCE PROFILE			
Number of inspected sites/facilities with significant violations	ations		8
Percentage of inspected sites/facilities with significant			1%
Inspection coverage rate (number of sites inspected/co	verage universe)	36%
SIGNIFICANT VIOLATIONS			
Number of significant violations involving environmenta	al or health impac	t	7
Number of significant violations based on technical/preventative deficiencies			0
Number of significant violations carried over awaiting disposition from previous fiscal			
year			80
Total number of significant violations (sum of the three measures above)			87
DISPOSITION OF SIGNIFICANT VIOLATIONS			
Resolved			27
Ongoing			60
ENFORCEMENT ACTIONS			
Number of compliance assistance rendered			272
	Administrative	Civil/Judicial	Total
Number of show cause, remedial, corrective actions			
issued	3	1	4
Number of stop work orders	0	0	0
Number of injunctions obtained 0 0			
Number of penalty and other enforcement actions 7 0			
Number of referrals to Attorney General for possible criminal action			0
PENALTIES			
Amount of administrative or civil penalties obtained (\$ collected in FY)			\$90,414

Stormwater Management and Erosion & Sediment Control for Construction Activity







Water Supply Program

PURPOSE

The mission of the Water Supply Program (WSP) is to ensure that public drinking water systems provide safe and adequate water to all current and future users in Maryland, and that appropriate usage, planning, and conservation policies are implemented for Maryland's This mission is accomplished through proper planning for water withdrawal, protection of water sources that are used for public water supplies, oversight and enforcement of routine water quality monitoring at public water systems, regular on-site inspections of water systems, review of design plans for new or upgraded water treatment, and prompt response to water supply emergencies. In addition to ensuring that public drinking water systems meet federal and State requirements under the Public Water System Supervision program, WSP also administers the wellhead/source protection program, and issues Water Appropriation and Use Permits for both public and privately owned water suppliers, and thousands of other entities withdrawing water for agricultural, industrial or commercial purposes statewide. The Program also certifies laboratories that analyze water samples and issues licenses for water samplers, and oversees two professional licensure Boards: the Board of Water and Wastewater Systems Operators and the Board of Well Drillers. Because all of these activities reside together in WSP, Maryland has the ability to evaluate and regulate public drinking water systems from a broad perspective that includes an evaluation of the resource for both quantity and quality. WSP's comprehensive approach ensures safe and adequate drinking water for over five million Marylanders, while protecting the sustainability of water resources for present and future Marylanders.

Community and Non-Transient Non-Community Water Systems

WSP regulates approximately 999 community water systems (including municipal, county, and private systems), and non-transient non-community water systems (such as businesses, schools, and day care facilities that have their own water source). These systems must test for over 90 regulated contaminants on schedules that vary based on water source, system type and population.

Transient Non-Community Water Systems

In addition, there are approximately 2,282 transient non-community water systems (such as rest areas, gas stations, campgrounds, and restaurants with their own water source) throughout the State, which are regularly inspected and tested for acute contaminants. Since 1998, WSP has negotiated delegation agreements with county health departments for enforcement of Safe Drinking Water Act regulations for the transient non-community water systems. Seventeen of the twenty-three counties have accepted delegated authority for these systems, and WSP directly enforces the requirements for the six remaining counties.

Drinking Water Laboratory Certification

This program is mandated by the federal Safe Drinking Water Act. The certification assures the reliability of the compliance samples that are analyzed by State-certified laboratories. Providing high quality data is critical to evaluating public water systems, and is the primary means of evaluating the safety of the drinking water supplies. The laboratories that are certified under this program are also used by the county health

departments and other MDE programs to analyze drinking water for private wells, and for investigation of underground storage tanks.

Water Appropriation and Use Permits

In order to conserve and protect the State's water resources, WSP regulates water withdrawals and diversions through a permitting system. Water uses for most purposes, including public supply, business, institutional, subdivision of land, or agricultural use over 10,000 gallons per day (gpd), require a permit. Groundwater users of 5,000 gpd or less may file for a Notice of Exemption in lieu of obtaining a permit unless the use is by a community water system, or within a designated water management strategy area. Maryland regulates water use under the doctrine of reasonable use, which means the quantity must be reasonable for its intended purpose, and the impacts of the use to the natural resources of the State must not be unreasonable.

Board of Waterworks and Waste Systems Operators

In order to protect the quality of water in Maryland, protect public health and prevent pollution, WSP oversees a state-wide certification program for operators and superintendents of water treatment plants, water distribution systems, wastewater treatment plants, wastewater collection systems, industrial wastewater facilities and certain pretreatment facilities that discharge to sanitary sewers. Certification helps to protect public health and the environment by setting minimum education, experience, and examination standards that applicants must satisfy.

Board of Well Drillers

As part of Maryland's strategy to assist in the orderly development and protection of its groundwater resources, and protect the public interest, the State Board of Well Drillers was created in 1968. The Board of Well Drillers is responsible for regulation of individuals who engage in the practice of well drilling, and installation of water pumps and water conditioning equipment. The Board sets standards and administers qualifying examinations to license individuals who drill water wells, or install water pumps or water conditioning equipment. The practice of well drilling includes engaging in any of the following activities for profit: (1) Making, altering, repairing or sealing a well; or (2) Installing, altering, repairing or disconnecting well system equipment.

PROCESS

Community and Non-Transient Non-Community Water Systems

WSP uses a multi-tier approach to ensure that public drinking water systems in Maryland are able to provide a safe and adequate supply of drinking water to their consumers. This approach includes review and approval of potential water sources and construction plans; evaluation of a new system's technical, financial, and managerial capacity; regular inspection of drinking water facilities; close oversight of water quality monitoring; and ensuring licensed operators are employed by water treatment facilities.

Public water systems are required to conduct routine sampling of their water quality. The type and frequency of analysis depend on the type of system, its population, and the vulnerability of its water supply. WSP reviews and evaluates more than 50,000 water quality records each year. Emphasis is placed on preventive measures to avoid serious public health incidents. The vast majority of drinking water violations are corrected

immediately, or following the issuance of a Notice of Violation. Systems must notify their consumers when violations of the Safe Drinking Water Act occur.

Transient Non-Community Water Systems

Seventeen of the 23 counties are delegated responsibilities from WSP for transient non-community water systems. These counties conduct routine inspections and ensure that systems are monitored in accordance with State and federal requirements. Transient non-community water systems are required to monitor only for contaminants that have acute health risks, including nitrate, nitrite, and bacteria. In addition to providing funding, WSP provides guidance and training to the counties, and reports health-based violations to EPA for these systems. WSP conducts evaluations on all new public drinking water wells to determine whether groundwater systems are under the influence of surface water. Groundwater systems under the influence of surface water will be required to meet federally-mandated treatment technique requirements, and to conduct additional bacteria monitoring as well as turbidity monitoring. In addition, WSP performs audits of the delegated counties every three years in order to determine that regulations are implemented appropriately.

WSP directly oversees implementation of federal and State regulations for 725 transient non-community water systems in Anne Arundel, Charles, Prince George's, Montgomery, Cecil, and Wicomico counties since these six counties declined acceptance of the delegated program and funding assistance. Oversight includes regular inspections of the systems, enforcement of monitoring requirements, and follow-up to any water quality problems that arise. WSP reports technical and health-based violations to EPA on a quarterly basis for these systems.

Drinking Water Laboratory Certification

The Water Supply Program regulates and certifies 43 in-State and 59 out-of-State laboratories that analyze compliance samples for public drinking water systems. All instate laboratories are inspected on a triennial basis. In addition, laboratories submit an annual renewal package that includes performance testing results for each approved test method, standard operating procedures, and method detection limit studies. An inspection is required before a laboratory receives certification, or approval for a new test method.

Water Appropriation and Use Permits

The Water Appropriation Permit review process is complex, and requires significant technical and administrative evaluation. All applicants except agricultural users are required to submit the results of aquifer tests and hydrogeologic investigations as part of their permitting process. For agricultural users, WSP staff conducts hydrogeologic investigations on their behalf.

Applicants for new permits or increases in large withdrawals must identify adjacent property owners and notify them of a pending application. WSP verifies the notification list and sends an additional notification, providing a brief summary statement of the potential impacts and providing an opportunity for the public to comment or request an informational meeting. This notice is also published in a local paper. In some cases, WSP may determine that the requested withdrawal could have an unreasonable impact on the water resource and/or other users in the vicinity and, as a result, the permit request is denied or modified.

Since 2014 the Program has used a web-based format database (Water Supply Information and Permitting System) that is geographically based, allowing project managers to observe the relationship between a withdrawal request and other nearby permits.

In FY 2017, 439 water appropriation permits were issued. At the end of the FY 2017, there were 7,813 active permits reflecting a total annual average authorized use of about 10 billion gallons per day.

Board of Waterworks and Waste Systems Operators

In FY 2017, 1,134 new certifications were issued and 1,255 certifications were renewed. At the end of the fiscal year there were 9117 active certifications.

Board of Well Drillers

In FY 2017, 60 new licenses were issued and 446 licenses were renewed. At the end of the fiscal year there were 504 active licenses. The Board took two disciplinary actions against licensed master well drillers in FY2017.

SUCCESSES/CHALLENGES

Community and Non-transient Non-community Water Systems

In FY2017, Maryland continued implementation of the new federal drinking water regulations. These regulations are complex, and, in many cases, result in increased monitoring and capital costs for the regulated communities. WSP provided training and onsite technical assistance for water systems throughout the State. The Program's emphasis on assisting smaller systems to better understand compliance requirements for the existing rules resulted in an overall improved compliance rate for all water systems in Maryland during this period

In FY2017, because of the lead issues in Flint, Michigan, questions regarding whether every State uniformly implements the lead and copper rule became a dominating topic nationally. In Maryland, it required a significant amount of resources be dedicated to this issue. The impact of this water quality problem on Maryland has been limited, but the demand for information placed an additional workload on staff.

There was a large increase in the number of audits for drinking water systems. Beginning in March 2016, the migration of data from the legacy database (Public Drinking Water Information System-PDWIS) to the Safe Drinking Water Information System-State (SDWIS-State) was completed. The new database is designed to capture more of the compliance data that are submitted to MDE by the public water systems allowing the program to audit these additional data.

Transient Non-Community Water Systems

The transient non-community water systems continue to represent a challenge to Water Supply Program and the County Health Departments. Effective April 2016, the Revised Total Coliform Rule added new regulatory requirements for increased testing, and follow-up in the event that coliform bacteria is detected in the drinking water. Additional site visits,

assessments, and special seasonal start-up testing requirements have impacted workloads.

Water Appropriation and Use Permits

During FY 2017, WSP worked with permittees to bring them into compliance. Larger public water systems conduct water audits and submit water loss plans to reduce unaccounted for water. Reviews of the audits showed that many systems need to devote additional resources into reducing the amount of unaccounted-for water. Notices of Violation were sent to permit holders with outstanding reporting requirements, expired permits, and those who used water in excess of their permitted allocation.

Laboratory Certification

In FY 2017, the Laboratory Certification Program met its targeted goal of completing all triennial inspections for the year.

Public Water System Enforcement

As of June 30, 2017, 343 enforcement actions had been issued to community and non-transient non-community water systems. Seventeen of these water systems had violations that were based on exceeding drinking water health standards. The remaining violations were technical violations.

This page intentionally left blank.

Water Supply Program

Community and Non-Transient Non-Community Water Systems

Performance Measure		ater bysterns	TOTAL	
PERMITTED SITES/FACILITIES				
Number of permits/licenses issued			0	
Number of permits/licenses in effect at fiscal year end			0	
OTHER REGULATED SITES/FACILITIES				
Number of community and non-transient non-commun	ty water systems	*	999	
INSPECTION	<u> </u>			
Number of sites inspected ("inspected" defined as at the			482	
Number of sites audited but not inspected (places whe		submittals but		
did not go to the site)			517	
Number of sites evaluated for compliance (sum of the	two measures ab	ove)	999	
Number of inspections, spot checks (captures number	of compliance ac	ctivities at sites)	482	
Number of audits (captures number of reviews of file/s	ubmittals for com	pliance)	53,439	
Number of inspections, audits, spot checks (sum of the	two measures a	ibove)	53,921	
COMPLIANCE PROFILE				
Number of inspected sites/facilities with significant viol			0	
Percentage of inspected sites/facilities with significant			0%	
Inspection coverage rate (number of sites inspected/co		***	48%	
SIGNIFICANT VIO	ATIONS			
Number of significant violations involving environmental or health impact			0	
Number of significant violations based on technical/preventative deficiencies			0	
Number of significant violations carried over awaiting disposition from previous fiscal year			0	
Total number of significant violations (sum of the three measures above)			0	
DISPOSITION OF SIGNIFIC	ANT VIOLATION	is	L	
Resolved			0	
Ongoing			0	
ENFORCEMENT ACTIONS			•	
Number of compliance assistance rendered ****			999	
	Administrative	Civil/Judicial	Total	
Number of show cause, remedial, corrective actions				
issued	0	0	0	
Number of stop work orders	0	0	0	
Number of injunctions obtained	0	0	0	
Number of penalty and other enforcement actions	343	0	343	
Notices given to public by water systems under Section 9-410			46	
Number of referrals to Attorney General for possible criminal action			0	
PENALTIE	S			
Amount of administrative or civil penalties obtained (\$			\$6,500	
his number is the total number of systems at the end of the fiscal year. This number can fluctuate throughout the year. The coverage				

^{*} This number is the total number of systems at the end of the fiscal year. This number can fluctuate throughout the year. The coverage universe is 1,005.

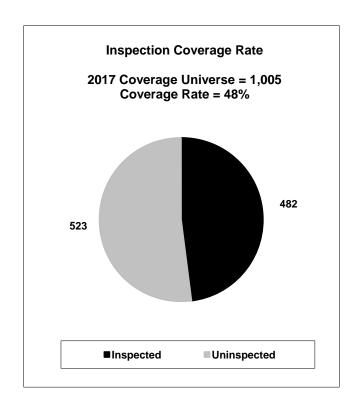
^{**} Number of sites in significant violation includes sites with violations carried over. MDE adopted a new policy for significant violations that was implemented in FY 2009.

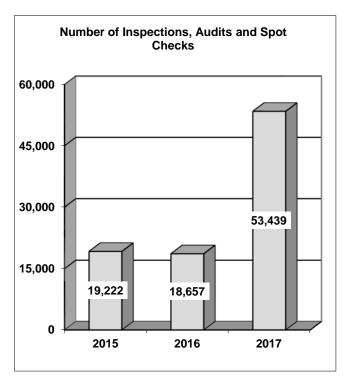
*** Coverage rate is computed by dividing the number of inspected systems by the total number of community and non-transient non-

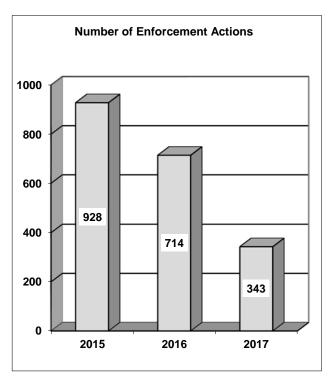
community water systems.

^{****} This number includes actions to inform public water systems of monitoring requirements under the Safe Drinking Water Act.

Community and Non-transient Non-Community Water Systems







Transient Non-Community Water Systems

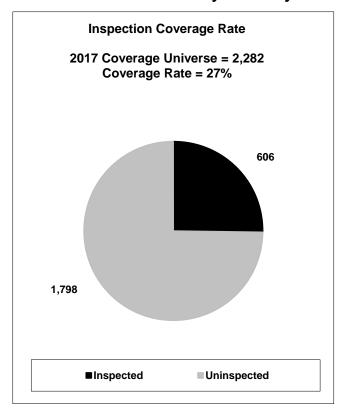
Performance Measure			
PERMITTED SITES/FACILITIES			
Number of permits/licenses issued			
Number of permits/licenses in effect at fiscal year end			N/A
OTHER REGULATED SITES/FACILITIES			
Number of transient non-community water systems			2,282
INSPECTION	IS		
Number of sites inspected ("inspected" defined as at the			606
Number of sites audited but not inspected (places whe	re MDE reviewed	d submittals but	1,556
did not go to the site)			
Number of sites evaluated for compliance (sum of the			2,162
Number of inspections, spot checks (captures number			606
Number of audits (captures number of reviews of file/s			14,710
Number of inspections, audits, spot checks (sum of the	two measures a	above)	15,316
COMPLIANCE PROFILE			1
Number of inspected sites/facilities with significant violations			0
Percentage of inspected sites/facilities with significant	violations		0%
Inspection coverage rate (number of sites inspected/co	verage universe) *	27%
SIGNIFICANT VIOL			
Number of significant violations involving environmental or health impact			0
Number of significant violations based on technical/preventative deficiencies			0
Number of significant violations carried over awaiting d	isposition from p	revious fiscal	
year			2
Total number of significant violations (sum of the three	measures above	e)	2
DISPOSITION OF SIGNIFICANT VIOLATIONS			
Resolved			2
Ongoing			0
ENFORCEMENT ACTIONS			L
Number of compliance assistance rendered			0
	Administrative	Civil/Judicial	Total
Number of show cause, remedial, corrective actions			
issued	0	0	0
Number of stop work orders	0	0	0
Number of injunctions obtained	0	0	0
Number of penalty and other enforcement actions	212	0	212
Notices given to public by water systems under Section 9-410 **			
Number of referrals to Attorney General for possible criminal action			0
PENALTIES			
Amount of administrative or civil penalties obtained (\$ collected in FY)			\$0

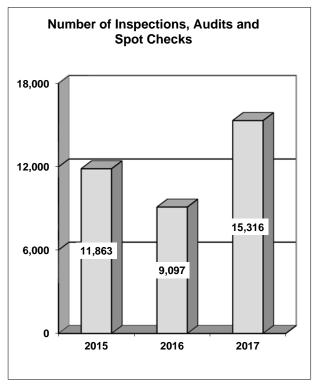
^{*} Coverage rate is computed by dividing the number of inspected systems by the total number of transient non-community water systems.

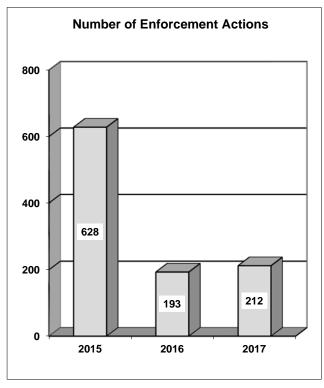
** This number includes actions to inform public water systems of monitoring requirements under the Safe Drinking Water Act.

Note: counties have until 9/30/2016 to submit reports for FY 2016.

Transient Non-Community Water Systems







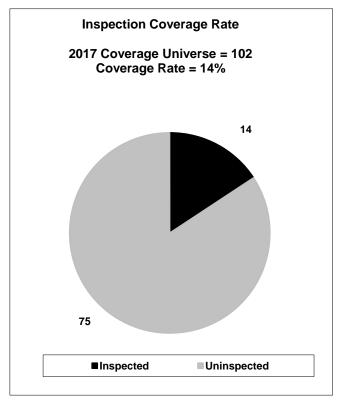
Water Supply Program Drinking Water Laboratory Certification

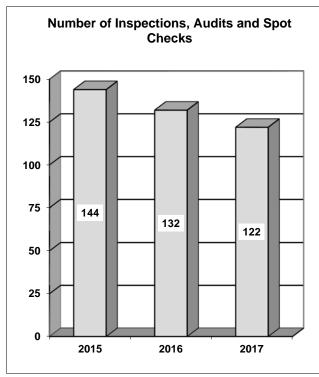
Performance Measure				
PERMITTED SITES/FACILITIES				
Number of permits/licenses issued				
Number of permits/licenses in effect at fiscal year end			102	
OTHER REGULATED SITES/FACILITIES				
Number of state-certified drinking water laboratories*			102	
INSPECTION				
Number of sites inspected ("inspected" defined as at the			14	
Number of sites audited but not inspected (places whe	re MDE reviewed	d submittals but		
did not go to the site)			100	
Number of sites evaluated for compliance (sum of the t			114	
Number of inspections, spot checks (captures number			18	
Number of audits (captures number of reviews of file/si			104	
Number of inspections, audits, spot checks (sum of the	two measures a	ibove)	122	
COMPLIANCE PROFILE			T	
Number of inspected sites/facilities with significant viola			0	
Percentage of inspected sites/facilities with significant			0%	
Inspection coverage rate (number of sites inspected/co)*	14%	
SIGNIFICANT VIOLATIONS				
Number of significant violations involving environmental or health impact			0	
Number of significant violations based on technical/pre	ventative deficie	ncies	0	
Number of significant violations carried over awaiting dyear	isposition from p	revious fiscal	0	
Total number of significant violations (sum of the three	measures above	e)	0	
DISPOSITION OF SIGNIFICANT VIOLATIONS				
Resolved		-	0	
Ongoing			0	
ENFORCEMENT ACTIONS				
Number of compliance assistance rendered				
·	Administrative	Civil/Judicial	Total	
Number of show cause, remedial, corrective actions				
issued	0	0	0	
Number of stop work orders	0	0	0	
Number of injunctions obtained 0 0		0		
Number of penalty and other enforcement actions	0	0	0	
Notices given to public by water systems under Section 9-410				
Number of referrals to Attorney General for possible criminal action			N/A 0	
PENALTIES				
Amount of administrative or civil penalties obtained (\$ collected in FY)				

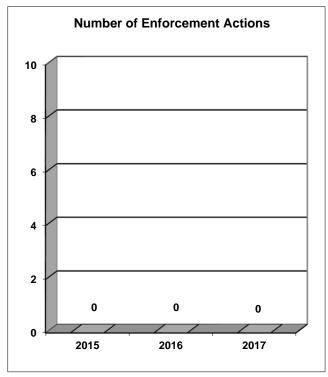
^{*} This is the total number of laboratories that had certification during the fiscal year and may be greater than the number in effect at the end of the fiscal year.

** Coverage rate is computed by dividing the number of inspected systems by the total number of water quality laboratories.

Water Supply Program Drinking Water Laboratory Certification





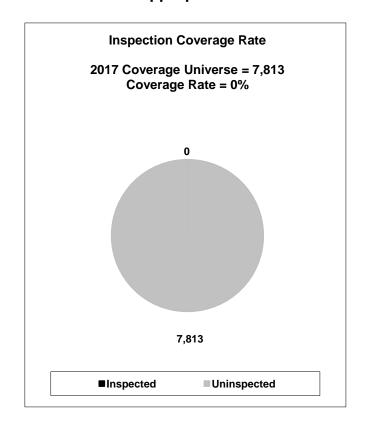


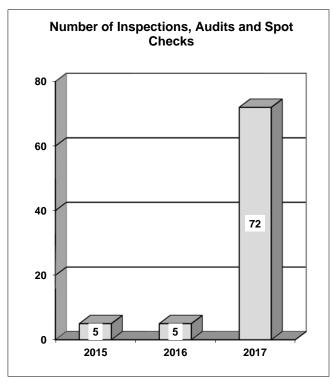
Water Supply Program Water Appropriation Permits

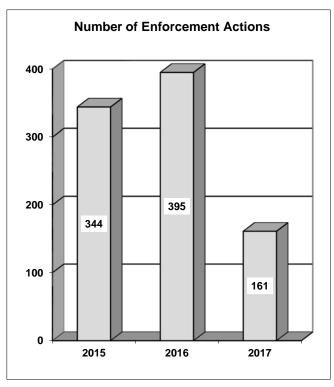
Performance Measure			
PERMITTED SITES/FACILITIES			
Number of permits/licenses issued			439
Number of permits/licenses in effect at fiscal year end			7,813
OTHER REGULATED SITES/FACILITIES			
			N/A
INSPECTION			
Number of sites inspected ("inspected" defined as at the			0
Number of sites audited but not inspected (places whe	re MDE reviewed	d submittals but	
did not go to the site)			72
Number of sites evaluated for compliance (sum of the			72
Number of inspections, spot checks (captures number			
Number of audits (captures number of reviews of file/s			72
Number of inspections, audits, spot checks (sum of the	two measures a	ibove)	72
COMPLIANCE PROFILE*			1 -
Number of inspected sites/facilities with significant viola			0
Percentage of inspected sites/facilities with significant			0%
Inspection coverage rate (number of sites inspected/co)	0.0%
SIGNIFICANT VIOL			
Number of significant violations involving environmental or health impact			
Number of significant violations based on technical/pre	ventative deficie	ncies	0
Number of significant violations carried over awaiting disposition from previous fiscal year			0
Total number of significant violations (sum of the three	measures ahove	7)	0
DISPOSITION OF SIGNIFICANT VIOLATIONS			
Resolved			
Ongoing			0
ENFORCEMENT ACTIONS			
Number of compliance assistance rendered			5,949
Number of compliance assistance rendered	Administrative	Civil/Judicial	Total
Number of show cause, remedial, corrective actions	7 tarriir ilotrati vo	Olvii/Oddiolai	Total
issued	0	0	0
Number of stop work orders	0	0	0
Number of injunctions obtained	0	0	0
Number of penalty and other enforcement actions			161
Notices given to public by water systems under Section 9-410			
Number of referrals to Attorney General for possible criminal action			N/A 0
PENALTIES			
Amount of administrative or civil penalties obtained (\$ collected in FY)			

^{*} This activity does not include inspections. Annual or semiannual reports are required for certain water appropriation permits.

Water Appropriation Permits







Waterway Construction – Dam Safety

PURPOSE

The purpose of the Dam Safety Division is to ensure that dams and other impoundment structures are designed, constructed, operated, and maintained safely, in order to protect public safety. The Dam Safety Division issues waterway construction permits for new dams and ponds, as well as for modifications to existing water impoundments. In addition, the Dam Safety Division conducts safety inspections of existing dams, conducts construction inspections, and provides technical assistance to dam owners and local Soil Conservation Districts (SCDs).

Many dams in Maryland were constructed decades ago and are now showing signs of deterioration. In order to provide safe service, dams require frequent safety inspections, monitoring, maintenance, and rehabilitation. In addition to larger dams, thousands of smaller dams (typically under 20 feet high) were constructed decades ago with corrugated metal pipe spillways. Often constructed on farms that have since been developed into residential communities, many of these dams are now in poor condition and threaten the safety of residents who live in newer homes constructed downstream of them.

The Dam Safety Division, through its dam inspection, dam owner assistance, permitting, and enforcement activities, seeks to prevent dam failures and the resultant loss of life, property damage, and environmental impacts. In addition to possible loss of life and significant property damage, significant erosion of stream channels and sediment deposition occur downstream of a failed embankment structure. In addition, dam failures can cause significant damage to wetlands and habitat, both aquatic and terrestrial, through the destructive force of the depth and velocity of the flood wave.

AUTHORITY

STATE: Environment Article, Title 5, Subtitle 5; COMAR 26.17.04.05

PROCESS

Dam Safety Division engineers conduct quality assurance inspections. The Compliance Program may inspect the site to determine whether construction has begun, perform sediment control inspections at the request of the Dam Safety Division, or respond to citizens' complaints.

Dams are classified into three categories according to the consequences of a potential failure:

- High Hazard: loss of life and significant property damage
- Significant Hazard: property/infrastructure damage
- Low Hazard: damage to floodplain and the dam itself

The inspection frequency is based on national guidelines and is responsive to the potential failure consequences as follows:

Hazard Class	Number in Category	Inspection Frequency	Sites Targeted/Year
High	89	Annually	89
Significant	125	Every 3 years	42
Low	292	Every 5-7 years	50
Total	506		181

Based upon the inspection findings, the Dam Safety Division may initiate enforcement actions, varying from a letter advising the owner to correct routine deficiencies up to issuing an order requiring immediate repairs to be performed or removing the structure due to an unsafe condition. MDE does not have the statutory authority to collect administrative or civil penalties for this program. However, MDE has statutory authority to collect criminal penalties.

SUCCESSES/CHALLENGES

The Dam Safety Division performed 228 inspections of inventory dams in FY 2017. A total of 75 "high hazard" dams out of 89 have been inspected with the remaining structures scheduled for inspection by the end of calendar year 2017. In addition, the Division inspected sites with permits to construct new dams, reinspected existing dams when problems were found during the initial inspection, and inspected SCD ponds and Natural Resources Conservation Service dams.

As shown below, 665 permits were in effect as of the end of FY 2017. This number reflects the number of inventoried dams (506) plus the number of maintenance and repair permits issued.

The Division receives many weekly requests for technical expertise regarding small embankment facilities that are not its direct responsibility. The Division hired two additional engineers in FY 2017 to address this issue. The Division also engages the soil conservation districts and local county stormwater management officials in helping with this workload. The Division will continue these efforts in the future.

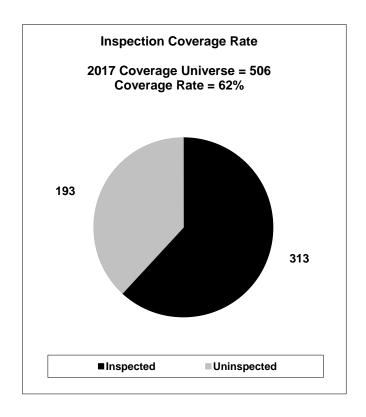
In past years, a significant compliance concern for Division is that many of Maryland's high and significant hazard dams lacked current Emergency Action Plans, which are critical for storm preparedness and public safety. In May 2017 the State enacted new legislation requiring that owners of High and Significant hazard dams must submit updated Emergency Action Plans by May 1 of each year.

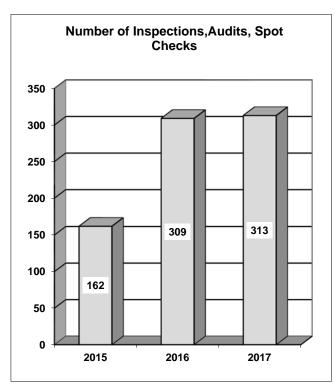
Waterway Construction – Dam Safety

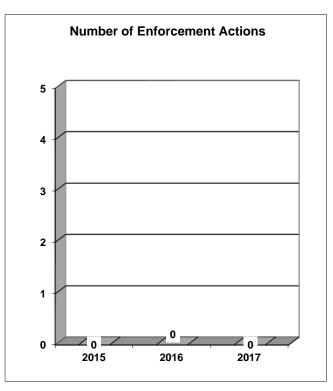
Performance Measure			
PERMITTED SITES/FACILITIES			
Number of permits/licenses issued			23
Number of permits/licenses in effect at fiscal year end			665
OTHER REGULATED SITES/FACILITIES			
Dams in operation			506
INSPECTIONS			
Number of sites inspected ("inspected" defined as at the	ie site)		313
Number of sites audited but not inspected (places whe	re MDE reviewed	d submittals but	
did not go to the site)			0
Number of sites evaluated for compliance (sum of the	two measures ab	ove, same as	
#11 on the prior charts)			313
Number of inspections, spot checks (captures number	of compliance ac	ctivities at sites)	313
Number of audits (captures number of reviews of file/s	ubmittals for com	pliance)	0
Number of inspections, audits, spot checks (sum of the	two measures a	lbove)	313
COMPLIANCE PROFILE			
Number of inspected sites/facilities with significant violations			
Percentage of inspected sites/facilities with significant violations			
Inspection coverage rate (number of sites inspected/coverage universe)*			
SIGNIFICANT VIOLATIONS			
Number of significant violations involving environmental or health impact			
Number of significant violations based on technical/preventative deficiencies			
Number of significant violations carried over awaiting d	isposition from p	revious fiscal	
year			29
Total number of significant violations (sum of the three measures above)			
DISPOSITION OF SIGNIFICANT VIOLATIONS			
Resolved			23
Ongoing			6
ENFORCEMENT ACTIONS			
Number of compliance assistance rendered			19
	Administrative	Civil/Judicial	Total
Number of show cause, remedial, corrective actions			
issued	0	0	0
Number of stop work orders 0 0			
Number of injunctions obtained 0 0			
Number of penalty and other enforcement actions 0 0			
Number of referrals to Attorney General for possible criminal action			
PENALTIES			
Amount of administrative or civil penalties obtained (\$ collected in FY)			

^{*} Coverage rate above is computed as the total number of sites inspected and dividing that by the dams in operation. See narrative for more detail about the Dam Safety Division's approach to inspection frequency.

Waterway Construction – Dam Safety







Wetlands and Waterways Program Nontidal Wetlands, Waterways, and Floodplain

PURPOSE

The goal of the Nontidal Wetlands Protection Act is to attain no net loss in nontidal wetland acreage and to strive for a net resource gain in non-tidal wetlands over present conditions. One of the mechanisms established by the Act to accomplish this goal is a comprehensive regulatory program that targets all activities that have a potential to adversely impact nontidal wetlands. These activities include the following:

- Removal, excavation, or dredging of soil or materials of any kind;
- Changing existing drainage or flood retention characteristics;
- Disturbance of the water level or water table by drainage, impoundment, or other means;
- Filling, dumping, discharging of material, driving piles, or placing obstructions;
- Grading or removal of material that would alter existing topography; and
- · Destruction or removal of plant life.

Through its permit application review process, MDE first prevents wetland loss by requiring the applicant to evaluate project designs that will avoid wetland impacts. Based on this evaluation of alternatives, if MDE finds that impacts are unavoidable, the applicant is required to utilize the project design that will minimize the wetland impacts and provide appropriate mitigation for those impacts.

Mitigation, required for all unavoidable impacts that are authorized by MDE, means that the applicant must replace lost wetland acreage, function and value. This is usually accomplished by requiring the creation of new wetlands, restoration of relic wetlands, enhancement of degraded wetlands or some acceptable combination. MDE may also accept monetary compensation if it is determined that mitigation for nontidal wetland losses is not a feasible alternative. For example, monetary compensation may be accepted if the size of the nontidal wetland loss is less than one acre and a suitable mitigation site cannot be identified within the impacted watershed. The payment is deposited into the State's Nontidal Wetlands Compensation Fund and used by the State to construct non-tidal wetlands throughout Maryland.

In addition, MDE is also responsible for addressing potential impacts to the State's non-tidal waterways. Authorization is required to conduct any activity that changes the course, current or cross-section of a nontidal stream or body of water, including the 100-year floodplain. Waterway construction activities are evaluated to ensure that they do not create flooding on upstream or downstream properties. Such activities are additionally evaluated to ensure protection of aquatic resources, including the maintenance of fish habitat and migration, from degradation.

AUTHORITY

STATE: Environment Article, Title 5, Subtitles 5 and 9; COMAR 26.17 and 26.23

PROCESS

MDE inspectors schedule routine inspections of the facilities adhering to the assigned priority. The inspection frequency is adjusted as site conditions or workload demand. Inspections are performed to verify that the projects are in accordance with the authorization. Because a site may involve nontidal wetlands, waterways and/or 100-year floodplain impacts, inspectors evaluate whether all the resultant construction impacts are in accordance with the permits. This may involve identifying or verifying a non-tidal wetland boundary and documenting findings in the inspection report. At sites where there may be 100-year floodplain impacts, it may be necessary to determine the floodplain boundary before project compliance can be determined.

MDE does not have the statutory authority to collect administrative penalties for this program.

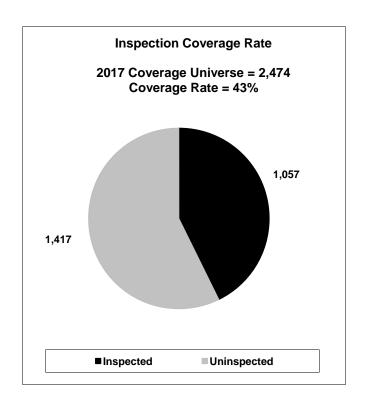
SUCCESSES/CHALLENGES

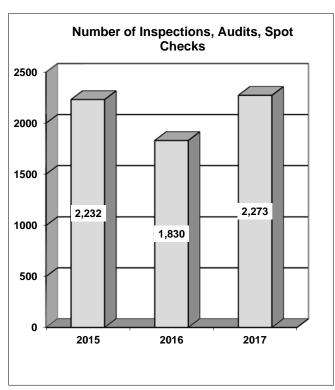
The program continues to inspect and take enforcement actions to address violations impacting nontidal wetlands and waterways. The program pursues enforcement cases involving nontidal wetlands through referrals to the Attorney General's Office, many as a result of investigation of citizen complaints.

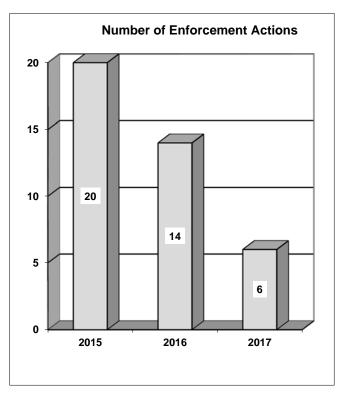
Wetlands and Waterways - Nontidal and Floodplain

Performance Measure					
PERMITTED SITES/FACILITIES			_		
Number of permits/authorizations issued			865		
Number of permits/authorizations in effect at fiscal year	ar end		2,474		
INSPECTIONS					
Number of sites inspected ("inspected" defined as at the	ne site)		1,054		
Number of sites audited but not inspected (places whe did not go to the site)	re MDE reviewed	d submittals but	0		
Number of sites evaluated for compliance (sum of the	two measures ab	ove)	1,057		
Number of inspections, spot checks (captures number	of compliance ac	ctivities at sites			
Number of audits (captures number of reviews of file/s	_		0		
Number of inspections, audits, spot checks (sum of the	two measures a	ibove)	2,273		
COMPLIANCE PROFILE		·	,		
Number of inspected sites/facilities with significant viol	ations		4		
Percentage of inspected sites/facilities with significant	violations		0%		
Inspection coverage rate (number of sites inspected/co	overage universe)	43%		
SIGNIFICANT VIOLATIONS	-				
Number of significant violations involving environmental or health impact					
Number of significant violations based on technical/preventative deficiencies					
Number of significant violations carried over awaiting disposition from previous fiscal					
year Total number of significant violations (sum of the three measures shows)					
Total number of significant violations (sum of the three measures above)					
DISPOSITION OF SIGNIFICANT VIOLATIONS					
Resolved			21		
Ongoing			42		
ENFORCEMENT ACTIONS			400		
Number of compliance assistance rendered	A dissipaint setime	O: ::!/ . : :: : : : : :	130		
Number of above course, remedial, corrective actions	Administrative	Civil/Judicial	Total		
Number of show cause, remedial, corrective actions issued 4 0					
Number of stop work orders 0 0					
Number of injunctions obtained	0	0	0		
Number of penalty and other enforcement actions 2 0			2		
Number of referrals to Attorney General for possible criminal action					
PENALTIES					
Amount of administrative or civil penalties obtained (\$ collected in FY)			\$0		

Wetlands and Waterways – Nontidal and Floodplain







Wetlands and Waterways - Tidal

PURPOSE

Tidal wetlands are open water and vegetated estuarine systems affected by the rise and fall of the tide. In 1970, the Maryland General Assembly enacted the Wetlands and Riparian Rights Act to restrict and regulate activities conducted in tidal wetlands in order to preserve and protect them.

Prior to enactment of the Wetlands and Riparian Rights Act wetlands were being destroyed throughout tidewater Maryland every year. Today, through its regulatory program, MDE strives for a net resource gain over present conditions. Tidal wetlands are managed to provide reasonable use while furnishing essential resource protection. Licenses are issued for activities conducted in State wetlands by the Maryland Board of Public Works, based on recommendations from MDE. Permits are issued directly by MDE for activities conducted in private wetlands. A license or permit must be obtained before a person dredges, fills or otherwise alters a tidal wetland.

The following projects require authorization from MDE if conducted in tidal wetlands: dredging or filling; shoreline protection projects, including marsh creation, stone revetments and bulkheads; piers; boat ramps; jetties, groins and breakwaters; cable crossings; storm drain systems; and similar structures. The regulatory process for tidal wetlands is similar to that described for nontidal wetlands and waterways. Applications are evaluated to ensure that appropriate steps are taken to first avoid, and then minimize impacts to tidal wetlands. Mitigation is required for unavoidable impacts, with the amount of mitigation based on resources impacted; type of mitigation proposed; and location of mitigation. In-kind and on-site mitigation is preferred and required wherever appropriate site conditions exist.

AUTHORITY

STATE: Environmental Article Title 16; Subtitle 2; COMAR 26.24

PROCESS

Upon issuance of a license/permit/authorization, the file is transferred to the Compliance Program where an inspection priority is assigned. The inspectors then schedule routine inspections of the facilities adhering to the assigned priority as workload allows. Facilities are not given advance notification of routine inspections. At any time during the process, the inspection frequency can be adjusted as site conditions or workload demand. Inspections typically verify that the work being performed is in accordance with the work authorized and that all license or permit conditions are in compliance.

MDE does not have the statutory authority to collect administrative penalties for this program.

SUCCESSES/CHALLENGES

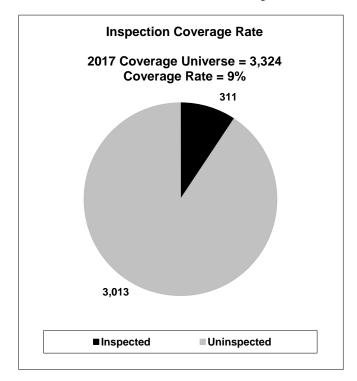
The program actively worked in close cooperation with the Attorney General's Office to resolve numerous cases involving unauthorized impacts to tidal wetlands. Many of the cases are developed as the result of citizen complaints about pier extensions, adding boat lifts or boat houses, or building or extending bulkheads.

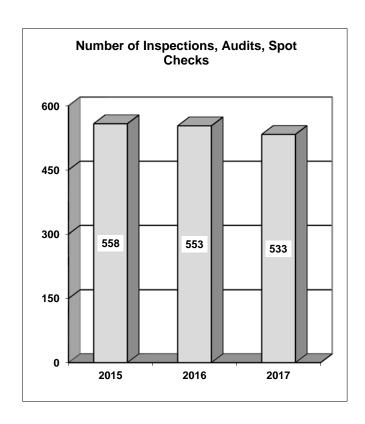
The program responds to citizen complaints in to identify the majority of tidal wetlands violations through on-site inspections. Development of improved access to regular aerial photography of tidal coastlines with sufficient staff to review the information to identify work underway that has not been approved by MDE could help identify many other sites in violation. The on-site investigation and enforcement process is impacted by the limited number of inspectors, enforcement staff, and attorneys available to devote to tidal wetlands actions, and many cases will require significant time from identification to conclusion if a court action is needed.

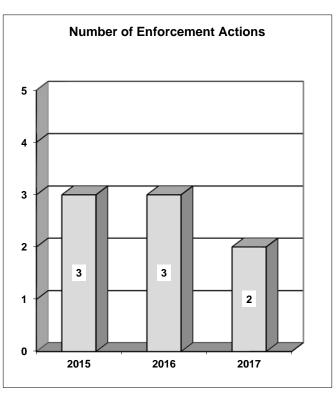
Wetlands and Waterways - Tidal

Performance Measure				
PERMITTED SITES/FACILITIES				
Number of permits/licenses issued			1,108	
Number of permits/licenses in effect at fiscal year e	end		3,324	
INSPECTIONS				
Number of sites inspected ("inspected" defined as at the site)				
Number of sites audited but not inspected (places	where MDE rev	viewed		
submittals but did not go to the site)			0	
Number of sites evaluated for compliance (sum of	the two measu	res above)	311	
Number of inspections, spot checks (captures num	ber of complia	nce activities		
at sites)	•		533	
Number of audits (captures number of reviews of fi	le/submittals fo	or compliance)	0	
Number of inspections, audits, spot checks (sum o	f the two meas	ures above)	533	
COMPLIANCE PROFILE				
Number of inspected sites/facilities with significant	violations		4	
Percentage of inspected sites/facilities with signific	ant violations		1%	
Inspection coverage rate (number of sites inspected/coverage universe)				
SIGNIFICANT VIOLATIONS	-			
Number of significant violations involving environmental or health impact				
Number of significant violations based on technical/preventative deficiencies			0	
Number of significant violations carried over awaiting disposition from previous				
fiscal year			103	
Total number of significant violations (sum of the three measures above)			106	
DISPOSITION OF SIGNIFICANT VIOLATIONS				
Resolved			38	
Ongoing			68	
ENFORCEMENT ACTIONS				
Number of compliance assistance rendered			16	
	Administrative	Civil/Judicial	Total	
Number of show cause, remedial, corrective				
actions issued	2	0	2	
Number of stop work orders	0	0	0	
Number of injunctions obtained	0	0	0	
Number of penalty and other enforcement actions 0 0				
Number of referrals to Attorney General for possible criminal action				
PENALTIES				
Amount of administrative or civil penalties obtained (\$ collected in FY)				

Wetlands and Waterways - Tidal







This page intentionally left blank.

OFFICE OF BUDGET AND INFRASTRUCTURE FINANCING

Water Supply and Sewerage Construction

PURPOSE

Adequate water and sewer infrastructure is essential to public health and water quality protection. Water and sewerage construction permits help ensure that projects for water and sewerage are designed and constructed in accordance with sound engineering principles and comply with the State design guidelines to protect water quality and public health. These permits are required before installing, extending or modifying community water supply and/or sewerage systems including treatment plants, pumping stations and major water mains and sanitary sewers greater than 15 inches in diameter. These permits also help to ensure compliance with local comprehensive land use and water and sewerage plans and are supportive of community revitalization and land redevelopment.

AUTHORITY

STATE: Environment Article, Title 9, Subtitle 2, COMAR 26.03.12

PROCESS

<u>Pre-approval</u>: The applicant must show that the proposed water or sewerage facility is included in the current county water and sewerage plans, has a valid NPDES discharge permit (if applicable), and will be operated either publicly or privately under a financial management plan.

<u>Post-approval:</u> The project must be constructed in accordance with the approved plans and specifications. Staff engineers perform inspections to verify the facility is constructed to the approved design and/or the permittee submits "as built" plans or certification that the project was built in accordance with original plans as approved by MDE. Other approvals associated with the construction (i.e. sediment control, wetlands, etc.) are inspected under those media and by those inspectors. This program does not have authority to pursue traditional enforcement actions. For projects where MDE is providing funding, construction violations would necessitate the return of state funds by the local jurisdiction. If a construction violation were to go unnoticed, the eventual result would be the failure of the facility to meet its discharge permit requirements or other performance requirements. At that time, traditional enforcement tools available under the discharge permit program would be utilized.

There is no correlation between the number of permits issued and the number of sites inspected because inspections are performed only at active construction sites for projects being financed by MDE. Once construction has begun, these funded projects are inspected on a routine basis through completion.

SUCCESSES/CHALLENGES

MDE monitors all projects for which State financial assistance is being provided. Accordingly, the annual number of inspections will vary as the number of financed projects initiate and complete construction. The program is on target with its goals.

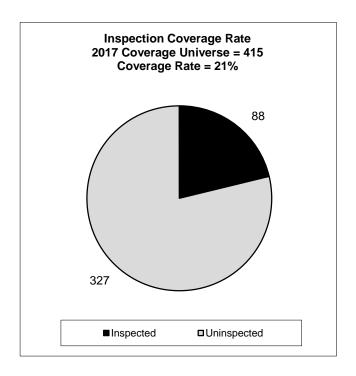
This page intentionally left blank.

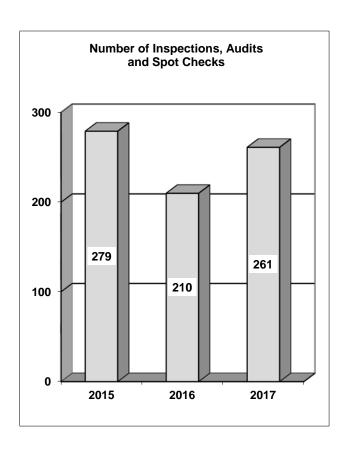
Water Supply and Sewerage Construction

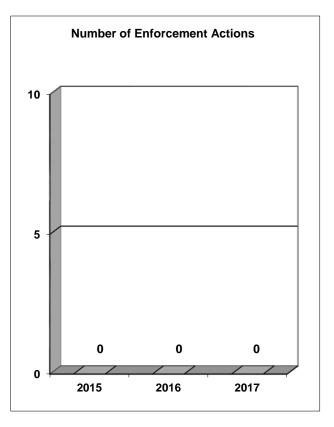
Performance Measure			
PERMITTED SITES/FACILITIES			
Number of permits/licenses issued			
Number of permits/licenses in effect at fiscal year end			415
INSPECTIO	NS		
Number of sites inspected ("inspected" defined as at the			88
Number of sites audited but not inspected (places whe	re MDE reviewed	d submittals	
but did not go to the site)			
Number of sites evaluated for compliance (sum of the			88
Number of inspections, spot checks (captures number	of compliance ad	ctivities at	
sites)			261
Number of audits (captures number of reviews of file/s			0
Number of inspections, audits, spot checks (sum of the	two measures a	above)	261
COMPLIANCE PROFILE			
Number of inspected sites/facilities with significant violations	ations		0
% of inspected sites/facilities with significant violations			0%
Inspection coverage rate (number of sites inspected/coverage universe)			21%
SIGNIFICANT VIO			
Number of significant violations involving environmental or health impact			0
Number of significant violations based on technical/preventative deficiencies			0
Number of significant violations carried over awaiting disposition from previous fiscal			
year			0
Total number of significant violations (sum of the three measures above)			0
DISPOSITION OF SIGNIFICA	ANT VIOLATIC	NS	
Resolved			0
Ongoing			0
ENFORCEMENT ACTIONS*			
Number of compliance assistance rendered	.		0
	Administrative	Civil/Judicial	Total
Number of show cause, remedial, corrective actions	_		
issued	0	0	0
Number of stop work orders 0 0			0
Number of injunctions obtained 0 0			
Number of penalty and other enforcement actions	0	0	0
Number of referrals to Attorney General for possible criminal action			
PENALTIES			
Amount of administrative or civil penalties obtained (\$ collected in FY)			\$0

^{*} Program does not have direct legal authority to pursue traditional enforcement actions for violations. It may require the return of State funding if significant problems arise. MDE may indirectly use its general water pollution authority if a constructed facility violates the law.

Water Supply and Sewerage Construction







This page intentionally left blank.

OFFICE OF THE ATTORNEY GENERAL ENVIRONMENTAL CRIMES UNIT

Environmental Crimes Unit Executive Summary

The Environmental Crimes Unit (ECU) of the Criminal Division of the Maryland Attorney General's Office investigates and prosecutes environmental crimes throughout Maryland. During FY 2017, ECU handled eighty-seven in-coming inquiries, case-referrals, complaints, and/or requests. Of that total, ECU opened fifty-three criminal investigations. Of the fifty-three investigations, fourteen were the result of referrals from the Maryland Department of the Environment (MDE). Of the fifty-three investigations, twenty-eight were closed at the conclusion of investigation or prosecution, and twenty-five investigations remained open or pending at the close of the 2017 fiscal year. Criminal charges were filed by ECU in eleven cases. Six prosecutions were completed in the state courts during the fiscal year, resulting in ordered jail terms totaling two years, probation terms totaling eight years and criminal fines, restitutions and costs totaling \$40,137.50. Courts additionally ordered community service, restitution and other penalties. The matters investigated and reviewed without opening a full-scale criminal investigation were the result of insufficient information available to justify a full-scale investigation; matters readily resolved; or matters sent to another, more appropriate agency to handle.

Environmental Crimes Unit

PURPOSE

The Environmental Crimes Unit of the Maryland Office of the Attorney General is responsible for the coordination, investigation and prosecution of criminal environmental violations and other associated criminal charges throughout the State of Maryland. Typical environmental cases involve the illegal discharge of pollutants into the waters of the State, the illegal accumulation, storage or disposal of hazardous waste, open dumping, accumulation or disposal of solid waste, violations of natural resource laws, and frauds associated with Maryland's lead paint laws.

Various factors are considered when making the determination whether to pursue criminal enforcement for violations of Maryland's environmental laws. These considerations include: (1) whether there is significant environmental harm and/or long term effects on the public health; (2) whether there is evidence of intentionally deceptive, misleading or fraudulent misconduct; (3) whether the violator was operating outside the regulatory scheme; (4) whether the violations are repetitive; (5) whether the violation(s) were part of an isolated incident or instead a pattern of continuing conduct; and (6) whether the violator(s) has either a prior criminal record or a history of civil/regulatory enforcement action.

In Fiscal Year 2017, the Unit consisted of two Assistant Attorney Generals and two criminal investigators with specialized training and experience in the investigation and prosecution of environmental crimes. Additionally, the Unit coordinates with the U.S. Environmental Protection Agency, the Maryland Department of the Environment, the Maryland Department of Natural Resources and other local, state and federal agencies to prosecute the most significant and egregious criminal violations of Maryland's environmental laws.

AUTHORITY

The General Assembly, through the *Environment Article*, provides the Attorney General exclusive or concurrent authority to prosecute criminal violations stemming from investigations involving water pollution, air pollution and waste. Likewise, the *Natural Resources Article* provides authority for ECU to prosecute certain natural resource cases. Furthermore, the Attorney General's office is granted authority pursuant to Article V, Section 3 of the Constitution of Maryland to investigate and prosecute certain specified crimes as directed by the Governor. Historically the Governor has included authority to investigate and prosecute violations of Maryland's Litter Control Law (§10-110 of the *Criminal Law Article*), and other broadly defined related offenses. The Unit seeks the Governor's authorization to investigate and prosecute other violations not within the *Environment Article* on either a case-by-case basis, or based on specific areas of concern.

PROCESS

The Environmental Crimes Unit receives complaints or allegations of possible criminal activity from multiple sources, including citizen complaints, other governmental and law enforcement agencies, MDE Administrations, or as a result of ECU investigation initiatives. Complaints are initially reviewed by an ECU prosecutor and investigator to determine the appropriateness and available resources for a full investigation. Cases deemed potentially suitable for prosecution are then subjected to a full investigation for the purpose of gathering sufficient evidence to accurately assess whether to file criminal charges. If ECU prosecutors file criminal informations or seek indictments returned by grand juries, the cases are handled by the Unit throughout the trial, subsequent violations of probation and any possible appeals. In FY 2017 ECU handled 6 violations of probation and one on-going appeal of a post-conviction.

MDE REFERRALS

In FY 2017, as a result of MDE referrals, ECU opened 14 new in-depth criminal cases, and filed charges in four cases generated from MDE referrals. Three prosecutions were completed during the fiscal year from cases referred by MDE.

SUCCESSES/CHALLENGES

A continuing challenge is to improve attorney and investigative resources for better effectiveness. It is only through complete and full investigation that criminal cases can be properly assessed and charges filed. The Unit's statewide responsibilities are currently carried out with a smaller staff than in the past, with a total number of five at the end of the fiscal year. This includes two investigators and two prosecutors, all of whom are directly involved in the criminal investigation and enforcement work conducted by ECU. Various outside police agencies which previously had officers assigned to ECU, have removed all staff out of ECU as a result of budget constraints. At this time, there are currently no sworn law enforcement personnel with statewide authority assigned to this Unit. At points in the past there were as many as seven sworn law enforcement officers assigned to the unit for investigation. Since FY 1999, ECU has had no sworn law enforcement officers assigned to the Unit. The lack of sworn police officers assigned to the division limits the actions which ECU can pursue. Additionally, investigations are further slowed with a reduced number of attorneys available to provide investigatory input, review evidence, make charging determinations and pursue prosecutions of each case.

Restoration to higher staffing levels will allow ECU to be more proactive in the pursuit of businesses and individuals who commit environmental crimes, and would allow for more cases to be pursued. These types of cases can be complex and involved, especially in a proactive form, and without full staffing, results will be hampered.

CHART 1 shows the number of investigations conducted by ECU during FY 2017 and the source of the complaints leading to the investigations.

	FY '17 – INVESTIGATIONS OPENED				
	SOURCE OF INVESTIGATIONS COMPLAINTS OPENED				
- NA	ARA	1			
M	LMA	13			
E	WSA	0			
	ERD	0			
	MDE TOTAL 14				
OTHER SOURCES		39			
_	TOTAL 53				

The MDE administrations, ARA, LMA, and WSA, have traditional enforcement programs. The Emergency Response Division responds to environmental emergencies and they may be caused by criminal activities.

CHART 2 shows the number of cases prosecuted by ECU during FY 2017. The chart distinguishes between the number of cases where prosecution was initiated during FY 2017 and the number of cases concluded during FY 2017. In prosecuting criminal cases, it is not uncommon for charges in a case to be filed during one fiscal year and concluded during a subsequent fiscal year. Charges may also be formally filed in a different fiscal year than when the investigation was opened by ECU.

	FY '17 – PR0SECUTIONS				
	SOURCE OF NO. OF NO. OF CASES COMPLAINTS CASES FILED CONCLUDED				
	ARA	0	0		
M	LMA	4	3		
D	WSA	0	0		
E	ERD	0	0		
	OS	0	0		
	MDE TOTAL 4 3				
OTI	HER SOURCES	7	3		
	TOTAL	11	6		

CHART 3 The Report of Enforcement Activities mandated by §1-301(d) of the Environment Article requires reporting of information for criminal cases prosecuted under specified subtitles of the Environment Article. The chart reflects all ECU activity for the fiscal year.

FY '17 – YEARLY TOTALS	ENVIRONMEN	T ARTICLE (EN)	CRIMINAL LAW (CL)	NATURAL RESOURCES (NR)	JRCES R) TOTAL
	Title 1	Title 9	Title 10	NR 4	
	Subtitle 3	Subtitle 3	Subtitle 11	Subtitle 10	
* Number of Convictions Obtained	1	1	1	1	4
Imprisonment Time Ordered (Years)	0	0	1	1	2
Imprisonment Time To Be Served	0	0	0	0	0
Probation Ordered (Years)	2	3	18 mos	18 mos	8
Community Service Ordered (Hours)	40	0	0	40	80
Criminal Fines, Restitution & Costs Ordered	20,057.50	10,000	10,057.50	22.50	40,137.50
Criminal Fines, Restitution & Costs to be Paid	5,000	2,500	1,000	0	8,500

^{*} Note – A single case may involve charges from any number of the various titles.

Environment Article (EN)

Title 1 – Enforcement

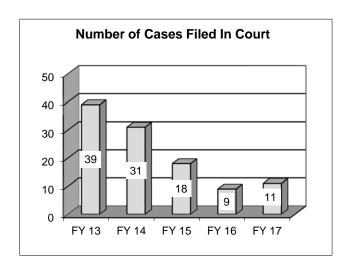
Criminal Law Article (CL)
Title 10 – Crimes against public health.

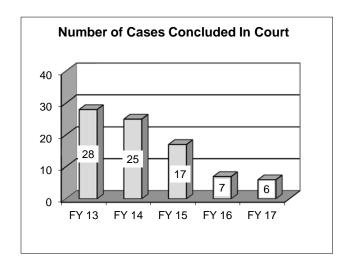
Natural Resources Article (NR)

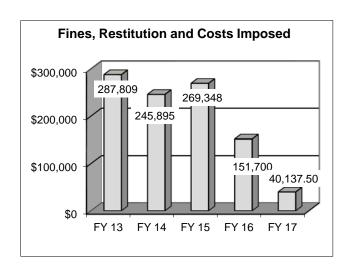
Title 9 - Water, Ice, and Sanitary Facilities

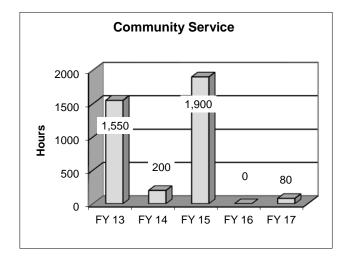
Title 4 - Fish and Fisheries

Environmental Crimes Unit







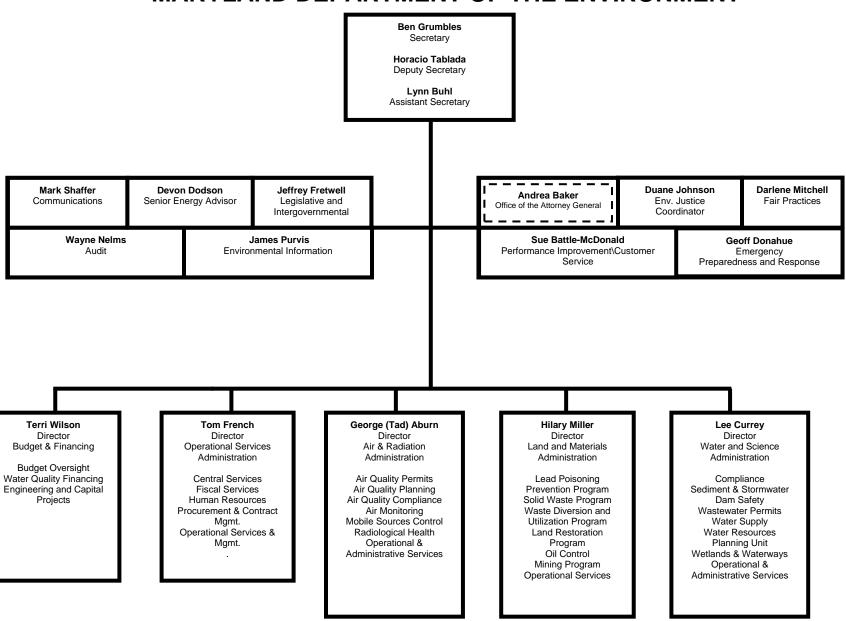


This page intentionally left blank.

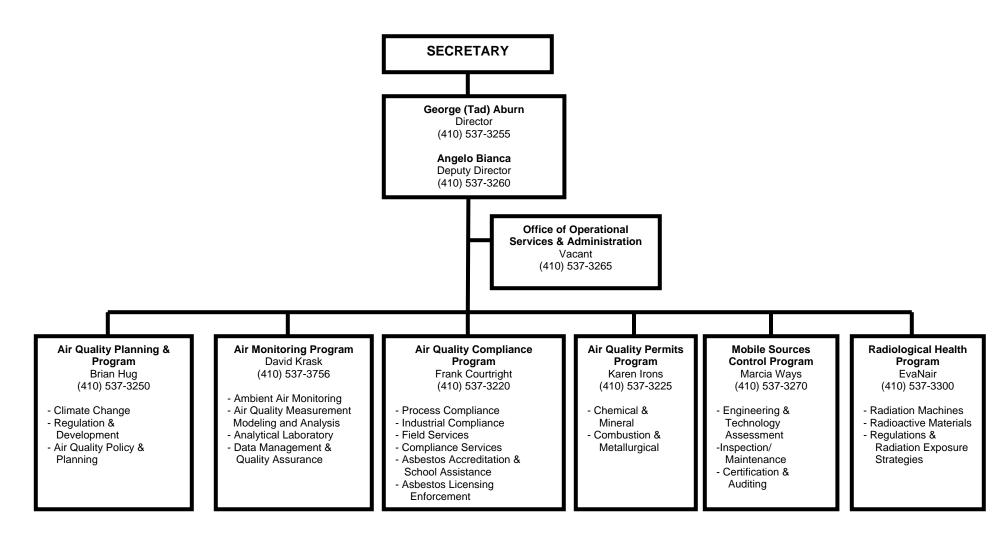
SECTION THREE APPENDICES

APPENDIX A MDE Organization

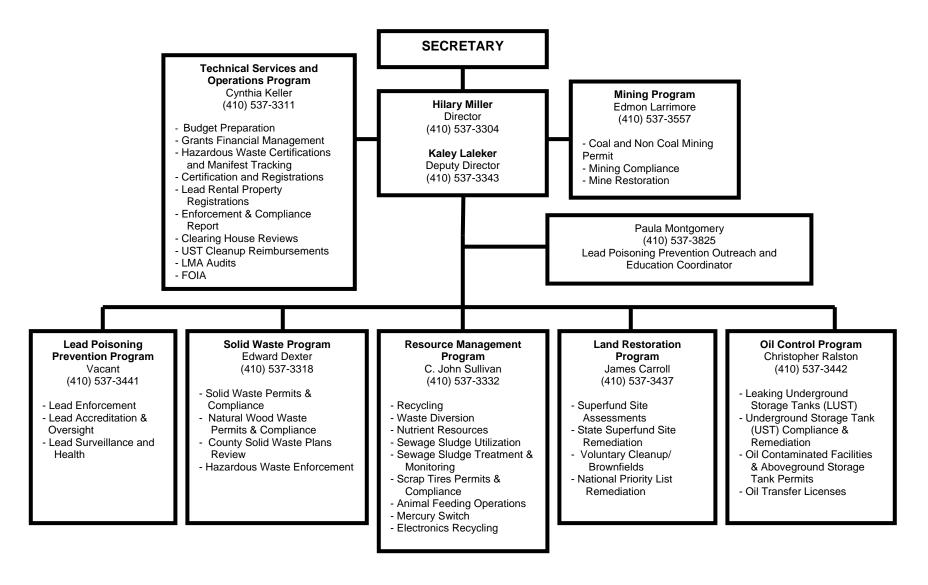
MARYLAND DEPARTMENT OF THE ENVIRONMENT



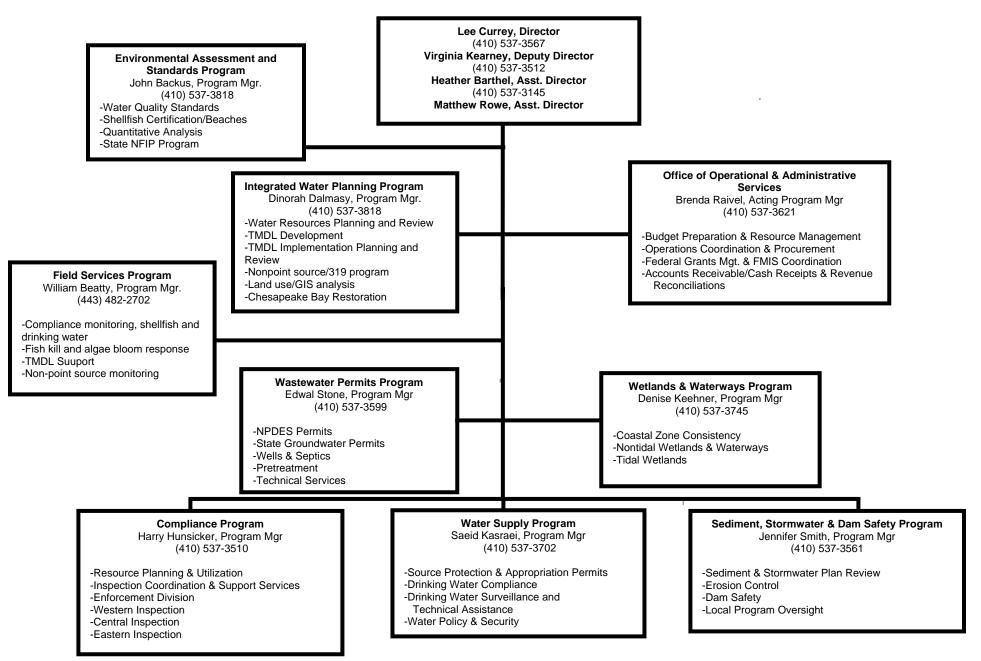
Air and Radiation Administration



Land and Materials Administration



Water and Science Administration



APPENDIX B List of Enforcement Areas Included In This Report

ENFORCEMENT AREAS INCLUDED IN ANNUAL ENFORCEMENT AND COMPLIANCE REPORT

- 1. Ambient Air Quality Control
 - a. High-Impact Facilities
 - b. Low-Impact Facilities
- 2. Air Quality Complaints
- 3. Asbestos
- 4. Radiological Health Program
 - a. Radiation Machines Program
 - b. Radioactive Materials Licensing and Compliance
- 5. Environmental Restoration and Redevelopment
- 6. Hazardous Waste
- 7. Lead Poisoning Prevention
- 8. Oil Aboveground Facilities
- 9. Oil Pollution Remediation Activities
- 10. Oil Underground Storage Tank Systems
- 11. Refuse Disposal
- 12. Scrap Tires
- 13. Sewage Sludge Utilization
- 14. Animal Feeding Operations
- 15. Natural Wood Waste Recycling
- 16. Mining Coal
- 17. Mining Non-Coal
- 18. Oil and Gas Exploration and Production
- 19. Electronics Recycling
- 20. Discharges Groundwater (Municipal and Industrial)
- 21. Discharges Surface Water (Municipal and Industrial) State and NPDES Permits
- 22. Discharges Pretreatment (Industrial)
- 23. Stormwater Management and Erosion and Sediment Control for Construction Activity
- 24. Water Supply Program Community and Non-transient Non-community Water Systems
- 25. Water Supply Program Transient Non-community Water Systems
- 26. Water Supply Program Laboratory Certification
- 27. Water Supply Program Water Appropriation and Use
- 28. Waterway Construction Dam Safety
- 29. Wetlands and Waterways Non-tidal and Floodplain
- 30. Wetlands Tidal
- 31. Water Supply and Sewerage Construction
- 32. Environmental Crimes Unit

APPENDIX C Environment Article Section 1-301(d)

§1-301(d) Report on Enforcement Activities.

- (1) (i) On or before October 1 of each year, the Secretary, in consultation with the Attorney General, shall submit to the Legislative Policy Committee, in accordance with §2-1246 of the State Government Article, a report on enforcement activities conducted by the Department during the previous fiscal year.
 - (ii) The report shall:
- 1. Include the information required under this subsection and any additional information concerning environmental enforcement that the Secretary decides to provide;
- 2. Be available to the public as soon as it is forwarded to the Legislative Policy Committee;
- 3. Include information on the total number of permits and licenses issued by or filed with the Department at any time and still in effect as of the last date of the fiscal year immediately preceding the date on which the report is filed;
- 4. Include information concerning specific enforcement actions taken with respect to the permits and licenses during the immediately preceding fiscal year; and
- 5. Include information on the type and number of contacts or consultations with businesses concerning compliance with State environmental laws.
- (iii) The information required in the report under paragraph (3) of this subsection shall be organized according to each program specified.
- (2) The report shall state the total amount of money as a result of enforcement actions, as of the end of the immediately preceding fiscal year:
 - (i) Deposited in the Maryland Clean Air Fund;
- (ii) Deposited in the Maryland Oil Disaster Containment, Clean-up and Contingency Fund;
 - (iii) Deposited in the Nontidal Wetland Compensation Fund;
 - (iv) Deposited in the Maryland Hazardous Substance Control Fund;
- (v) Recovered by the Department from responsible parties in accordance with §7-221 of this article;
 - (vi) Deposited in the Sewage Sludge Utilization Fund; and
 - (vii) Deposited in the Maryland Clean Water Fund.
- (3)(i) The report shall include the information specified in subparagraphs (ii), (iii), (iv), and (v) of this paragraph for each of the following programs in the Department:
 - 1. Ambient air quality control under Title 2, Subtitle 4 of this article;
 - 2. Oil pollution under Title 4, Subtitle 4 of this article;
 - 3. Nontidal wetlands under Title 5, Subtitle 9 of this article;
 - 4. Asbestos under Title 6, Subtitle 4 of this article;
 - 5. Lead paint under Title 6, Subtitle 8 of this article;
- 6. Controlled hazardous substances under Title 7, Subtitle 2 of this article:
- 7. Water supply, sewerage systems, and refuse disposal systems under Title 9, Subtitle 2 of this article:
 - 8. Water discharges under Title 9, Subtitle 3 of this article;
 - 9. Drinking water under Title 9, Subtitle 4 of this article; and

- 10. Wetlands under Title 16, Subtitle 2 of this article.
- (ii) For each of the programs set forth in subparagraph (i) of this paragraph, the Department shall provide the total number or amount of:
- 1. Final permits or licenses issued to a person or facility, as appropriate, and not surrendered, suspended or revoked;
 - 2. Inspections, audits, or spot checks performed at facilities permitted;
 - 3. Injunctions obtained;
 - 4. Show cause, remedial, and corrective action orders issued;
 - 5. Stop work orders;
 - 6. Administrative or civil penalties obtained;
- 7. Criminal actions charged, convictions obtained, imprisonment time ordered, and criminal fines received; and
- 8. Any other actions taken by the Department to enforce the requirements of the applicable environmental program, including:
- A. Notices of the removal or encapsulation of asbestos under §6-414.1 of this article; and
- B. Actions enforcing user charges against industrial users under §9-341 of this article.
- (iii) In addition to the information required in subparagraph (ii) of this paragraph, for the Lead Paint Program under Title 6, Subtitle 8 of this article, the report shall include the total number or amount of:
 - 1. Affected properties registered; and
- 2. Inspectors or other persons accredited by the Department, for whom accreditation has not been surrendered, suspended, or revoked.
- (iv) In addition to the information required in subparagraph (ii) of this paragraph, for the Controlled Hazardous Substances Program under Title 7, Subtitle 2 of this article, the report shall include the following lists, updated to reflect the most recent information available for the immediately preceding fiscal year:
- 1. Possible controlled hazardous substance sites compiled in accordance with §7-223 (a) of this article.
- 2. Proposed sites listed in accordance with §7-223 (c) of this article at which the Department intends to conduct preliminary site assessments; and
- 3. Hazardous waste sites in the disposal site registry compiled in accordance with §7-223 (f) of this article:
- (v) In addition to the information required in subparagraph (ii) of this paragraph, for the Drinking Water Program, the report shall include the total number of:
- 1. Actions to prevent public water system contamination or to respond to a Safe Drinking Water Act emergency under §§9-405 and 9-406 of this article; and
 - 2. Notices given to the public by public water systems under §9-410 of this article.

APPENDIX D MDE Penalty Policy

MDE's Approach to Determining the Appropriate Response to Violations

MDE is committed to a consistent, timely and appropriate compliance assurance program, which is protective of the public health and the environment while creating a credible deterrent against future violations. It is MDE's policy to assess fair and equitable penalties in keeping with the factors specified by the governing statute, and commensurate with the nature of the violations. The statutory factors that MDE must consider in assessing administrative penalties are:

- 1. The *willfulness of the violation*, the extent to which the existence of the violation was known to but uncorrected by the violator, and the extent to which the violator exercised reasonable care:
- 2. Any **actual harm to the environment or to human health**, including injury to or impairment of the air, waters, or natural resources of this State;
- 3. The **cost of cleanup and the cost of restoration** of the natural resource;
- 4. The *nature and degree of injury to or interference* with general welfare, health, and property;
- 5. The extent to which the *location of the violation*, including the location near waters of this State or areas of human population, creates the potential for harm to the environment or to human health and safety;
- 6. The *available technology* and economic reasonableness of controlling, reducing, or eliminating the violation;
- 7. The degree of *hazard posed by the particular pollutant* or pollutants involved;
- 8. The extent to which the current violation is part of a *recurrent pattern* of the same or similar type of violation committed by the violator.

MDE will consider each of the specific factors on a case-by-case basis. While all factors set forth in the statute will be considered, it is not necessary for all of the factors to be applicable before the maximum penalty may be assessed. A single factor may warrant the imposition of the maximum penalty. Furthermore, all factors, even if applicable in a given case, are not necessarily of equal weight in MDE's determination of a reasonable penalty.

APPENDIX E Environmental Audit Guidance (Revised 5/15/2006)

he Maryland Department of the Environment (MDE) recognizes the benefit from regulated entities that routinely evaluate their internal work processes for compliance with federal and State environmental requirements. Equally as important as identifying violations is the reporting of such violations to MDE for proper and complete remediation and abatement. MDE encourages self-auditing and compliance management as effective environmental management techniques. MDE may use its enforcement discretion in evaluating penalties for regulated entities that disclose violations of environmental laws or regulations as provided herein.

This guidance is not intended nor should it be construed to be a regulation as defined in Section 10-101, State Government Article. It sets forth criteria and guidelines for use by MDE staff in resolution of enforcement cases, and does not confer any legal rights upon any person.

Definitions

"Department" means the Maryland Department of the Environment.

"Environmental Audit" and "Compliance Management System" have the definitions used in the Environmental Protection Agency's "Incentives for Self-Policing: Discovery, Disclosure, Correction and Prevention of Violations," Final Policy Statement effective May 11, 2000:

"Environmental Audit" is a systematic, documented, periodic and objective review by regulated entities of facility operations and practices related to meeting environmental requirements.

"Compliance Management System" encompasses the regulated entity's documented systematic efforts, appropriate to the size and nature of its business, to prevent, detect, and correct violations through various procedures, policies, mechanisms, and efforts.

"Environmental Requirement" means a requirement in (1) a state or federal law or regulation enforced by the Department, a rule adopted by the Department, a permit or order issued by the Department, or (2) an ordinance or other legally binding requirement of a local government unit under authority granted by state law relating to environmental protection.

"Regulated Entity" means a corporation, partnership, individual, municipality, governmental unit, or any other legal entity regulated under federal, state, or local environmental laws or regulations.

Statement of Guidance

- A. The Department may reduce a civil or administrative penalty for violations of environmental requirements that are voluntarily disclosed following an environmental audit or as a result of compliance management if:
 - 1. The regulated entity discloses the violation to the Department in writing within 21 days after the violation is discovered, or within a shorter time limit, if required by statute or regulation;
 - The regulated entity promptly initiates action to correct or eliminate the violation and all public or environmental harm caused by the violation. If the violation cannot be fully corrected within 60 days, the regulated entity shall submit a compliance plan to the Department within 60 days for review. The regulated entity shall maintain compliance with the plan as approved by the Department;
 - 3. The regulated entity provides the Department with a plan that includes steps to prevent recurrence of the violation; and
 - 4. The regulated entity fully cooperates with the Department regarding investigation of the disclosed violation.
- B. The relief outlined in Section A is not available if the Department determines that:
 - 1. The violation was discovered through a legally mandated monitoring or sampling requirement prescribed by statute, regulation, permit, judicial or administrative order, or consent agreement. The violation must be discovered voluntarily and not as a result of an environmental requirement;
 - 2. The Department or a third party discovered the violation prior to disclosure by the regulated entity to the Department, or the regulated entity made the disclosure after commencement of a federal, State, or local agency inspection, investigation, or request for information;
 - 3. The violation was committed willfully, wantonly, intentionally, knowingly, or with gross negligence by the regulated entity;
 - 4. The regulated entity did not promptly initiate or diligently act to correct or eliminate the violation:
 - 5. The violation made imminent or caused significant environmental harm or had a significant effect upon public health;

- 6. The same or a related violation has occurred within the past three years or the violation is part of a pattern of recurrent violations by the regulated entity. For purposes of this section, violation includes any violation of a federal, State or local environmental law or regulation identified in a judicial or administrative order, consent agreement, order or decree, complaint, or notice of violation, conviction or plea agreement; or
- 7. The disclosure is made for a fraudulent purpose.
- C. This guidance is not intended for use under circumstances in which the violation(s) at issue would result in the regulated entity gaining an economic advantage over its competitors.
- D. This guidance does not affect individual liability for criminal misconduct.
- E. This guidance does not apply to liability under a judicial or administrative order, consent agreement, order or decree, complaint, notice of violation, conviction or plea agreement.
- F. Relief under this guidance shall not be available if the Department receives formal notification from the delegating federal agency of that agency's intention to propose rescission of the Department's authority over the applicable federal environmental program.

Original signed by Secretary Philbrick
Kendl P. Philbrick
Secretary, Maryland Department of the Environment

May 15, 2006 Date

APPENDIX F Supplemental Environmental Projects

A Supplemental Environmental Project (SEP) is an enforcement tool that augments traditional penalty actions. They are important because the projects provide direct environmental benefits to communities beyond those achieved by facilities returning to compliance. The Air and Radiation Administration, the Land and Materials Administration and the Water and Science Administration all made use of SEPs during FY 2016 totaling \$1,019,000. The administrations issued three SEPs during FY 2017. Details about each administration's SEPs are on the following pages.

Administration	Number of SEPs		Total Value of SEPs	
	2016	2017	2016	2017
Air and Radiation Administration				
	0	1	0	\$15,000
Land and Materials Administration	3	1	\$964,000	\$4,000
Water and Science Administration	3	1	\$1,358,000	\$1,000,000
TOTALS	6	3	\$2,322,000	\$1,019,000

Air and Radiation Administration SEPs, FY 2017

Total SEPs: 1

Total Value: \$15,000

Lifoam Industries - Consent Order signed in October 2016 with penalty & SEP (\$15,000 project) for Electric Vehicle (EV) Charging Stations

Land and Materials Administration SEPs, FY 2017

Total SEPs: 1

Total Value: \$4,000

The Land and Materials Administration issued one SEP in FY 2017 for a lead enforcement case. The SEP required the property owner to replace all windows in their affected rental unit containing lead based paint. The following table lists the individual SEP.

Program	Case #	Property Owner	Description	SEP Value
Lead	16-30-21081	Kim Jensen	1 - SEP, Units Requiring Window Replacement	\$4,000

Water and Science Administration SEPs, FY 2017

Total SEPs: 1

Total Cost: \$1,000,000

NRG Chalk Point – The SEP consists of three projects: oyster restoration in the Potomac River, restoration of Hance Pond, and the installation of a pervious parking lot for the Town of Eagle Harbor.

This page intentionally left blank.

APPENDIX G Brownfield Master Inventory List – Active Sites

Allegany County

BMI#: MD1766

Artmor Plastics Corporation Site Alias: Allegany Instrument

Location: 1000 Wills Mountain

Road, Cumberland

BMI#: MD1008

Brock Steel Company And Larry Brock DBA Brock Equipment Co. Site Alias: Queen City Metals &

Recycling

Location: 220 West King Street,

Cumberland

BMI#: MD0003 Cabin Run Landfill

Site Alias:

Location: Cabin Run Road,

Frostburg

BMI#: MD0031

Celanese Fibers Co. - Amcelle

Plant

Site Alias: Celanese Amcelle; Celanese Site Fire Training Center; Celanese Fibers Co.; Celanese Amcelle Landfill Location: Route 220 South - 5 miles west of Cumberland,

Cumberland

BMI#: MD1174 Country House LLC

Site Alias:

Location: 15 Cumberland Street,

Cumberland

BMI#: MD1206

CSX Former Bolt and Forge Site

Site Alias: Rolling Mill Location: Williams Street and Maryland Avenue, Cumberland

BMI#: MD1902 CSXT Locomotive Shop

Cumberland Site Alias:

Location: 16 East Offut Street,

Cumberland

BMI#: MD0628 **Deluxe Cleaners** Site Alias:

Location: 32 West Mechanic

Street, Frostburg

BMI#: MD1020

Footer's Dye Works (Canal Place)

Site Alias:

Location: 27 Howard Street,

Cumberland

BMI#: MD1272

Former Sacred Heart Hospital

Site Alias:

Location: 215 Decatur Street,

Cumberland

BMI#: MD0197

Frostburg Gas & Light Company

Site Alias:

Location: 75 South Grant Street,

BMI#: MD0824

Corporation

Baltimore

BMI#: MD1588

Shopping Center

BMI#: MD0362

BMI#: MD0811

BMI#: MD1755

BMI#: MD1871

Glen Burnie

Site Alias:

BMI#: MD0107

BMI#: MD0006

Landfill - BFI

BMI#: MD1079

BMI#: MD1492

Road, Annapolis

BWI Airport

Site Alias:

Burnie

Bausum Property

Site Alias:

Site Alias:

Annapolis

Center

Odenton

B&O Railroad Landfill

7603 Energy Parkway

Site Alias: Brandon Woods

Business Park: Commerce

Location: 7603 Energy Parkway,

8531-8541 Fort Smallwood Road

Site Alias: Rock Creek Village

Shopping Center; Rock Creek

Location: 8531-8541 Fort

Smallwood Road, Pasadena

Location: Kembo Road and Fort

Smallwood Road, Baltimore

Location: 2654 Riva Road,

Bill's North Odenton Shopping

Site Alias: 1692 Annapolis Road

Location: 1692 Annapolis Road,

Brandon Woods Phase III

Woods Business Park

Site Alias: Part of Brandon

Browning Ferris Industries -

P.O. Box 8643, Linthicum

Browning Ferris Industries -

Site Alias: BFI - Solley Rd (MD-

Location: 7890 Solley Road, Glen

043 & MD-008); Solley Road

Location: Aviation Boulevard.

BWI Airport, Baltimore

Cape St. Claire Shell #29

Solley Road Landfill - BFI

Elkridge Landing Road

Location: 7599 Perryman Court,

Location: Elkridge Landing Road;

Frostburg

BMI#: MD0969 Highway Petroleum Inc

Site Alias:

Location: 1002 Virginia Avenue,

Cumberland

BMI#: MD0004 Hoffman Landfill Site Alias:

Location: Frostburg Industrial Park, Route 236; Route 36 Hoffman Village, Frostburg

BMI#: MD0410

Kelly Springfield Tire Co.

Site Alias:

Location: 800 Kelly Road,

Cumberland

BMI#: MD0042

Koppers Company - Old Town Site Alias: Charles Walters Site Location: Ruby Road, Old Town

BMI#: MD0084 Limestone Road Site

Site Alias: Cumberland Cement & Supply; Diggs Sanitation Location: Limestone Road off

Route 51, Cumberland

BMI#: MD0139

Old Cumberland City/County

Dump Site Alias:

Location: Limestone Road,

Cumberland

BMI#: MD0005 Vale Summit Landfill I Site Alias: Allegany Coal and

Land Company

Location: Haul Road: 0.25 miles from intersection with Route 36,

Frostburg

Anne Arundel County

BMI#: MD1676 1719 Elkridge Drive

Site Alias:

Location: 1719 Elkridge Drive,

Edgewater

BMI#: MD1761 1800 Block West Street Site Alias: West Street PCE

Investigation

Location: 1800 Block of West

Street, Annapolis

BMI#: MD1723

41 & 43 Spa Road and 285 West

Road

Site Alias: Duckett and Hottel: Spa West LP; Crown Central Petroleum, G&M Imports, R&R Auto Sales, Bay Auto Sales, Arundel Laundry & Cleane Location: 41 & 43 Spa Road and

285 West Street, Annapolis

BMI#: MD1769

Site Alias:

Cedar Hill - Land Area D Site Alias: James Lee Margie B. Lee; Glen Abbey II LLC, Glen

Location: 1318 Cape St. Claire

Abbey, LLC, Daniel Vaughn,

Jesse Blanton, Charles Hamlen,

Location: 325, 339, 345 Cedar Hill Lane and an unspecified address on Cedar Hill Lane,

Baltimore

BMI#: MD0966 Cedar Hill - Land Area A Site Alias: Snow Hill Lane Site

Phase IV

Location: Parcel 60, northeast of interchange of Route 2 and I-695,

Brooklyn

BMI#: MD1768 Cedar Hill - Land Area B Site Alias: includes Snow Hill Lane, Phase I (MD-0934) and Snow Hill Lane, Phase II (MD-1396); Glen Abbey Property; also

located in zip cod

Location: Snow Hill Lane (Parcel 34) and Arundel Corporation Road (Parcel 43), Glen Burnie

BMI#: MD1418 Cedar Hill - Land Area C Site Alias: Previously known as

Parcel 247

Location: 1600 Aspen Street,

Baltimore

BMI#: MD0800 Centre at Wayson's Corner

Site Alias:

Location: 5481 Southern Maryland Boulevard, Lothian

BMI#: MD1657 Condorde Circle Phase II Development, Lot 6B Site Alias:

Location: Airport Square Technology Park, Linthicum

Heights

BMI#: MD0456 Cox Creek Dredge Containment

Facility and Expansion Site Alias: Cox Creek Refining, Cristal Chemical, Millennium Chemical Curtis Bay Location: 1000 Kembo Road,

Curtis Bay

BMI#: MD0758 Crownsville Hospital Center Site Alias: Crownsville State

Hospital

Location: 1520 Crownsville Road,

Crownsville

BMI#: MD0203 David Taylor/Annapolis Launch Site Alias: Bay Head Road Nike Launch (C03MD0236) Location: Bay Head Road,

BMI#: MD1282

Eastport Shopping Center

Site Alias:

Annapolis

Location: Corner of Bay Ridge Avenue and Chesapeake Avenue, Annapolis

BMI#: MD0107

Elkridge Landing Road - BFI Site Alias: BFI-Elkridge Landing

Road (MD-168)

Location: P.O. Box 8643 Elkridge Landing Road, Baltimore

BMI#: MD0889 **Energy Parkway** Site Alias:

Location: 7621 Energy Parkway,

Baltimore

BMI#: MD1146

Flecknoe Residence - Hardy

Road

Site Alias: Adjacent to A.S.

Pearmon

Location: 1286 Hardy Road,

Arnold

BMI#: MD1242 Former Rainbow Cleaners

Site Alias:

Location: 1801 West Street,

Annapolis

BMI#: MD1319 Former Reichold Site Site Alias: NL Chemicals, NL Industries Baltimore, Textron Inc Location: 6401 Chemical Road,

Baltimore

BMI#: MD1456 Formica Property

Site Alias: National Plastics Prod: Nevamar/International Paper Location: 8305 Telegraph Road, Odenton

BMI#: MD0208

Fort Smallwood - Control Nike

BA-43

Site Alias: C03MD0240 Location: Old Nike Missile Site Road (off Fort Smallwood Road),

Pasadena

BMI#: MD0207

Fort Smallwood - Launch Nike

BA-43

Site Alias: C03MD0240 Location: 9034 Fort Smallwood Road, Pasadena

BMI#: MD0599 Generals Highway Sanitary

Landfill

Site Alias: Johnson Dump Location: 1700 block of Generals

Highway, Annapolis

BMI#: MD0336 GSA Curtis Bay Depot Site Alias: Defense Logistics Agency, Curtis Bay Depot Location: 710 Ordnance Road,

Baltimore

BMI#: MD1443

Harundale Well Field

Site Alias: Harundale Plaza/ Mall; Lord Baltimore Cleaners Location: 7700 Ritchie Highway.

Glen Burnie

BMI#: MD1358 Headquarters I & II Site Alias: Headquarters **Commercial Center** Location: 401-407, 406-415 Headquarters Drive, Millersville

BMI#: MD0796 Honeywell Inc Site Alias:

Location: 2nd Street Extension Greenwood Acres, Annapolis

BMI#: MD0158 Honeywell Inc.

Site Alias: Alliant Techsystems; Windemere Information Technology Systems (WITS), Hopkins Engineering

Location: 401 Defense Highway,

Annapolis

BMI#: MD1830

J.H. Holt Sanitary Landfill #2

Site Alias:

Location: 936 Fiorenza Drive,

Lothian

BMI#: MD1089 Joey's Septic Site Alias:

Location: 1576 Gray's Ford

Road, Odenton

BMI#: MD0073

Joy Reclamation Company Site Alias: Phelps Co. Location: 402 Arundel Corporation Road, Glen Burnie

BMI#: MD0286 Kop-Flex, Inc.

Site Alias: 101 Harmans Road:

EMERSUB 16, LLC

Location: 7565 Harmans Road,

Hanover

BMI#: MD1642

Lindamoor Neighborhood Site Alias: Multiple Addresses in Lindamoor Neighborhood Location: Multiple Streets in Lindamoor, Annapolis

BMI#: MD1880 Lusby Crossroads

Site Álias: Gomuljak Dump; I-97 SC D1 #76020 & 76038 Location: West of I-97, North of Broad Creek, Annapolis

BMI#: MD1197 Marley Neck Property Site Alias:

Location: Marley Neck Road and Marley Neck Boulevard, Glen

Burnie

BMI#: MD1650

Marley Neck Townhouses Site Alias: Baldwin Property; Bell Property; Higgins Property Location: Marley Neck Road. Parcels 57-60, 234 & 357, Glen Burnie

BMI#: MD1141

Maryland Pennysaver Group

Site Alias:

Location: 408 Headquarters

Drive, Millersville

BMI#: MD0484 MCS Baltimore Site

Site Alias:

Location: 605 Pittman Road,

Baltimore

BMI#: MD1526

Niermann Weeks Company, Inc.?

Site Alias:

Location: 760 General's Highway, Millersville

BMI#: MD1838 Old Towne Cleaners

Site Alias: Location: Brightview Drive; Brightview Business Complex,

Millersville

BMI#: MD1228 Patriot's Plaza

Site Alias: Former Ida's Dry

Cleaning Location: 8039 Ritchie Highway,

Pasadena

BMI#: MD0503 Pennington Avenue Landfill

Site Alias: Location: 1501 Aspen Street,

Baltimore

BMI#: MD1884 Ridings at North Branch

Site Alias:

Location: 1635-1685 Underwood

Road, Gambrills

BMI#: MD0201 Snow Hill Lane Site

Site Alias: Portion of property is

VCP

Location: Snow Hill Lane and Cedar Hill Lane, Brooklyn

BMI#: MD1139

Snow Hill Lane Site Phase III

Site Alias:

Location: (Parcel 46): Abutting Snow Hill Lane Phase II, Brooklyn

BMI#: MD1406

Snow Hill Lane Site Phase V

Site Alias:

Location: Aspen Street And Pennington Avenue, Brooklyn

BMI#: MD1090 Spa Creek Landfill

Site Alias: Providence Recycling

Location: 965 Spa Road,

Annapolis

BMI#: MD1091 Tanyard Cove Site Alias:

Location: Northwest end of Tanyard Cove Road, Glen Burnie

BMI#: MD0406

U.S. Coast Guard - Curtis Bay Site Alias: Coast Guard Yard Location: 2401 Hawkins Point

Road, Baltimore

BMI#: MD0063 U.S. Naval Academy

Site Alias:

Location: Badger and Sollers Road on USNA Base; Public Works Department, Annapolis

BMI#: MD0334

U.S. Naval Station Annapolis

Site Alias:

Location: Annapolis Naval Complex, Annapolis

BMI#: MD0067

USA Fort George G. Meade Site Alias: Fort Meade Location: Annapolis Road, Fort

Meade

BMI#: MD0059

USN Commisary Store Park Lot

Area South Site Alias:

Location: 321 Kinkaid Road,

Annapolis

BMI#: MD1870

Walton and Johnson Landfill Site Alias:

Location: 920 Governor's Bridge Road. Davidsonville

BMI#: MD1095

Waugh Chapel Site Alias: Old Waugh Chapel

Road Study Area

Location: 510-654 Old Waugh Chapel Road; 1360-1384 Galloway Road, Odenton

BMI#: MD0192

Woods Road Site Site Alias: Formerly Old Hall's

Dump Location: End of Woods Road, Pasadena

Baltimore City

BMI#: MD0725 101 Garrett Street

Site Alias: Location: 101 Garrett Street.

Baltimore

BMI#: MD1460 1100 James Street Site Alias: B & O Railroad Company Stables

Location: 1100 James Street,

Baltimore

BMI#: MD0737

120-250 West Dickman Street Site Alias: Atlantic Forest Products; AFP Properties, LLC; 240 West Dickman St (previous

Location: 120-250 West Dickman

Street, Baltimore

BMI#: MD1572

1220 Towson Street Property Site Alias: John H. Burke &

Company, Inc.

Location: 1220 Towson Street,

Baltimore

BMI#: MD1096

1236 & 1240 West Pratt Street

Site Alias:

Location: 1236 & 1240 West Pratt Street, Baltimore

BMI#: MD1847 1238 Light Street

Site Alias: Seidel Cleaners, 1240 Light Street, 1242 Light Street Location: 1238 Light Street,

Baltimore

BMI#: MD1746 1301 Warner Street

Site Alias:

Location: 1301 Warner Street,

Baltimore

BMI#: MD1028 1301 Wicomico Street Site Alias: Durrette-Shepard

Steel Company

Location: 1301 Wicomico Street,

Baltimore

BMI#: MD1454 1302 Key Highway

Site Alias: formerly Countess

Service Center

Location: 1302 Key Highway,

Baltimore

BMI#: MD1737 1321 Western Avenue Site Alias: Winchester Homes,

Inc.

Location: 1321 Western Avenue,

Baltimore

BMI#: MD1654 1323 Key Highway Property Site Alias: 1321 Key Highway: Globe Brewing Company Location: 1323 Key Highway,

Baltimore

BMI#: MD1609

1325-1381 Western Avenue Site Alias: Washington Lumber Company, Montgomery Ward Co Freight Terminatl, Winchester Homes Warehouse, Mygrant Glass, Pamarcfo Global Gra Location: 1325-1381 Western

Avenue, Baltimore

BMI#: MD1741 1401 Woodall Street

Site Alias:

Location: 1401 Woodall Street,

Baltimore

BMI#: MD0901 1421 Lawrence Street

Site Alias:

Location: 1421 Lawrence Street,

Baltimore

BMI#: MD0858 1440 Key Highway

Site Alias:

Location: 1440 Key Highway,

Baltimore

BMI#: MD0894

1520-1530 and 1600 Beason

Street

Site Alias: Perishable Deliveries,

Inc.

Location: 1520-1530 and 1600 Beason Street, Baltimore

BMI#: MD1713 1600 Harford Avenue

Site Alias: Former Stop, Shop &

Location: 1600 Harford Avenue,

Baltimore

BMI#: MD0923 1645 Warner Street

Site Alias: Part of Warner Street Properties (VCP) and Gateway South aand Warner Properties

(VCP)

Location: 1645 Warner Street,

Baltimore

BMI#: MD1747 1650 Union Avenue

Site Alias: Pepsi Bottling Plant Location: 1650 Union Avenue,

Baltimore

BMI#: MD1196

1800-1818 Hanover Street Site Alias: Middleton and Mead Location: 1800,1818 and 1900 Hanover Street, Baltimore

BMI#: MD0892

1801 East Oliver Street and 1731 Llewelyn Avenue Property Site Alias: Baltimore City Water Department Pumping Station; Clendenin Brothers Tacks and Nails Mfg, Roman Fuel Co, Baltimore Bureau of Wat Location: 1801 East Oliver Street

and 1731 Llewelyn Avenue,

Baltimore

BMI#: MD1649

201 and 211 West McComas

Street Site Alias:

Location: 201 and 211 West McComas Street, Baltimore

BMI#: MD1753

203 West McComas Street

Site Alias:

Location: 203 West McComas

Street. Baltimore

BMI#: MD1781

205 and 213 West McComas

Street Site Alias:

Location: 205, 207 and 213 West

McComas Street, Baltimore

BMI#: MD1899

209 West McComas Street

Site Alias:

Location: 209 West McComas

Street, Baltimore

BMI#: MD1353 2101 East Pratt Street

Site Alias:

Location: 2101 East Pratt Street,

Baltimore

BMI#: MD1619 2101 Race Street

Site Alias: Schuster Concrete;

Lyon Conklin

Location: 2101 Race Street and 151 McComas Street, Baltimore

BMI#: MD1897

2300 South Hanover Street Site Alias: CALC, Center for Aquatic Life and Conservation Location: 2300 South Hanover

Street, Baltimore

BMI#: MD1564 2700 Block Property Site Alias: Millers Square Location: 301 West 28th Street, 2700, 2718, 2722, 2724 Remington Avenue, 310 W27th Street, 2727-2733 Fox Street,

Baltimore

BMI#: MD1565 2800 Block Property Site Alias: Millers Square Location: 301 West 29th Street, Baltimore

BMI#: MD1232 2804 Wilkens Avenue Site Alias: Coyne Textile Services or 2806 Wilkens Avenue

Location: 2804 Wilkens Avenue.

Baltimore

BMI#: MD0757 2940 Waterview Avenue Site Alias: Coastal Tank Lines, R&E Hauling and Leasing Co., Riteway Transport Co., Calvert Trash Systems, Durham School Services

Location: 2940 Waterview Avenue, Baltimore

BMI#: MD1401 301 East Cromwell Street Site Alias: Port Covington -Parcel B; CSX Port Covington

Property;

Location: 301 East McComas Street, East Cromwell Street,

Baltimore

BMI#: MD1894 3400 Boston Street Site Alias: Kaufman Electric

Company

Location: 3400 Boston Street,

Baltimore

BMI#: MD1064 3700 Potee Street Site Alias: 3640 Potee; Potee

Street Junkyard

Location: 3700 Potee Street,

Baltimore

BMI#: MD1744 3800 Buena Vista Avenue Site Alias: Ober Woodworking Location: 3800 Buena Vista Avenue, Baltimore

BMI#: MD1436

424 through 438 East Oliver

Street

Site Alias: Lord Baltimore Press; 1500 Greenmount

Location: 424-438 East Oliver St,

Baltimore

BMI#: MD1065 4400 Reisterstown Road

Site Alias: Location: 4419-4431, 4501-4551

Reisterstown Road, Baltimore

BMI#: MD1620 4701 O'Donnell Street

Site Alias: Lenmar Location: 4701 O'Donnell Street,

Baltimore

BMI#: MD1004 5600 Lombard Street

Site Alias:

Location: 5600 Lombard Street,

Baltimore

BMI#: MD1455 7 Acre AK Steel Parcel

Site Alias: Location: 1120 Edison Highway,

Baltimore BMI#: MD1690

800 Fleet Street Site Alias: Della Notte; Mo's Crab and Pasta Factory; Duker Alley Location: 801 Eastern Avenue, 502 Albemarle Street, Baltimore City Duker Alley, Baltimore

BMI#: MD1070 806 North Haven Street Site Alias:

Street, Baltimore

Location: 806 North Haven

BMI#: MD0817

950 South Caroline Street Site Alias:

Location: 950 South Caroline

Street, Baltimore

BMI#: MD0608 Academy Cleaners

Site Alias:

Location: 5219 York Road,

Baltimore

BMI#: MD1840 ACECO Site Alias: Location: 285 South Hilton

Street, Baltimore

BMI#: MD1181

Acme Business Park - Rosemont

Site Alias:

Location: 2120 West Lafayette

Avenue, Baltimore

BMI#: MD0473 Ainsworth Paint Mfg Site

Site Alias:

Location: 3200 East Biddle

Street, Baltimore

BMI#: MD0010

Allied Chemical - Agriculture Plant

Site Alias:

Location: 2000 Race Street,

Baltimore

BMI#: MD0013

Allied Chemical Corp. - Baltimore

Works

Site Alias: Honeywell, Inc Location: Block Street and Wills

Street, Baltimore

BMI#: MD1841

Allied Machinery and Service

Company Site Alias:

Location: 3021 East Madison

Avenue, Baltimore

BMI#: MD0652 American Cleaners

Site Alias:

Location: 1600 Light Street,

Baltimore

BMI#: MD0011

American Recovery Company, Inc. (Curtis Bay Facility) Site Alias: American Recovery Corporation (MD-103); 2001 Benhill Avenue (MD-103) Location: 1901 Birch Street.

Baltimore

BMI#: MD1118

American Visionary Arts Museum

Site Alias:

Location: 820 Key Highway,

Baltimore

BMI#: MD1809 Amesteam Generators

Site Alias:

Location: 219 East 25th Street,

Baltimore

BMI#: MD0140

Anchor Hocking Corp./Carr

Lowery Glass

Site Alias: Part of Carr Lowery Glass Corp (VCP Site)

Location: 2201 Kloman Street, **Baltimore**

BMI#: MD1810 **Apex Cleaners**

Site Alias:

Location: 218 E Baltimore St,

Baltimore

BMI#: MD1224

Armistead Gardens/Herring Run

EPA SI

Site Alias: Lower Herring Run

Park

Location: End of Alricks Way,

Baltimore

BMI#: MD1386 Auto Repair Facility

Site Alias: Automobile Repair

Facility

Location: 1539 North Calvert Street, 201-215 East Federal

Street, Baltimore

BMI#: MD0578 Autobahn Motors

Site Alias:

Location: 3704 South Hanover

Street, Baltimore

BMI#: MD1811

B&O Chesapeake Site Alias:

Location: 1225 S Chesapeake

Ave, Baltimore

BMI#: MD1783

Baltimore American Ice Co.

Site Alias:

Location: 2100 West Franklin

Street, Baltimore

BMI#: MD0940

Baltimore City Ordnance Facility Site Alias: Washington Boulevard

Plant - Koppers Co

(C03MD1018): Baltimore

Ordnance Plant

Location: 3141-3143 and 2900-

3103 Washington Avenue,

Baltimore

BMI#: MD1011

Baltimore City Solid Waste

Facility Site Alias:

Location: 701 Reedbird Avenue,

Baltimore

BMI#: MD1812

Baltimore City Zoo Dump

Site Alias:

Location: Druid Hill Park,

Baltimore

BMI#: MD0921

Baltimore Museum of Industry

Site Alias:

Location: 1415 and 1437 Key

Highway, Baltimore

BMI#: MD1653

Baltimore Sun

Site Alias: Sun Park Printing

Facility

Location: 300 East Cromwell

Street, Baltimore

BMI#: MD1666

Barclay Square Properties Site Alias: Greenmount Avenue

Consolidated

Location: East 20th Street, East 21st Street, and Worsley Streets,

Baltimore

BMI#: MD0161 **Bayard Station**

Site Alias:

Location: Bayard Street and Nanticoke Street, Baltimore

BMI#: MD1698 Bea Sharp Cleaners

Site Alias:

Location: 2303-9 E. Jefferson

Street, Baltimore

BMI#: MD0466 Bloede Manufacturing

Site Alias:

Location: 700 block of Caton

Avenue, Baltimore

BMI#: MD0554

Bohager

Site Alias: Pennington Avenue

Landfill Location: Aspen Street, Baltimore

BMI#: MD0922 Boston at Conkling (2 Parcels) Site Alias: Obrecht Brothers Parcels 1 & 2: Gunther Brewer

VCP Sites

Location: Boston Street and Conkling Street, Baltimore

BMI#: MD0154 Bowley's Lane Landfill Site Alias: Herring Run Study

Location: 6101 Bowleys Lane, **Baltimore**

BMI#: MD1816 Braddish Avenue Landfill

Site Alias: Blue Ridge Fuel

Corporation

Location: 1300 Braddish Avenue, **Baltimore**

BMI#: MD0019

Browning Ferris Industries -

Quarantine Road

Site Alias: Portion of SCM Corp. Quarantine Rd Dump MD-009;

Quarantine Road - BFI Location: 5901 Quarantine Road,

Baltimore

BMI#: MD1845

Brusowankin and Sons Dry

Cleaners

Site Alias: Location: 925 East Baltimore

Street, Baltimore

BMI#: MD0659 Bugle Rental

Site Alias: 1501 N, Chester Location: 1501 North Chester

Street, Baltimore

BMI#: MD0971 Cambrex Facility

Site Alias: Part of property entered VCP (Lombard Street Property - 5901 E. Lombard St.) Location: 5901 - 6001 Lombard

Street, Baltimore

BMI#: MD1905 Canton Crossing

Site Alias:

Location: 1516 Baylis Street and 1501 Highland Avenue, Baltimore

BMI#: MD1670

Canton Crossing Dock Area (Lot

001)

Site Alias: COPT Dock Area, Exxon Main Terminal

Location: 1410 South Clinton Street, Baltimore

BMI#: MD1671

Canton Crossing Dock Area (Lot

002) Site Alias: COPT Dock Area, Exxon Main Terminal

Location: 1460 South Clinton Street, Baltimore

BMI#: MD1672 Canton Crossing Dock Area (Lot

Site Alias: COPT Dock Area

Location: 1500 South Clinton Street, Baltimore

BMI#: MD1673

Canton Crossing Dock Area (Lot

004) Site Alias: COPT Dock Area,

Exxon Main Terminal

Location: 1520 South Clinton

Street, Baltimore

BMI#: MD1898 Canton Crossing Retail Phase 2

Site Alias: Standard Oil Refinery;

Exxon/Exxon Mobil Location: 3901 Boston Street,

Baltimore

BMI#: MD0856 Canton East - Lot 18A Site Alias: 1212 East Apartments

Location: 1220 South East Avenue, Baltimore

BMI#: MD1848 Capitol Cleaners

Site Alias: Location: 1525 West Baltimore

Street, Baltimore

BMI#: MD1817

Cardinal Gibbons High School

Dump

Site Alias: St. Mary's Industrial

School

Location: 1100 Caton Avenue, Baltimore

BMI#: MD1763

Carey Machinery and Supply

Site Álias:

Location: 3501 Brehms Lane.

Baltimore

BMI#: MD0989

Carr-Lowery Glass Company Site Alias: Includes Anchor Hocking Corp (MD-140) Location: 2201 Kloman Street and 2841 Waterview Avenue,

Baltimore

BMI#: MD1023 Carroll Camden Area

Site Alias: Location: 600 acres approximately, Baltimore

BMI#: MD1002

Center for Aquatic Life and Conservation (CALC) Site Alias: Dickman Street, National Aquarium; includes 7.043-acre Middle Branch Park BF & 0.83-acre 101 West

Cromwell VCP

Location: 101 West Cromwell Street and 101 West Cromwell and 2400 Clarkson Street,

Baltimore

BMI#: MD0082

Chemical Metals Industries

Site Alias: CMI

Location: 2101 and 2103 Annapolis Road, Baltimore

BMI#: MD0479

Cherry Hill/Pittman Road/Waldorf Trailer/Cherry Pit Drum Site (Cherry Hill Location) Site Alias: Magnetics, Inc., Authorized Trailer Sales Location: 1700 Cherry Hill Road,

Baltimore

BMI#: MD1849

Chesapeake Chemical Company

Site Alias:

Location: 3919 East Lombard

Street, Baltimore

BMI#: MD1031 Chesapeake Machine

Site Alias:

Location: 210 South Janney

Street, Baltimore

BMI#: MD0143

Chevron Texaco Baltimore - West

Yard

Site Alias: Chevron USA/Baltimore Refinery; 1901

Chesapeake Avenue

Location: 1955 Chesapeake

Avenue, Baltimore

BMI#: MD0786

Chevron USA Inc., Operating Yard, Baltimore Asphalt Terminal Site Alias: Prudential Oil; Continental Oil Co (Conoco) Location: 1955 Chesapeake Avenue. Baltimore

BMI#: MD0143

Chevron USA/ Baltimore Refinery Site Alias: Includes VCP Chevron Sites

Location: 1955 Chesapeake Ave, Baltimore

BMI#: MD0955 City Center Property

Site Alias:

Location: 26, 30, 32, 34, 36 South Calvert Street, 108, 114 East Lombard Street, 31 Grant

Street, Baltimore

BMI#: MD0965 Cockey's Enterprises

Site Alias: Baltimore Glass Mfg Co, Chesapeake Iron Works; Etc Location: 2001 Kloman Street.

Baltimore

BMI#: MD1022

Cold Spring Lane Landfill

Site Alias:

Location: 2221 West Cold Spring

Lane, Baltimore

BMI#: MD1226 Cold Spring South

Site Alias: Location: Cold Spring Lane,

Baltimore

BMI#: MD0176 Colgate Pay Dump

Site Alias:

Location: 6700 Pulaski Highway,

Baltimore

BMI#: MD1850

Consolidated Dry Cleaners Site Alias: Arcade Cleaners &

Laundry Inc.

Location: 3201 Nobel Street.

Baltimore

BMI#: MD1668 Coyne Textile Off-Site

Investigation Site Alias:

Location: 2804 Wilkens Avenue,

Baltimore

BMI#: MD0112

Crown Central Petroleum (6000

Pennington Avenue)

Site Alias:

Location: 6000 Pennington

Avenue, Baltimore

BMI#: MD1066

CSX Chesapeake and Shell

Site Alias:

Location: Shell Road and Childs

Street, Baltimore

BMI#: MD0789

CSX Chesapeake Avenue Lot

Site Alias:

Location: 700 West Chesapeake

Avenue, Baltimore

BMI#: MD1067 CSX Shell and Patapsco

Site Alias:

Location: Shell Road and Patapsco Street, Baltimore

BMI#: MD0622

Dixie Metal Co Lead Smelter Site Alias: Site 290; Dixie Metal Company, K. Hettelman & Sons Location: 3437 9th Street,

Brooklyn

BMI#: MD1103

DPW Central Garage Property Site Alias: Dickman Garage, Baltimore DPW Garage, Site is now 101 West Dickman Location: 101 West Dickman Street and 2300 South Hanover

Street, Baltimore

BMI#: MD1820 Druid Hill Park Dump

Site Alias:

Location: 3201 Clipper Mill Road,

Baltimore

BMI#: MD1851 Dry Clean Super

Site Alias: Gordon Dry Cleaner, Discount Supply Co, Dry Clean

Max, Sun Cleaners

Location: 1119 East Monument Street, Baltimore

BMI#: MD0016 **Dundalk Marine Terminal**

Site Alias:

Location: 2700 Broening Highway, Baltimore

BMI#: MD0561

Eastalco Compensatory Storage

Yard Site Alias:

Location: 4000 Fort Armistead

Road, Baltimore

BMI#: MD1743

Edgehill Mews Site Alias: American Builders & Contractors Supply Co., Inc. Location: 3901 Buena Vista

Avenue (Rear), Baltimore

BMI#: MD1846

Emerick and Pennock Properties Site Alias: Calvert Wholesale

Florist

Location: 2001, 2011, and 2013 West Coldspring Lane, Baltimore

BMI#: MD1716

Erdman Shopping Center Site Alias:

Location: 3901 Erdman Avenue,

Baltimore

BMI#: MD1795 **Excelsior Cleaners** Site Alias: EPA MD#654 Location: 4216 Edmonson Avenue, Baltimore

BMI#: MD1854

Exelon Building Block 1815 Lot 2 Site Alias: Area 1 Harbor Point, Exelon Building, Allied Signal, Allied Chemical, Baltimore Works Location: 1000 Wills Street, Land

Unit 2. Baltimore

BMI#: MD1030 Fairfield Homes Site Alias:

Location: Childs Street and Shell

Road, Baltimore

BMI#: MD1068

Fairfield Mixed Residential I Site Alias: Portion of Old Fairfield

(VCP)

Location: North of Chesapeake Avenue and west of Fairfield

Road, Baltimore

BMI#: MD1183

Fairfield Mixed Residential II Site Alias: Portion of Old Fairfield

(VCP Site)

Location: North of Chesapeake Avenue and east of Fairfield Road, Baltimore

BMI#: MD0555 Fairfield Service Company Dump

Site Alias:

Location: Near Route 895 and Frankfurst Avenue, Baltimore

BMI#: MD0769

FMC Agricultural Product Group

Lots 1 and 7 Site Alias: Part of FMC Corp

Location: 1600 East Patapsco Avenue, Baltimore

BMI#: MD0017

FMC Corp.

Site Alias: FMC Corp. Agricultural

Group (MD-102) Location: 1701 East Patapsco

Avenue, Baltimore

BMI#: MD0948 FNT Realty Cherry Hill

Site Alias:

Location: Cherry Hill Road and

Metal Road, Baltimore

BMI#: MD1903

Former Cambridge Iron & Metal

Scrap Yard Site Alias:

Baltimore

BMI#: MD1403 Former GE Power Systems Apparatus Service Center Site Alias: GE Fort Ave (Non-ML

Location: 2030 Aliceanna Street,

Site)

Location: 900-920 East Fort

Avenue, Baltimore

BMI#: MD1807

Former Millennium Specialty

Chemicals

Site Alias: St. Helena

Manufacturing

Location: 2701 Broening Highway, Baltimore

BMI#: MD1458 Former Reese Press

Site Alias:

Location: 2301 Kirk Avenue,

Baltimore

BMI#: MD1133

Former Republic Steel Facility (3501 East Biddle Street And 4100 Ashland Avenue)

Site Alias: BTR Biddle Property; Armco Baltimore Works; Includes Armco, Inc. (MD-106)

Location: 3501 East Biddle Street

and 4100 Ashland Avenue,

Baltimore

BMI#: MD1063

Former Southern Can Company Site Alias: 3500 E. Biddle Street Location: 3500 East Biddle

Street, Baltimore

BMI#: MD0738

Former Westport Generating

Station Site Alias:

Location: 2033-2101 Kloman

Street, Baltimore

BMI#: MD1069 Fort McHenry Shipyard

Site Alias:

Location: 1201 Wallace Street,

Baltimore

BMI#: MD0977 Gambel Property

Site Alias: American Recovery

Corp (MD-11/MD-103)

Location: 5301 Andard Avenue,

Baltimore

BMI#: MD0968

General Chemical - Baltimore

Terminal

Site Alias: Olin Corp. - Curtis Bay

(MD-014)

Location: 5501 Pennington

Avenue, Baltimore

BMI#: MD0728

General Motors Site-Area C Site Alias: Chevrolet Baltimore Division of GM, Fisher Body BA Location: West of Broening Highway and north of Keith Avenue, Baltimore

BMI#: MD1216

General Motors Truck and Bus Site Alias: General Motors Site -Area B and Area C (VCP) Location: 2122 Broening Highway, Baltimore

BMI#: MD1853 Globe Solvents Site Alias: Woodrow H Kratz Location: 16 South Calverton

Road, Baltimore

BMI#: MD1695 Gloria/Bellona Cleaners

Site Alias:

Location: 5718 York Road,

Baltimore

BMI#: MD0539

Gordon Carton / J.B.MacNeal Site Alias: Part of Warner Street

Properties (VCP)

Location: South of intersection of Warner Street and Worcester

Street, Baltimore

BMI#: MD0917 Gunther Brewery

Site Alias:

Location: 1101, 1211 and 1221 South Conkling Street, Baltimore

BMI#: MD1826 H.A. Wolfe Metals

Site Alias:

Location: Chesapeake Avenue,

Baltimore

BMI#: MD1787 Haven Overlook

Site Alias: Includes 601 South Haven Street (VCP); Includes 715 South Haven Street (VCP) Location: 601 and 715 South Haven Street, Baltimore

BMI#: MD1029

Hawkins Point Terminal Facility Site Alias: Baltimore Cargo Port of Embarkation; Fort Armistead

(C03MD0351)

Location: West bank of Patapsco River, north of Hawkins Point,

Baltimore

BMI#: MD1032 Hiken Brothers Site Alias:

Location: 307 South Eaton

Street, Baltimore

BMI#: MD1765 Hoen Lithograph Site Alias:

Location: 2101 East Biddle

Street, Baltimore

BMI#: MD0367

Hutton Avenue Landfills (East and

West) Site Alias:

Location: 4825-4835 Windsor Mill

Road, Baltimore

BMI#: MD1855 Isaac Cohen & Sons Site Alias: Superior Service Inc.

Location: 419 West Baltimore Street, Baltimore

BMI#: MD1515 Jarvis Steel Site Alias: Location: 3437 9th Street,

Baltimore

BMI#: MD0830

John T. Lewis and Brothers

Site Alias:

Location: 1013-1019 East Fayette Street, Baltimore

BMI#: MD0918

Johns Hopkins University Bayview Research Center

Site Alias:

Location: 4940 Eastern Avenue,

Baltimore

BMI#: MD0169 Kane and Lombard

Site Alias: Kane and Lombard

Street Drums

Location: Lombard Street; west of intersection with Kane Street,

Baltimore

BMI#: MD1347 Kane Street

Site Alias: 61 Kane Street Location: 61 Kane Street,

Baltimore

BMI#: MD0284 Kaydon Ring & Seal, Inc. Site Alias: Former Koppers Company, Inc. - PRS, Beazer Materials & Services, Inc. Location: Bush & Wicomico Streets, Baltimore

BMI#: MD1832 Klein Property I Dump

Site Alias:

Location: 3550 Potee Street,

Baltimore

BMI#: MD1373 Kurt Iron and Metal, Inc. Site Alias: Seawitch Salvage,

Patapsco Recycling Location: 3000 Childs Street,

Baltimore

BMI#: MD0776 Lafarge Property

Location: 2401 Kloman Street

and 2901 Waterview Avenue,

Baltimore

Site Alias:

BMI#: MD1699 Laundry City

Site Alias: Tri Star Auto
Location: 3101 W. Belvedere

Avenue, Baltimore

BMI#: MD1852 Lavanderia de Pueblo

Site Alias: Fells Point Cleaners Location: 119 South Broadway

Street, Baltimore

BMI#: MD0559 Leading Point Site Alias:

Location: 5400 Quarantine Road,

Baltimore

BMI#: MD1833 Lebanon Chemical Site Alias: FMC

Location: 2400 S Clinton Street,

Baltimore

BMI#: MD1834

Lenderking Metal Products

Site Alias:

Location: 1000 South Linwood

Avenue, Baltimore

BMI#: MD1861

Lexington Gateway Property Site Alias: Six Parcels Along West Clay Street Location: 213 & 215 Park Avenue, 208 & 210 North Liberty

Street, 105 & 109 West Clay Street, Baltimore

BMI#: MD1835

Loudon Park Cemetery Dump

Site

Site Alias:

Location: 3800 Frederick Avenue, Baltimore

BMI#: MD1097 Lower Herring Run Park

Site Alias:

Location: End of Aldricks Way,

Baltimore

BMI#: MD0909 Maryland Plaza Site Alias:

Location: 30, 36 West Biddle Street, 1204 Morton Street,

Baltimore

BMI#: MD0877 Masonville Cove

Site Alias: Location: 3100 Childs Street.

Baltimore

BMI#: MD0936 Matrix Metals

Site Alias: Balitmore Casting, American Brake Shoe & Foundry Co., Abex Corporation-Baltimore

Works, and ABC Rail Location: 2001-45 Winchester

Street, Baltimore

BMI#: MD0007 MES Hawkins Point/Maryland Port Administration Site Alias: Hawkins Point Hazardous Waste Landfill Location: Hawkins Point Road; 5501 Quarantine Road. Baltimore

BMI#: MD1779 Metro West Property Site Alias: Social Security Administration

Location: 300 and 400 North

BMI#: MD0092 Monument Street Landfill

Greene Street, Baltimore

Site Alias:

Location: 3500 East Monument Street (Monument St and Edison Hwy), Baltimore

BMI#: MD1304 Moorings at Canton Site Alias:

Location: 2600 Boston Street,

Baltimore

BMI#: MD1561

Morton Shenk Cleaning Supply

Site Alias:

Location: 412 West Baltimore

Street, Baltimore

BMI#: MD1584

Mount Clare CSX Intermodal

Facility Site Site Alias:

Location: Near Intersection of Georgetown Road and Parksley

Avenue, Baltimore

BMI#: MD1322 MTA Property

Site Alias: State Application Identifier MD20050812-0733 Location: 2099 Kloman Street,

Baltimore

BMI#: MD1879

New Paris Cleaners (Baltimore

City)

Site Alias: New Patterson

Cleaners

Location: 3019 East Baltimore

Street, Baltimore

BMI#: MD1780

New Shiloh Family Apartments Site Alias: Cloverland Farms

Dairy Factory

Location: 1930 Windsor Avenue,

Baltimore

BMI#: MD1652 Nick's Fish House

Site Alias:

Location: 2600 Insulator Drive.

Baltimore

BMI#: MD0434

NIH-NIA Gerontology Research

Center Site Alias:

Location: 4940 Eastern Avenue,

Baltimore

BMI#: MD1793 North Avenue Gateway II

Site Alias:

Location: 3000, 3006-3052 West North Avenue and 1900-1904 North Longwood Street, Baltimore

BMI#: MD1823 North Avenue Gateway II Additional Parcels

Site Alias:

Location: 3016, 3018, 3034, 3036, and 3038 West North Avenue, Baltimore

BMI#: MD1044

Old Fairfield

Site Alias: Includes Fairfield Mixed Residential I and II (BF); Includes AOC 1 &2. AOC 4&5. AOC 6&7, Nine Lots in City Block

Location: Chesapeake Avenue and Carbon Avenue; Sun Street and Weedon Street, Baltimore

BMI#: MD1082

Old Fairfield - 3208 Remley Street Site Alias: Part of Same PUD as

Old Fairfield (VCP)

Location: 3208 Remley Street,

Baltimore

BMI#: MD1422 Olin Chemical

Site Alias: See also MD-0014 Location: 5701 Pennington

Avenue, Baltimore

BMI#: MD0014 Olin Corp. - Curtis Bay Site Alias: Part of General Chemical (VCP Site); Olin

Chemical

Location: 5501 Pennington

Avenue, Baltimore BMI#: MD1092

Oriole Park At Camden Yards

Site Alias:

Location: 333 West Camden

Street, Baltimore

BMI#: MD0926 Parkin Street

Site Alias: Portion of Camden

Crossing (VCP)

Location: 200 Scott Street,

Baltimore

BMI#: MD1238 Pat Blox Property

Site Alias:

Street, Baltimore

Location: 807 North Haven

BMI#: MD1865 Paul and Dell Cleaners Site Alias: 1823 Eastern Ave Location: 500 Wolfe Street,

Baltimore

BMI#: MD0055

Pemco Corporation - Baltimore

Facility

Site Alias: Pemco Products Location: 5601 Eastern Avenue,

Baltimore

BMI#: MD1382

Phillip Distribution Center LLC Site Alias: MTA/Centralized Mobility Division; Wicomico

Redevelopment

Location: 1430 and 1650 South Monroe Street, Baltimore

BMI#: MD1124

Phipps Construction Site Alias:

Location: 4300 Shannon Drive,

Baltimore

BMI#: MD0179 Picorp Inc

Site Alias: Part of Kane &

Lombard

Location: 6508 East Lombard

Street, Baltimore

BMI#: MD1292 Pistorio Property Site Alias:

Location: 1601 South Highland

Avenue, Baltimore

BMI#: MD1745 Pleasant View Gardens

Apartments Site Alias:

Location: St. Matthews Street at East Street (201 N. Aisquith

Street), Baltimore

BMI#: MD1729 Port Covington

Site Alias: Fort Covington, Starwood Ceruzzi; Under Armour Port Covington Campus (Block 1053, Lot 10 and 10C)

Location: 101 East McComas Street, 101, 103, 201 East Cromwell Street; 2501, 2551, 2601, 2701 Port Covington Drive,

Baltimore

BMI#: MD1914

Port Covington Comprehensive Soil Management Plan Stock

Piles Site Alias:

Location: On Lot 1B, 100 East Cromwell Street, Baltimore

BMI#: MD1806 Port Covington Lot 11A Site Alias: Tidewater Yacht, Part of Port Covington Parcel B Location: 301 East McComas

Street, East Cromwell Street, **Baltimore**

BMI#: MD1287

Port Covington Property- Parcel A

Site Alias:

Location: 301 East Cromwell

Street, Baltimore

BMI#: MD0020 Reedbird Landfill

Site Alias:

Location: Potee Street and Reedbird Avenue, Baltimore

BMI#: MD1389 Ritz Carlton Hotel Site Alias:

Location: 801 Key Highway,

Baltimore

BMI#: MD1796 Riverside Shop

Site Alias: Part of MD-1325 (CSX Riverside Yard (Locust Point));

Riverside Yard, Baltimore & Ohio, Chesapeake & Ohio, Chessie Location: 1600 Ludlow Street, Baltimore

BMI#: MD0109 Sasol North America - Baltimore

Plant

Site Alias: Conoco Chemical -**Baltimore Plant** Location: 3441 Fairfield Road,

Baltimore

BMI#: MD1691

Schroedl Custom Cleaners

Site Alias:

Location: 5330 Reisterstown

Road, Baltimore

BMI#: MD0009

SCM Corp. - Quarantine Road

Site Alias: SCM Millenium Hpp; Robb Tyler; Glidden; Dupont Location: 5901 Quarantine Road.

Baltimore

BMI#: MD0191 Scott Street Station

Site Alias: Durrett-Sheppard Location: Scott Street and Ostend Street, Baltimore

BMI#: MD1071 Seton Business Park

Site Alias:

Location: Metro Drive, Baltimore

BMI#: MD1184

Shannon Drive Site Alias: Sinclair Industrial Park

(Brownfields) Location: 4225 Shannon Drive,

Baltimore

BMI#: MD1604 Silo Point NPS SPS

Site Alias: Silo Point North Pad Site and South Pad Site Location: 1700 Beason Street.

Baltimore

BMI#: MD0645 Simpson and Doeller Label

Company Site Alias: East Preston Company; Levinson & Klein

Furniture

Location: 2827 East Preston Street, Baltimore

BMI#: MD1273

Society Cleaners Site Alias: Snyder's Cleaners; Biscoe Property; 5900 Eastern

Ave

Location: 5920 Eastern Avenue,

Baltimore

BMI#: MD1907 Somerset Courts Extension

Project

Site Alias: Location: , Baltimore

BMI#: MD1399 South Eden Street

Site Alias:

Location: 415, 417, 419 South Eden Street, Baltimore

BMI#: MD0571 South Locust Point Marine

Terminal Site Alias:

Location: 2025 E McComas

Street, Baltimore

BMI#: MD1876 Spiniello Companies Site Alias: Former Doracon & Southern Can; Part of Fomer Southern Can Brownfields Site (MD1063) Location: 3500 East Biddle

BMI#: MD0145 Spring Gardens - BGE

Street, Baltimore

Site Alias:

Location: 1699 Leadenhall

Street, Baltimore

BMI#: MD1590 Stadium Square I Property Site Alias: Baltimore Tool Works; ABC Box Company; Hanover Cross Street Location: 101, 117, 123, 125, 127, 129, 131, 133, 135 West Cross St; 1103, 1105, 1107, 1109, 1111, 1135 Leadenhall St; 138 West, Baltimore

BMI#: MD1610 Stadium Square II Property Site Alias: Furst Brothers, VacPac, U.S. Post Office, Durapak Location: 101, 125, 127, 129, 131, 133, 135, 137, 145 West

West Street, 1203 & 1223 Leadenhall Street, 150 West Ostend Street, 1220 Race,

Baltimore

BMI#: MD0975 Stadium Square III

Site Alias: formerly 139 West

Ostend Street

Location: 155 West Ostend

Street, Baltimore

BMI#: MD0819 State Center Parcel I2 Site Alias: Location: 101 West Preston

Street, Baltimore

BMI#: MD0818 State Center Property - Parcel G

Site Alias:

Location: 900 North Eutaw Street, Baltimore

BMI#: MD1837

Superior Service Cleaners Site Alias:

Location: 419 East Baltimore

Street, Baltimore

BMI#: MD0131 Texaco Inc.

Site Alias: Texaco USA -Baltimore Terminal

Location: 3820 Fourth Avenue,

Baltimore

BMI#: MD0778

The 2005 Maryland Ave, LLC

Site Alias:

Location: 223-225 Pearl Street,

Baltimore

BMI#: MD0558 Thoms Cove Site Alias:

Location: 5501 Quarantine Road,

Baltimore

BMI#: MD0927 Tolkoff Warehouse Site Alias: Part of Gunther Brewery - Parcel 5 - "Ale, Pilsner and Stout Building"

Location: 1101, 1211, and 1221 South Conkling Street and 3701 O'Donnell Street, Baltimore

BMI#: MD0888

Undeveloped Lot - 6001 East

Lombard Street

Site Alias: Old Bayview Rubble Fill; Cambrex Bioscience Location: 6001 East Lombard Street, Baltimore

BMI#: MD1839 Union Stockyard Site Alias:

Location: 1201 Brunswick Street,

Baltimore

BMI#: MD1180 Warner Street Properties

Brownfields

Site Alias: Maryland Chemical; includes Gordon Carton-JB MacNeal Site (PreRem) Location: 1551 Russell Street. 1501, 1601, 1633 Warner Street, 2104 Worcester Street, 2102 Oler

Street, Baltimore

BMI#: MD1274 Warner Street Wetlands

Site Alias: Location: 1400-1600 Warner

Street, Baltimore

BMI#: MD1821 Warwick Apartments Site Alias: RAJ Plastics; JLN Construction Services, LLC; Avalon Consulting Services, Inc. Location: 300 North Warwick Avenue, Baltimore

BMI#: MD0773 Washington Hill Site Alias:

Location: 1951 East Fayette

Street, Baltimore

BMI#: MD1357

Waterview Property

Site Alias: Former WFBR Station

Building

Location: 3100 Waterview

Avenue, Baltimore

BMI#: MD0815

West 25th Street and North Howard Street Properties - East

Site Alias: Anderson Automotive; United Railways and Electric Car

Barn

Location: 101 West 25th Street,

Baltimore

BMI#: MD0814 West 25th Street and North Howard Street Properties - West

Site Alias: Indian Oil Refining Company; Security Oil Company; Anderson Automotive (Honda Sales); Wallace and Gale Company; John H. Hampshir Location: 204 West Ware Street; 2438 North Howard Street: 2500 Huntingdon Avenue; 300, 330 and 400 West 24th Street, Baltimore

BMI#: MD1040 Westport Junction Depot

Site Alias:

Location: 2120 Annapolis Road,

Baltimore

BMI#: MD1707 Westport Property

Site Alias: Combines Westport Waterfront Properties, Carr-Lowery Glass Co. Fomer Westport Generating Station, Former MTA, Cockey's Enterpri Location: 2001, 2033, 2099, 2101, 2201, 2401 Kloman Street; 2841 Waterview Avenue and bed of Kloman Street adjacent to 2101 Kloman, Baltimore

BMI#: MD1388 Wetzel Brothers Site Alias:

Location: 2213 McElderry Street,

Baltimore

BMI#: MD1750 Whole Foods/BCI Site

Site Alias: 711 S. Central Avenue Location: 711 S. Central Avenue,

Baltimore

BMI#: MD0869 Woodberry Quarry Site Alias:

Location: 2107 West Cold Spring

Lane, Baltimore

Baltimore County

BMI#: MD1428 11411 Red Run Blvd.

Site Alias:

Location: 11411 Red Run Blvd.,

Owings Mills

BMI#: MD1728 12110 Pulaski Highway

Site Alias:

Location: 12110 Pulaski

Highway, Joppa

BMI#: MD1805 2010 Reservoir Road Site Alias: American National Can Company

Location: 2010 Reservoir Road,

Sparrows Point

BMI#: MD1648 3603 Jackson Cabin

Site Alias:

Location: 3603 Jackson Cabin

Road, Phoenix

BMI#: MD1770 4500 Transway Road

Site Alias: Part of Smuck Dump

(MD-0080)

Location: 4500 Transway Road,

Baltimore

BMI#: MD1742

4611 North Point Boulevard Site Alias: Siemens Metallurgical

Services

Location: 4611 North Point Boulevard, Edgemere

BMI#: MD1843 Arundel Cleaners Site Alias:

Location: 6405 Windsor Mill

Road, Gwynn Oak

BMI#: MD1697 Athens Cleaners

Site Alias: Location: 1726 Taylor Avenue,

Baltimore

BMI#: MD1808 Atlantic Cleaners

Site Alias: Location: 718 Walker Ave,

Baltimore

BMI#: MD1900

Avalon Towson Site Alias: Towson Circle, Bahama Breeze, 100 East Joppa

Road

Location: 2 East Joppa Road,

Towson

BMI#: MD0173 Avesta Sheffield

Site Alias: Eastern Stainless

Steel

Location: 7700 Rolling Mill Road,

Baltimore

BMI#: MD1813 **Baltimore Laundry Suppliers** Site Alias:

Location: 8404 Harford Road, Parkville

BMI#: MD0603

Baltimore Lumber Company

Bozarth Job

Site Alias: Bozarth Import Car

Services

Location: 2200 Edgewater

Avenue, Dundalk

BMI#: MD0606

Bare Hills Quarries and Pits

Site Alias:

Location: Near the intersection of Falls Road and Old Pimlico Road,

Baltimore

BMI#: MD0297 Bauer Farm

Site Alias: Shaw's Discovery Location: North Point Road and Bauer Farm Road, Edgemere

BMI#: MD0733

Belko Site Alias:

Location: 11931 Jericho Road,

Kingsville

BMI#: MD0395 **Bendix Corporation**

Site Alias: 1300 Joppa Road, Lot

Location: 1300 East Joppa Road,

Towson

BMI#: MD1025

Bethlehem Steel Shipyard

Site Alias:

Location: 600 Shipyard Road,

Sparrows Point

BMI#: MD1490 **BGE** Riverside Site Alias:

Location: 4000 Broening Highway, Baltimore

BMI#: MD0848 **Bok Asbestos Mines**

Site Alias:

Location: Off Dogwood Road,

Baltimore

BMI#: MD1815 Bonnie Blink Landfill Site Alias: Masonic Home Location: 300 International Circle,

Cockeysville

BMI#: MD0018

Browning Ferris Ind - Chemical

Processing Center Site Alias: Norris Farm LF (MD-022/023); BFI Chemical

Processing Center Location: 101 Norris Lane.

Baltimore

BMI#: MD1080

Chesapeake Park Plaza - Block D Site Alias: Glenn L Martin Facility - Plant 1. Lockheed Matin Location: 2323 Eastern Boulevard, Middle River

BMI#: MD1072

Chesapeake Park Plaza - Block F Site Alias: Glenn L Martin Plant

1, Lockheed Martin

Location: 2323 Eastern Boulevard, Middle River

BMI#: MD0958

Chesapeake Park Plaza - Block

G, Lot 1

Site Alias: Glenn L Martin - Plant

1, Lockheed Martin Location: 2323 Eastern Boulevard, Middle River

BMI#: MD0959

Chesapeake Park Plaza - Block H Site Alias: Glenn L Martin - Plant

1, Lockheed Martin Location: 2323 Eastern Boulevard, Middle River

BMI#: MD0960

Chesapeake Park Plaza - Block I Site Alias: Glenn L Martin - Plant

1, Lockheed Martin Location: 2323 Eastern Boulevard, Middle River

BMI#: MD1081

Chesapeake Park Plaza - Blocks

E & E Lot 3

Site Alias: Glenn L Martin Facility - Plant 1, Lockheed Martin

Location: 2323 Eastern Boulevard, Middle River

BMI#: MD1127

Cockeysville Drum Site

Site Alias:

Location: York Road and Beaver

Run Lane, Cockeysville

BMI#: MD1700 Consolidated Supply

Site Alias:

Location: 8118 Philadelphia

Road, Rosedale

BMI#: MD1128 Dupont Co.

Site Alias:

Location: Pulaski Highway and Batavia Farm Road, Rosedale

BMI#: MD0174

East Baltimore Dumping Complex Site Alias: Includes 68th Street Dump/Industrial Enterprises/R.M.

Winstead

Location: 68th Street, Baltimore

BMI#: MD0210

Fork - Control Nike BA-09 Site Alias: Fork Battery Control

Area (C03MD0234)

Location: End Of Hutschenreuter

Road, Kingsville

BMI#: MD0209

Fork - Launch Nike BA-09 Site Alias: Fork Launch Control

Area (C03MD0234) Location: Off Stockdale Road,

Kingsville

BMI#: MD1479

Former Murray Cleaners

Site Alias: Murray's Cleaners, Murrays Silk Cleaners Location: 520 Main Street,

Reisterstown

BMI#: MD1732

Former Seagrams Property Site Alias: Joseph E. Seagram & Sons, Inc; Brewery Station Location: 7101 Sollers Point

Road, Baltimore

BMI#: MD0851 Fort Carroll Island Site Alias: C03MD1017 Location: Patapsco River near Sollers Point Road, Baltimore

BMI#: MD0514 Fort Carroll Mainland Site Alias: C03MD1017

Location: 300 Authority Drive and 900 South New Pittsburg Avenue,

Baltimore

BMI#: MD0528 Fort Howard

Site Alias: C03MD0355 Location: Antietam Street,

Baltimore

BMI#: MD1638 Fuchs North America

Site Alias: Baltimore Spice Inc., Fuchs Spices USA Inc. Location: 9740 Reisterstown

Road, Owings Mills

BMI#: MD0907 Galleria Atrium and Galleria

Towers

Site Alias: Seminary Galleria, LLC; Seminary Cleaners Location: 1407 and 1447 York Road, Lutherville

BMI#: MD0316 Gibson Homans

Site Alias: Hanslik, LLC Former Gibson Homans Facility Location: 1101 Hanzlik Avenue,

Rosedale

BMI#: MD1129

Glyndon Rail Tracks Dump

Site Alias:

Location: North of Butler Road and Wabash Avenue, Glyndon

BMI#: MD0212

Granite - Control Nike BA-79/W-

05

Site Alias:

Location: 2845 Hernwood Road,

Woodstock

BMI#: MD0211

Granite - Launch Nike BA-79/W-

05

Site Alias: C03MD0244 Location: 3085 Herwood,

Woodstock

BMI#: MD0214

Greenspring - Control BA92

Site Alias: C03MD0246 Location: 12100 Greenspring

Avenue, Greenspring

BMI#: MD0752

I-95 Section 100 Right-of-Way at

Trumps Mill Road

Site Alias:

Location: I-95, Baltimore

BMI#: MD0184 Industrial Enterprises Site Alias: Part of 68th Street

Location: 7100 Quad Avenue,

Baltimore

BMI#: MD0624

Industrial Metal Melting Lead

Smelter

Site Alias: Site 43 Location: 108 East Barney

Street, Baltimore

BMI#: MD1514

Jacksonville PCE Site Alias: Jarrettsville Pike PCE Location: 14106, 14108, 14110 -

14114 Jarrettsville Pike, Jacksonville

BMI#: MD1831 Jett Open Dump

Site Alias:

Location: 2711 Frederick Road,

Catonsville

BMI#: MD1722 Logan VIIIage

Site Alias: South Parking Lot Location: 3447 and 3455 Dundalk Avenue, Dundalk

BMI#: MD1522 Manor Road Wells

Site Alias: Location: Manor Road and Turnberry Court, Phoenix

BMI#: MD0172

Martin Marietta Laboratories Site Alias: Martin Marietta Corp.;

Formerly 1601 South Rolling Road)

Location: 1450 South Rolling Road, Baltimore

BMI#: MD0304 Martin State Airport

Site Alias:

Location: 1701 Wilson Point

Road, Baltimore

BMI#: MD0310 Maryland Air National Guard Site Alias: Martin State Airport

Site II (ANG) Location: Eastern Avenue and Wilson Point Road, Baltimore

BMI#: MD0730 Maryland Department of Transportation Sparrows Point

Site Alias:

Location: MD Route 157 (Peninsula Boulevard), Baltimore

BMI#: MD1275

Naval Reserve Industrial Plant -

Bengies

Site Alias: Glenn L. Martin Co Plant #2, Middle River Depot Location: 2700-2800 Eastern Avenue, Middle River

BMI#: MD1802

New Paris Cleaners (Baltimore

County) Site Alias:

Location: 2101-2103 Old Orems

Road, Middle River

BMI#: MD0449 Parkton Landfill Site Alias:

Location: Stabler's Church Road; I-83 and York Road, Parkton

BMI#: MD1381

PDS Facility aka Canton Property Site Alias: Pre-Delivery Service Facility; Central Foundry Co. Location: 2950 Dundalk Avenue,

Baltimore

BMI#: MD0157 Phoenix Military Reservation Fire

Control Area

Site Alias: U.S. Army Phoenix -

Control

Location: Sunnybrook Road,

Phoenix

BMI#: MD0234

Phoenix Military Reservation

Launch Area

Site Alias: Phoenix Military Reservation Complex; U.S. Army Phoenix - Launch (C03MD0073); Paper Mill Recreation Center; Fee

Taking Area SP

Location: 3101 Paper Mill Road

and Sunnybrook Road,

Jacksonville

BMI#: MD0878

Powhatan Second Prospect Site

Site Alias: Mett Mine Location: Off Dogwood Rd,

Baltimore

BMI#: MD0956 Range at Red Run

Site Alias: Highwoods Lot 2 Property (2006-2010 VCP); 11311 Red Run Boulevard; Former Pikesville Sportsman's Club Location: 11311 Red Run Boulevard, Owings Mills

BMI#: MD0133 RM Winstead Co.

Site Alias: Lacrosse Chemical

Co; Part of MD-174

Location: 68th Street And Pulaski

Highway, Rosedale

BMI#: MD1132 Rosedale SHA Site Alias: Landscape Depot Location: 8355 Pulaski Highway,

Rosedale

BMI#: MD1634 Rosewood Hospital

Site Alias:

Location: 200 Rosewood Lane,

Owings Mills

BMI#: MD1419

Rossville Coal Ash Structural Fill

Site

Site Alias: Rossville Industrial Park (Phase IV), Baltimore Brick Company; Lennings Lane and Yellow Brick Road Location: 9114-9200 Yellow Brick Road, 9107-9201 Yellow Brick Road and west side Lennings

Lane, Rosedale BMI#: MD1669

Rossville Coal Ash Structural Fill Site Off-Site Investigation

Site Alias:

Location: 9114-9200 Yellow Brick Road, 9107-9201 Yellow Brick Road and West Side Lennings

Lane, Rosedale

BMI#: MD1692 Ruxton Cleaners

Site Alias: Royal Cleaners Location: 901 York Road,

Baltimore

BMI#: MD0181 Sauer Dump Site Alias:

Location: 4225 Lynhurst Road,

Baltimore

BMI#: MD1778

Sheltered Harbor Phase II

Property

Site Alias: Sheltered Harbor

Marina

Location: 8100 Stansbury Road,

Dundalk

BMI#: MD0586 South Hilltop Road Dump

Site Alias: Simkins Dump; Part of Simkins Industries (VCP)
Location: 210 River Road,

Catonsville

BMI#: MD1598 Sparrows Point

Site Alias: Bethelehem Steel; Severstal Sparrows Point Location: 1430 Sparrows Point Boulevard and 5111 North Point

Boulevard, Baltimore

BMI#: MD1046

Sparrows Point Shipyard LLC Site Alias: Bethlehem Shipyard Location: 600 Shipyard Road,

Baltimore

BMI#: MD1540

Spring Hill Road Groundwater

Investigation

Site Alias: Chattolanee Groundwater Investigation; Stebbins Burnham OCP Site Location: multiple addresses -Spring Hill Road; Greenspring

Valley Road, Moales Lane; Golf Course Road; Cliffholme Road,

Owings Mills

BMI#: MD0265 Stansbury Park Site Alias:

Location: Stansbury Road and Hydrangea Road, Dundalk

BMI#: MD0941 Strawberry Point

Site Alias:

Location: 701 Wilson Point Road and 2323 Eastern Boulevard,

Middle River

BMI#: MD1106 Sudbrook Shopping Center

Property Site Alias:

Location: 1204 Reisterstown

Road, Pikesville

BMI#: MD1718 Tilley Chemical Co.

Site Alias:

Location: 501 Chesapeake Park

Plaza, Middle River

BMI#: MD0663 Towson Cleaners Site Alias:

Location: 8608 Loch Raven

Boulevard, Towson

BMI#: MD1473 Towson Launch BA-92 Site Alias: same as MD-213 Location: Ridge Road near Route 45, Towson

BMI#: MD1776 Trucking Terminal

Site Alias:

Location: 7100 Quad Avenue,

Rosedale

BMI#: MD0847

Unnamed Prospect at Powhatan Site Alias: Mett Mine; Also includes part of Valerie Manor (Lots 1,2,3 & 4)

Location: Off the intersection of Dogwood Road and Gwynn Oak

Avenue, Woodlawn

BMI#: MD1822 Warren Square Shopping Center

Site Alias:

Location: 504 Reisterstown

Road, Pikesville

BMI#: MD0593 Westview Park NOA Site

Site Alias: Location: 1505 North Rolling Road, Catonsville

Calvert County

BMI#: MD1397

Calvert Village Shopping Center,

Parcel One Site Alias:

Location: West Dares Beach Road and MD Route 2 and Route

4, Prince Frederick

BMI#: MD1053

Chesapeake Beach Detachment-Naval Res

Site Alias:

Location: 5813 Bayside Road,

Chesapeake Beach

BMI#: MD1026 Grafton Jones

Site Alias: Calvert County Dump Location: 2901 Beaver Dam Road, Chesapeake Beach

BMI#: MD0058 Naval Recreation Center

Solomons

Site Alias: Naval District Washington Solomons Complex; Navreceen Solomon's

Location: Confluence of Patuxent River & Chesapeake Bay,

Solomons

BMI#: MD0062 Naval Research Lab -Chesapeake Bay Detachment Site Alias: NRL Chesapeake

Location: Route 261, Randle Cliff Beach

BMI#: MD1340

Solomon's Amphibious Training Base Site Alias:

Location: Dowell Road,

Solomons

BMI#: MD0058

USN Surface Warfare Center -

Solomon's Island

Site Alias: Location: Department of the Navy, Solomon's Island

Caroline County

BMI#: MD1842

Arden's

Site Alias: Town Cleaners
Location: 107 North 6th Street,

Denton

BMI#: MD1001

Electro-Therm Incorporated Facility

Site Alias: Location: 24562 Meeting House Road (Route 404), Denton

BMI#: MD0240

Reliance Wood Preserving

Site Alias:

Location: Industrial Park Drive,

Federalsburg

BMI#: MD0563 Roland Rigby Property

Site Alias: Location: 463 Grygo Road,

Marydel

BMI#: MD1148

Rossnan Property, Goldsboro

Site Alias:

Location: 316 Railroad Avenue,

Goldsboro

BMI#: MD1799 Southern States Site Alias:

Location: 107 Backlanding Road,

Preston

BMI#: MD0576 Sunshine Cleaners

Site Alias: Sunshine Laundry and Dry Cleaners, Reliable/Resort

Commercial Laundry

Location: Main Street Extended (101 River Road), Federalsburg

BMI#: MD1896 TLC Laundrette

Site Alias: Town and Country

Laundromat

Location: 616 Lincoln Street.

Denton

Carroll County

BMI#: MD0602 Avenue Cleaners Site Alias:

Location: 46 1/2 Pennsylvania

Avenue, Westminster

BMI#: MD0333

Bachmans Valley Landfill, Location I

Site Alias:

Location: 737 Bachmans Valley

Road, Manchester

BMI#: MD0370 Black & Decker Site Alias:

Location: 3626 Hanover Pike,

Hampstead

BMI#: MD1007 Castle Farms

Site Alias: Adjacent to Hampstead Trade Center (VCP) Location: 701 Houcksville Road,

Hampstead

BMI#: MD1312 Clearview Airport Site Alias:

Location: 526 Oaktree Road,

Westminster

BMI#: MD1819 Deer Park Landfill Site Alias: Uhler Landfill Location: 1708 Deer Park Road,

Finksburg

BMI#: MD1258

ESAB Welding & Cutting

Site Alias: All State Welding Location: 5112 Allendale Lane,

Taneytown

BMI#: MD1828 Hampstead Cleaners

Site Alias:

Location: 25 Gill Avenue,

Hampstead

BMI#: MD1441

Hampstead Trade Center Site Alias: Leister Property; adjacent to Castle Farms (BF) Location: Houcksville Road,

Hampstead

BMI#: MD0447 Hodges Landfill Site Alias:

Location: Hodges Road,

Eldersburg

BMI#: MD1076 Hoff Property Site Alias:

Location: Southeast of 1125 Poole Road, Westminster

BMI#: MD0732 Keystone Landfill Site Alias:

Location: Pennsylvania, Union

Township

BMI#: MD1516 Klees Mill Road Site Alias:

Location: 5412 S. Klees Mill

Road, Sykesville

BMI#: MD1150 Lippy Bros. Tire Dump Site Alias: Carroll County Tire Dump; Bachman Valley Tire

Dump

Location: 334 Lees Mill Road,

Westminster

BMI#: MD0332 Mil Spec Fasteners

Site Alias:

Location: 314 Hanover Pike (Route 30), Hampstead

BMI#: MD0595

Mineral Hill Naturally Occurring

Asbestos

Site Alias: Mineral Hill NOA; Mineral Hill Mining Company; Tyler Mining Company Location: Off of Route 32; Southeast of Steep Drive,

Eldersburg

BMI#: MD0577 Modern Ideal Cleaners

Site Alias:

Location: 223 East Green Street,

Westminster

BMI#: MD1420

Northrop Gruman/Springfield

Hospital Center

Site Alias: Northrop Gruman Systems Corporation Electronic Systems Sykesville Facility (7301

Sykesville Road)

Location: 6655 Sykesville Road,

Sykesville

BMI#: MD1314 Roop Farm Site Alias:

Location: Route 27 and Kate Wagner Road, Westminster

BMI#: MD0919 Southern States Grist Mill Site Alias: Serra Property Location: 7625 Main Street,

Sykesville

BMI#: MD0590 Springfield Mines Naturally Occuring Asbestos (NOA) Site Alias: Springfield Iron &

Copper Mine

Location: 900 feet Northeast of 710 Obrecht Road, Sykesville

BMI#: MD1342 Taneytown Cleaners

Site Alias: Location: 9 Middle Street.

Taneytown

BMI#: MD1694 Tronox

Site Alias: Mehring Transportation Services, LLC; Crop Production, Inc.

Location: 1221 Bruceville Road,

Keymar

BMI#: MD0798 Westminster Citgo

Site Alias:

Location: Route 140 and Englar

Road, Westminster

Cecil County

BMI#: MD0474

Anchor Marina Assessment Site Alias: Anchor Marina, Inc. Location: Iroquois Drive, North East

BMI#: MD0430

Bainbridge Naval Training Center Site Alias: Includes Bainbridge Residential Phase IA (VCP) Location: Route 222 (Bainbridge

Road), Bainbridge

BMI#: MD0431 Bainbridge Residential, Phase IA Site Alias: Part of Bainbridge Naval Training Ctr (MD-430) Location: Intersection of MD

Route 222 and Bainbridge Boulevard, Port Deposit

BMI#: MD0592 Bald Friar Quarry

Site Alias: Camp Shadowbrook Location: Camp Shadowbrook

Road, Conowingo

BMI#: MD0944 Blue Chip Products

Site Alias:

Location: 301 Singerly Avenue,

Elkton

BMI#: MD0545

Carpenters Point Proof Range Site Alias:

Location: Carpenters Point Road, Charlestown

BMI#: MD1315 Charles Baker Property

Site Alias:

Location: 2116 Blue Ball Road,

Elkton

BMI#: MD1237

Chesapeake Publishing Company

Elkton Site Alias:

Location: 601 North Bridge

Street, Elkton

BMI#: MD0318 Childs Property Site Alias:

Location: 172 Childs Road,

Childs

BMI#: MD1151 Cowentown Dump Site Alias: Duxbak, Inc.; Commander Garmet

Location: 0.5 mile west of North East on Route 7 (south side),

North East

BMI#: MD1818

Crown Display and Fireworks Co. Site Alias: Maryland Display and Fireworks

Location: RFD 4 Elkton, Elkton

BMI#: MD0313 Dwyer Property Site Alias:

Location: Route 275 and Route

549, Elkton

BMI#: MD0433 Elkton Farm

Site Alias: Includes Herron Farm Area 1, Area 2, Area 3, Area 4

(VCP) Location: 183 Zeitler Road,

Elkton

BMI#: MD0533 Elkton Farm Firehole

Site Alias: Part of Herron Area 3

(VCP)

Location: Zeitler Road, Elkton

BMI#: MD0761

Elkton Farm Unit 4 Site Alias: Part of Elkton Farm

(MD-433) Location: 183 Zeitler Road,

Elkton

BMI#: MD0294

GE Railcar Repair Services

Site Alias: Stauffer Chemical

(MD-099)

Location: 505 Blue Ball Road,

Elkton

BMI#: MD0570

Globe Fireworks/Bacon Hill Site Alias: Interstate Fireworks, Eagle Fireworks, Beacon Hill, Brooks Pyrotechnics Location: Route 7 near Elk Neck State Forest, North East

BMI#: MD1279 Herron Area 1

Site Alias: Part of Elkton Farm

(MD-433)

Location: Herron Farm, portion west of Laurel Run, Elkton

BMI#: MD0748 Herron Area 2

Site Alias: Part of Elkton Farm

(MD-433)

Location: Herron Farm, portion north of Zeitler Road, Elkton

BMI#: MD0749 Herron Area 3

Site Alias: Part of Elkton Farm (MD-433); Includes Elkton Farm Firehole (PA/SI/FUDS)

Location: Herron Farm, portion south of Zeitler Road, Elkton

BMI#: MD0450 Hopkins Quarry Site Alias:

Location: Hopkins Quarry Road and Route 222, Port Deposit

BMI#: MD0984

Ionics/Perelli Cable (off-site

plume) Site Alias:

Location: Adjacent to 801 Elkton

Boulevard, Elkton

BMI#: MD0372

IP Inc.

Site Alias: Isocyanate Products,

Inc

Location: 505 Blue Ball Road, Triumph Industrial Park, Elkton

BMI#: MD0541 Keystone Fireworks

Site Alias:

Location: 1687 East Old Philadelphia Road, Elkton

BMI#: MD0857 LH Cleaners Site Alias:

Location: 115 Railroad Ave,

Elkton

BMI#: MD0582 Maryland Assemblies Site Alias: Champion Company, Inc.: MDASM: 103 and 107

Remington Road

Location: 683 Dr. Jack Road,

Port Deposit

BMI#: MD0537 Maryland Cork Site Alias:

Location: Trinco/Triumph Industrial Park, P.O. Box 126,

Elkton

BMI#: MD0033

Maryland Sand, Gravel and Stone Site Alias: Sand, Gravel & Stone

(MD-085)

Location: Route 40; South of intersection of Marley Road and Nottingham Road, Elkton

BMI#: MD1760 Mill Creek Perchlorate Site Alias: Route 7 Perchlorate Study, Sherwood Forrest Mobile Home Park

Location: 1500-2100 blocks of Old Philadelphia Road, Elkton

BMI#: MD0137

Montgomery Brothers Dump Site Alias: North East Drum Dump; Lakeside Park

Development

Location: w/s Inverness Drive,

North East

BMI#: MD1050

Morton Thiokol Ammunition Plant Site Alias: C03MD1012

Location: Triumph Industrial Park off Blue Ball Road, Elkton

BMI#: MD0386 National Fireworks Site Alias:

Location: 900-1000 Singerly

Road, Elkton

BMI#: MD0075

New Jersey Fireworks/Route 7

Dump

Site Alias: Includes Route 7 Chemical Dump (MD-075) Location: 1726 Old Philadelphia

Road, Elkton

BMI#: MD0268 Ordnance Products

Site Alias:

Location: 1079 Mechanics Valley

Road, North East

BMI#: MD0542 Patriotic Fireworks

Site Alias:

Location: 200 Patriotic Lane,

North East

BMI#: MD1152 Perryville Rail Yard

Site Alias:

Location: Front Street, Perryville

BMI#: MD1119 Port Deposit MGP Site Alias:

Location: Main Street (Route

222), Port Deposit

BMI#: MD1797

Proposed Enhanced-Use Lease

Project (The Village)

Site Alias: EUL Project; Veterans Administration Medical Center Location: Area bounded by 1st Street, Avenue D, 5th Stree, 4th Street, Avenue C, 5th Street and Avenue A, Perry Point

BMI#: MD0544

Red Toad Road Disposal Site

Site Alias:

Location: Red Toad Road, Port

Deposit

BMI#: MD0548

Reginald Thompson Property

Site Alias:

Location: Oldfield Point Road,

Elkton

BMI#: MD0075 Route 7 Chem Dump Site

Site Alias: Part of New Jersey Fireworks

Location: 1.9 miles west off

Route 40, Elkton

BMI#: MD0045 Spectron

Site Alias: Galaxy

Location: 111 Providence Road,

Elkton

BMI#: MD0600 Sun Cleaners Site Alias:

Location: 24 Buckley Avenue,

Rising Sun

BMI#: MD0100 Thiokol Corp. - Elkton

Site Alias:

Location: Trinco Industrial Park,

Elkton

BMI#: MD0762

Thiokol Motor Recovery Area Site Alias: Part of Elkton Farm

(MD-433)

Location: 183 Zeitler Road,

Elkton

BMI#: MD1477

Town of Elkton Groundwater

Study Site Alias:

Location: Multiple Addresses,

Elkton

BMI#: MD1185

Trinco Industrial Park - 18 Lots Site Alias: Cecil Industrial Park Location: 801 Blue Ball Road,

Elkton

BMI#: MD0553

Triumph Explosives Burn Pit Site Alias:

Location: Triumph/Trinco Industrial Park, Elkton

BMI#: MD1889

Triumph Explosives Industries

Site Alias: Area includes several

other sites

other sites
Location: Area bounded by MD
279, MD-213, Route 40 and
Nottingham Road, Elkton

BMI#: MD0303

Triumph Industrial Park/WL Gore Site Alias: WL Gore Left Bank;

Trinco Industrial Park

Location: Triumph Industrial Park off Blue Ball Road; 3 Blue Bal Road; P.O. Box 1130, Elkton

BMI#: MD0366 Vicon Property

Site Alias: Walnut Station; (Winsor Pointe) Walnut Hill

Station

Location: 900-1100 Singerly

Road, Elkton

BMI#: MD0536 Victory Sparkler

Site Alias: Plasticoid Company Location: 249 West High Street,

Elkton

BMI#: MD0487 Woodlawn II

Site Alias: Son of Woodlawn Location: Waibel Road, Colora

BMI#: MD0050 Woodlawn Landfill Site Alias: Associated w/ Woodlawn II (Non-ML Site) Location: One mile north of interesection of Route 275 and Route 276, Woodlawn

Charles County

BMI#: MD1758 3138 Crain Highway Site Alias: 3130-3138 Crain Highway, Dryclean Express

Location: 3130 Crain Highway, Waldorf

BMI#: MD0136 Blossom Point Field Test Area

Site Alias:

Location: Cedar Point Neck, La

Plata

BMI#: MD0261

Charles County Sanitary Landfill

Site Alias:

Location: Route 425 and Route 484, Pisgah

BMI#: MD0774 Cherry Hill/Pittman Road/Waldorf

Trailer/Cherry Pit Drum Site (Waldorf Location) Site Alias: Magnetics, Inc.; Southern Maryland Traler Rental

Location: 2690 Old Washington Road, Waldorf

BMI#: MD1377 Jameson-Harrison American Legion Post 238 & Dyson Besche

REA

Site Alias: A.C. Besche Real

Estate

Location: 15322 Prince Frederick

Road, Hughesville

BMI#: MD0064

Naval Ordance Station - Indian

Head

Site Alias: Naval Surface Warfare Center - Indian Head Location: 101 Strauss Avenue

(Route 210), Indian Head

BMI#: MD0218

Pomonkey - Control Nike W-54 Site Alias: Former Battery Control

(C03MD0243)

Location: Bumpy Oak Road,

Pomonkey

BMI#: MD0217

Pomonkey - Launch Nike W-54 Site Alias: C03MD0243 Location: Bumpy Oak Road,

Pomonkey

BMI#: MD1785 Proposed Charles County

Elementary School #22

Site Alias:

Location: 10065 Billingsley Road,

White Plains

BMI#: MD0219

Waldorf - Control Nike W44 Site Alias: C03MD0241 Location: Country Lane,

Mattawoman

BMI#: MD1882

Waldorf Station Property East Site Alias: Waldorf East; Includes Parcels 3 & 59 located on Mattawoman-Beantown Road Location: 2120 Old Washington Rd, 12492 & 12500 Substation

Rd, 2273 Mattawoman-Beantown Rd, Waldorf

BMI#: MD1881

Waldorf Station Property West Site Alias: Waldorf Gateway, Waldorf West, Waldorf Crossing, Embassy Dairy, New Community Church, J&J Logistics, Xtra Fuel

Gasoline Station

Location: 2111, 2075, 2125, 2135, 2145 Crain Highway; 12435 & 12480 Mattawoman Drive,

Waldorf

Dorchester County

BMI#: MD1825 1959 Church Creek Road

Site Alias:

Location: 1959 Church Creek

Road, Church Creek

BMI#: MD0086

Bloodsworth Archipelago - USN Site Alias: USN Bloodsworth

Archipelago

Location: Convergence of Fishing Bay, Nanticoke River and Honga

River, Dorchester

BMI#: MD1361 Cambridge, Inc. Site Alias:

Location: 105 Goodwill Road,

Cambridge

BMI#: MD1153 Connelly Container

Site Alias:

Location: 903 Woods Road,

Cambridge

BMI#: MD0854 Former Dorset Cleaners Site Alias: Stivers Property Location: 201 Green Street,

Cambridge

BMI#: MD0420 Nelson's Body Shop

Site Alias:

Location: 825 Chesapeake Drive,

Cambridge

BMI#: MD1149 Phillips Packing Site Alias:

Location: 1 Washington Street,

Cambridge

Frederick County

BMI#: MD1910 200 East Patrick Street Site Alias: Former Frederick News-Post and Former Birely

Tannery buildings Location: 200 East Patrick Street,

Frederick

BMI#: MD0804 565 East Church Street Site Alias: Frederick Painting

Company

Location: 565 East Church

Street, Frederick

BMI#: MD1154

Applied Communications Building Site Alias: Amstar Building; 270

Technology Park

Location: 5300 Spectrum Drive,

Frederick

BMI#: MD1917 Biggs Ford Solar Center Site Alias: Coronal Energy Location: 8300 Biggs Ford Road,

Walkersville

BMI#: MD0945 CSX Railyard Site Alias:

Location: C&O Canal Park near

Mile Post 55, Brunswick

BMI#: MD0202

Eastalco Aluminum Company Site Alias: Includes Catoctin

Power property

Location: 5601 Manor Woods

Road, Frederick

BMI#: MD1504

ESSROC Cement Corporation

(Well Contamination)

Site Alias:

Location: 4120 Buckeystown

Pike, Frederick

BMI#: MD1908

Former Birely Tannery Property

Site Alias:

Location: 200 East Patrick Street,

Frederick

BMI#: MD0076 Fort Detrick - USA

Site Alias: Frederick Cancer Research Center (MD-066) Location: Fort Detrick, Frederick

BMI#: MD0428 Fort Detrick Area B

Site Alias:

Location: Rosemont Avenue,

Frederick

BMI#: MD1186 Frederick Cooperative

Site Alias: Farmers Cooperative Location: 35 East South Street,

Frederick

BMI#: MD1873

Frederick Corner I (Bluegrass) Site Alias: Bluegrass Materials

Company

Location: 830, 832, 834, and 838 East South Street, Frederick

BMI#: MD1872

Frederick Corner II and Frederick Corner III (Bluegrass East) Site Alias: Wolfe Family, LLP; Romsburg Property

Location: 813 East South Street,

Frederick

BMI#: MD1348 Frederick Parcel D

Site Alias:

Location: Commerce Street and

East Street, Frederick

BMI#: MD0925 Frederick Parcel F

Site Alias:

Location: East Street and Commerce Street, Frederick

BMI#: MD1048 Frederick Parcel G

Site Alias: Includes Lot/Bean Factory (Parcel G, Lot 1)(VCP) and Frederick Revitalization I

(VCP)

Location: 5 and 11 Commerce Street, 101 and 103 East South Street, 126 South Carroll Street,

Frederick

BMI#: MD1173 Frederick Parcels J and K

Site Alias:

Location: 400-423 East Patrick

Street, Frederick

BMI#: MD0164 Frederick Town Gas

Site Alias:

Location: 350 East Church

Street, Frederick

BMI#: MD1911 Holstein Court

Site Alias: Harland Heights; Har-

Land Heights

Location: 14507-A Holstein

Court, Thurmont

BMI#: MD1916

Legore Bridge Solar Center Site Alias: Coronal Energy Location: 12386 Clyde Young

Road, Keymar

BMI#: MD0740

Lot 2, Site F (Governor William Donald Schaefer State Office)
Site Alias: Site F; Lot 2 "Site F"
Location: 101 East All Saints
Street, Lot 2, Frederick

BMI#: MD1804 Main's Heights

Site Alias: Location: West Side of Mains

Lane, North Side of Bartonsville Road, Frederick

BMI#: MD0486 Marinace Pesticide Site

Site Alias:

Location: 10919 Green Valley

Road, Johnsville

BMI#: MD1278

McHenry Property Site Alias: McHenry Auto Parts, Frederick Site I; Patrick Street

MGP

Location: 300 East Patrick Street,

Frederick

BMI#: MD1187 Middletown Fuel Depot

Site Alias:

Location: 201 South Church

Street, Frederick

BMI#: MD0060 Naval Support Facility - USN Site Alias: USN Naval Support

Facility

Location: Catoctin Mountain
National Park: Post Office Box

1000, Thurmont

BMI#: MD0066

NCI Frederick Cancer Research Site Alias: Fort Detrick (MD-076) Location: Fort Detrick, Frederick

BMI#: MD0629 North End Cleaners

Site Alias: Joe's Cleaners, Joe's North End Cleaners

Location: 413 North Market

Street, Frederick

BMI#: MD0995

Parcel J and Lot 1 of the Wayside

(Young) Property Site Alias:

Location: 400 Block on East Patrick Street, Frederick

BMI#: MD0734 Parcel K Site Alias:

Location: 400 Block of East Patrick Street, Frederick

BMI#: MD1867 Prosperity Cleaners

Site Alias:

Location: 17 West Frederick Street, Walkersville

BMI#: MD1748 Rayburn Property

Site Alias: Preserve at Long

Branch

Location: 9515 Baltimore Road,

Frederick

BMI#: MD0521 Roddy Road Dump

Site Álias: Roddy Road Corridor Location: 7914 Apples Church Road, also off of Roddy Road,

Thurmont

BMI#: MD1240

Rotorex Property, Parcel 74 Site Alias: Fedders Corporation; Monocacy Trading Center Location: 8301-B Retreat Road, Walkersville

BMI#: MD1156 Schrodel Farm Site Alias:

Location: 9234-B Reichs Ford

Road, Frederick

BMI#: MD1284

Site D-Former B & O Terminal

Site Alias:

Location: Between Carroll Creek, Carroll Street, East Street and East All Saints Street, Frederick

BMI#: MD1541 Stup's Garage Site Alias:

Location: 8052 Ball Road,

Frederick

BMI#: MD0943

Thurmont Town Wells 7 & 8

Site Alias:

Location: Apples Church Road and Roddy Road/Apples Church Road and Carroll Road, Thurmont

Garrett County

BMI#: MD0351

Harbison-Walker Refractories Company (New Savage Works) Site Alias: Clayburn Brick Yard,

Union Firebrick

Location: 16306 Bittinger Road,

Grantsville

BMI#: MD1863 Nu Way Cleaners

Site Alias: Nuway Cleaners

Oakland

Location: 111 East Center Street,

Oakland

BMI#: MD0255 Oakland Junkyard Site Site Alias: Martin's Junk Yard Location: Route 219, Oakland

BMI#: MD0271

Texas Eastern - Accident Station

Site Alias:

Location: Accident-Friendsville

Road, Accident

Harford County

BMI#: MD1887 1143 Main Street

Site Alias: Location: 1143 Main Street,

Darlington

BMI#: MD1589 627 Water Street Site Alias:

Location: 627 Water Street,

Havre de Grace

BMI#: MD0741

649 Water Street - Lot 2 Site Alias: Lawson Distributing Company; Gilbert Enterprises Location: 649 Water Street,

Havre De Grace

BMI#: MD0742

649 Water Street - Lots 1 & 3 Site Alias: Lawson Distributing Company; Gilbert Enterprises Location: 649 Water Street,

Havre De Grace

BMI#: MD0949 660 Revolution Street

Site Alias:

Location: 660 Revolution Street,

Havre De Grace

BMI#: MD0579 Aberdeen Cleaners

Site Alias: Aberdeen Cleaners and Dry Cleaners

and Dry Cleaners Location: 19 West Bel Air Avenue, Aberdeen

BMI#: MD0001 Aberdeen Dump Site Alias:

Location: 361 Michael Lane,

Aberdeen

BMI#: MD0032

Aberdeen Proving Grounds -

Edgewood Area

Site Alias: Location: Off Route 40, Aberdeen

BMI#: MD0065

Aberdeen Proving Grounds -

Michaelsville Area

Site Alias:

Location: Off Route 40. Aberdeen

BMI#: MD0301 Abingdon Landfill

Site Alias:

Location: Old Philadelphia Road

(Route 7), Abingdon

BMI#: MD1410 Ames Shopping Plaza Site Alias: Master Cleaners, Swan Creek Village Center, Villages at Swann Creek Location: 2015-2113 Pulaski Highway, Havre De Grace

BMI#: MD0460

Braxton Property Landfill

Site Alias:

Location: Bush Road and Old Philadelphia Road, Abingdon

BMI#: MD0002 Bush Valley Landfill

Site Alias: Location: Bush Road, Abingdon

BMI#: MD1255

Cleaning Solutions Group Site Site Alias: Cello Property, Cello Corporation.; Carroll Company; Sherwin-Williams Company; 1354 Old Post Road

Location: 1354 Old Post Road,

Havre De Grace

BMI#: MD0612 Clear Creek Glen Site Site Alias: Thompson Farm Location: Oldfield Point Road,

Elkton

BMI#: MD0905 Former New Pioneer Cleaners

Site Alias: Hickory Hills Surface Water Contamination

Location: 421 North Main Street.

Bel Air

BMI#: MD0839
Former Weber Farm
Site Alias: Bulle Rock; The
Paddocks at Bulle Rock; Cigar
Lp;Native Dancer Cr; Man O War
P; Affirmed Dr; Flying Ebony P
Location: Chapel Road; Bulle
Rock Pkwy; Ferdinand Dr;
Temperence Hill Wy; Master
Derby Dr; Smarty Jones Ter; War
Admiral Wy, Havre de Grace

BMI#: MD1188 Gilbert Property - 4 Parcels Site Alias: Gilbert Tank Farm; Part of 649 Water Street - Lots 1 & 3 (VCP) Location: 649 Water Street, Havre De Grace

BMI#: MD1338 Glenn Heights Site Alias: Location: Glenn Heights Subdivision off Route 40, Havre De Grace

BMI#: MD1877 Harford County Site Site Alias: Former Orchard Location: 1143 Main Street,

Darlington

BMI#: MD0037 Havre de Grace Dump

Site Alias:

Location: End of Arundel Lane,

Havre de Grace

BMI#: MD1120 Havre de Grace Fire

Havre de Grace Fireworks Site Alias: Fabrizio Property Location: North of Chapel Road,

Havre de Grace

BMI#: MD0162 Havre de Grace Plant

Site Alias: Coca Cola Garage? Location: 200 block of Juniata Street, Havre de Grace

BMI#: MD0462 Johnson Property Site Alias:

Location: Sewell Road and Bush

Road, Abingdon

BMI#: MD1157 Joppa Sand and Gravel

Site Alias: Location: West of Townewood

Drive, Joppa

BMI#: MD0609 Kroh's Cleaners

Site Alias:

Location: 15 East Pennsylvania

Avenue, Bel Air

BMI#: MD0363 Long's Septic Service

Site Alias: Location: 4019-4027-4029 Gravel

Hill Road, Havre De Grace

BMI#: MD0639 McSpadden Cleaners Site Alias:

Location: 137 North Washington

Street, Havre de Grace

BMI#: MD0123

Miller Chemical & Fertilizer Corp. Site Alias: Location: Route 136 and Route

135, Whiteford BMI#: MD1890

Mine Fields Naturally Occurring

Asbestos Site

Site Alias: Mine Fields NOA Site Location: 615 Cherry Hill Road, Street

BMI#: MD0569 Monumental Fireworks Site Alias: Possibly Havre de Grace Fireworks/Commercial

Novelty Inc.

Location: Off Post Road, Havre

de Grace

BMI#: MD0038 Mullins Landfill Site Alias:

Location: End of Mullins Road,

Havre De Grace

BMI#: MD1189 Penns Marina Site Alias:

Location: 411 Concord Street,

Havre De Grace

BMI#: MD1182 Post Road Cleaners

Site Alias: Related to MD-162 Location: 1100 Revolution Street,

Havre De Grace

BMI#: MD1798

Proposed Havre de Grace Middle

School Site Alias:

Location: 401 Lewis Lane, Havre

de Grace

BMI#: MD1190 Riegel Scrap Property

Site Alias:

Location: 514-516 Young Street,

Havre De Grace BMI#: MD0236

Scarboro Landfill Site Alias: Located on Harford

Waste Disposal Center

Location: Scarboro Road, Street

BMI#: MD1803 Starlight Cleaners

Site Alias:

Location: 113 West Bel Air

Avenue, Aberdeen

BMI#: MD0446 Union Road Dump

Site Alias:

Location: 1515 Union Road,

Aberdeen

BMI#: MD1868 Valet 1-Hour Cleaners

Site Alias:

Location: 34 North Parke Street,

Aberdeen

BMI#: MD1362 Washington Court

Site Alias:

Location: Cedar Drive,

Edgewood

Howard County

BMI#: MD1012 Calvert Ridge Site Alias:

Location: 7035, 7043, 7047 Calvert Drive, Elkridge BMI#: MD1057 Carrs Mill Landfill

Site Alias:

Location: Carrs Mill Road and Bushy Park Road, Lisbon

BMI#: MD0305 Cemetery Lane

Site Alias: Includes Cemetery

Lane West (VCP)

Location: South of intersection of Mayfield Road and Meadowridge

Road, Elkridge

BMI#: MD1013 Daedalean Inc. Site Alias:

Location: 15110 Frederick Road,

Woodbine

BMI#: MD0591 Daniels Quarry Site Alias:

Location: South of Daniels Road, near the top of a north-facing slope approximately ½ mile south of Daniels, within the Patapsco

State Pa, Ellicott City

BMI#: MD0886

Daniels Road Drum Dump

Site Alias:

Location: 2090 Daniels Road,

Ellicott City

BMI#: MD1355

Enchanted Forest Shopping

Center Site Alias:

Location: 10000-10060 Baltimore

National Pike, Ellicott City

BMI#: MD0805

Former Boise Building Materials

Distribution Site

Site Alias: Includes Annapolis Junction Town Center - Lot D; Part of Annapolis Junction Town Center; Furman Lumber Co., Golden Key Homes, K Location: 8960 Henkels Lane,

Annapolis Junction

BMI#: MD1552

Grandfather's Garden Center Site Alias: Grandfather's Nursery, Grandfather's Gardens Location: 5320 Phelps Luck

Drive, Columbia

BMI#: MD0890 Grovemont Overlook

Site Alias:

Location: Landing Road; Cole Peyton Ln; Forest Kelly Crt; Wecker Wy, Elkridge

BMI#: MD0241

Long Life Treated Wood Inc.

Site Alias:

Location: Dorsey Raceway Road,

Dorsey

BMI#: MD1614

Long Reach Village Center

Site Alias:

Location: 8775 Cloudleap Court,

Columbia

BMI#: MD1792 Meadowridge Property Site Alias: Includes Cemetery

Lane West (VCP) Location: South side of

Meadowridge Road and due west of Interstate 95, adjacent to 6510 Meadowridge Road, Elkridge

BMI#: MD1014 Merritt

Site Alias: Location: 9525 Berger Road,

Columbia

BMI#: MD1015 Rendering Plant Site Alias:

Location: Meadowridge Road; Route 100 (800 feet southwest of

MD Route 103), Elkridge

BMI#: MD1544 Ten Oaks Plaza Site Alias:

Location: 3900 Ten Oaks Road,

Glenelg

BMI#: MD1016 Vista Road Site Alias:

Location: 10613 Vista Road,

Columbia

BMI#: MD0117 W.R. Grace Washington Research Center

Site Alias: W.R. Grace Columbia

Property

Location: 7379 Route 32,

Columbia

BMI#: MD1056

Worthington Elementary School

Site Alias:

Location: 4570 Roundhill Road.

Ellicott City

Kent County

BMI#: MD1246 107 North Cross Street Site Alias: Former Park Rug & Cleaners; Admiral Cleaners Location: 107 North Cross Street,

Chestertown

BMI#: MD0198 Chestertown Gas Co.

Site Alias:

Location: 813 West High Street,

Chestertown

BMI#: MD0029

Chestertown Municipal Dump

Site Alias:

Location: South of Cromwell Clark Road, Chestertown

BMI#: MD1801

Crop Production Services -

Massey Site Alias:

Location: 12200 Massev Road.

Massey

BMI#: MD1827

Galena-Millington Landfill/Dump

Site Alice

Site Alias:

Location: Daves Hill Road,

Kennedyville

BMI#: MD0535 KDI Quarry

Site Alias: Kent Defense

Industries Pit

Location: Stockton Startt Road,

Chestertown

BMI#: MD0532 Kent Defense Industries

Ordnance Plant

Site Alias: KDI, Chestertown Ordnance Plant, Kent Defense

Ind.

Location: 800 High Street,

Chestertown

BMI#: MD0138 Laurence J. Nicholson Landfill

Site Alias: Nicholson Landfill Location: Earl Nicholson Road,

Chestertown

BMI#: MD0524

Radcliffe Drive Dump (OU-3)

Location: Radcliffe Drive,

Site Alias:

Chestertown

BMI#: MD0028

Tenneco Inc. - Chestertown Plant Site Alias:

Chestertown

Location: Route 297,

BMI#: MD0221

Tolchester - Control Site Alias: C03MD0237

Location: Tolchester Beach Road (Route 21), Tolchester

BMI#: MD0220 Tolchester - Launch Site Alias: C03MD0237 Location: Rock Hall Tolchester

Road (Route 445), Tolchester

Montgomery County

BMI#: MD0999

1200 and 1212 East West

Highway

Lube

Site Alias: Silver Spring Auto City; Werners Exxon; All Tune &

Location: 1200 and 1212 East West Highway, Silver Spring

BMI#: MD0803 13501 Layhill Road Site Alias: Indian Springs Golf Course and Resort; Poplar Run

Property

Location: 13501 Lavhill Road.

Silver Spring

BMI#: MD0827 1900 Chapman

Site Alias: Lot 14-A; Syms Corporation; Fawcett Printing Corporation; Former Haynes Lithograph Co., Holladay Tyler Printing; Holladay Prope Location: 1900 Chapman Avenue, Rockville

BMI#: MD1901 4809 Auburn Avenue Site Alias: Duron Paint Store: Sherwin Williams Paint Store Location: 4809 Auburn Avenue, Bethesda

BMI#: MD1906 5204 River Road

Site Alias:

Location: 5204 River Road.

Bethesda

BMI#: MD0782 7300-7308 Carroll Avenue

Site Alias:

Location: 7300-7308 Carroll Avenue, Takoma Park

BMI#: MD1757 8008 Wisconsin Avenue Site Alias: 8008 and 8010 Wisconsin Avenue

Location: 8004-8006 Wisconsin Avenue and 8013 Woodmont

Avenue, Bethesda

BMI#: MD1678 8621 Georgia Avenue Site Alias: Johns Hopkins Physics Laboratory

Location: 8621 Georgia Avenue,

Silver Spring

BMI#: MD1915 900 Thayer Avenue

Site Alias:

Location: 900 Thayer Avenue,

Silver Spring

BMI#: MD0068 Adelphi Laboratory Center Site Alias: Harry Diamond Laboratories

Location: 2800 Powdermill

Road, Adelphi

BMI#: MD1554 Bainbridge Bethesda Metro Site

Site Alias: Location: 7340 Wisconsin Avenue, Bethesda

BMI#: MD1773 Century Multifamily Site Alias: Fairchild Industries; Fairchild Stratos Corporation; Fairchild-Miller Coproroeation:

Fairchild Space and Defense

Corporation: G

Location: 12845, 12855, 12835, 12825. & 12815 Fairchild Drive.

Germantown BMI#: MD1017

City of Rockville Water Tower Site Alias: Talbott Street Water

Location: 200 Talbott Street,

Rockville

BMI#: MD1764 Comsat Property

Site Alias: Intelsat Technical Annex Facility; Telemetry Tracking Command and Monitoring: Satellite Control

Facility

Location: 22300 and 22021 Comsat Drive, Clarksburg

BMI#: MD0522 Conduit Road Test Site Site Alias: C03MD0345 Location: Near Clara Barton Parkway, Bethesda

BMI#: MD0409

David Taylor Research Center Site Alias: David Taylor Model Basin; Naval Surface Warfare Center Carderock Division;

NSWC Carderock

Location: Clara Barton Parkway,

Bethesda

BMI#: MD0937 Defense Mapping Agency Site Alias: Topographic Center Location: Sangamore Road,

Bethesda

BMI#: MD1018 **Embassy Plaza** Site Alias:

Location: 7272 Wisconsin Avenue, Bethesda

BMI#: MD1556

Falkland Road Residential, L.L.C. Site Alias: Falkland Chase Apartments - North Parcel Location: 1545 North Falkland Lane, Silver Spring

BMI#: MD0849 Fenwick Station

Site Alias: United States Post

Office

Location: 8616 2nd Avenue, Silver Spring

BMI#: MD1738

Former WSSC Compro Facility

Site Alias:

Location: 2201 Industrial Parkway, Silver Spring

BMI#: MD0224 Gaithersburg - Control

Site Alias:

Location: 8510 Snouffers School

Road, Gaithersburg

BMI#: MD0222 Gaithersburg -

Launch/Gaithersburg Research

Facility

Site Alias: Gaithersburg -Launch; Includes Reserve Business Center (VCP) Property Location: Off Snouffers School

Road, Gaithersburg

BMI#: MD0822

Georgetown Square Shopping

Center Site Alias:

Location: 10400 Old Georgetown

Road, Bethesda

BMI#: MD1019

Harrison Island Drum Site

Site Alias:

Location: Approximately 0.5 mile downstream from White's Ferry,

Poolesville

BMI#: MD0306 Kenneth Shumaker Dump

Site Alias:

Location: 21723 Peach Tree

Road, Barnesville

BMI#: MD0226 Laytonsville - Control Nike W93

Site Alias: Olney Nike Site; Nike W-93 Olney (C03MD0247) Location: Zion Road, Olney

BMI#: MD0947

Montgomery Concrete Site

Site Alias:

Location: 15130 Southlawn Lane,

Rockville

BMI#: MD1553

Montgomery Village Golf Course

Site Alias:

Location: 19550 Montgomery Village Avenue, Gaithersburg

BMI#: MD0775

Montrose Crossing Center

Site Alias:

Location: 12015-12099 Rockville

Pike. Rockville

BMI#: MD0813

National Park Seminary (North of

Linden Lane)

Site Alias: National Park Girls College property, VCP site is a

subset of this site

Location: North of Linden Lane.

Silver Spring

BMI#: MD0335 Naval Medical Command

Site Alias:

Location: 8901 Wisconsin Avenue, Bethesda

BMI#: MD0061

Naval Surface Warfare Center -

White Oak

Site Alias: USN Naval Surface Warfare Center White Oak

Detachment Location: 10901 New Hampshire

Avenue, Silver Spring

BMI#: MD1344 **Neutron Products**

Site Alias:

Location: 22301 Mt. Ephraim

Road, Dickerson

BMI#: MD1159 One Cherry Choke Road Site Alias: Kodak Parcel 9B, Kodak Processing Plant Location: 1 Cherry Choke Road,

Rockville

BMI#: MD1239 Park Potomac

Site Alias: Fortune Park, Wheel

of Fortune

Location: 12500 Park Potomac

Avenue, Potomac

BMI#: MD1624

Percontee Cherry Hill Road

Facility Site Alias: Contee Sand and

Gravel Company; Percontee Inc. -McCeney Tract; Pilot

Construction, Inc.; Concrete Supply Corp.

Location: 11700 Cherry Hill Road, Silver Spring

BMI#: MD1705 Piney Branch Shopping Center Site Alias: Keith's Laundromat; Dry Cleaners Flower Valet Location: 8501 Piney Branch

Road, Silver Spring BMI#: MD0731 Poplar Mill Subdivision

Park

Site Alias: Location: Poplar Avenue and New Hampshire Avenue, Takoma

BMI#: MD1426 Randolph Hills Shopping Center

Site Alias: Location: 4816-4890 Boiling Brook Parkway and 11608-11634

Boiling Brook Road, Rockville

BMI#: MD0227

Rockville - Control Site Alias: U.S. Consumer **Product Safety Commission**

(C03MD0248)

Location: 10901 Darnestown

Road, Gaithersburg

BMI#: MD0226

Rockville Launch/Gaithersburg Research Facility

Location: 770 Muddy Branch

Site Alias: Rockville - Launch (C03MD0248), W-92

Road, Gaithersburg

BMI#: MD0344

Safety Kleen Corp. - Silver Spring

Site Alias:

Location: 12164 Tech Road,

Silver Spring

BMI#: MD0865

Safeway Gasoline Station #2794 Site Alias: Damascus Citgo Service Station; Citgo Gas Station Location: 26300 Ridge Road,

Damascus

BMI#: MD1086

Sears & Roebuck Company

Warehouse Site Alias:

Location: 16401 Shady Grove

Road, Rockville

BMI#: MD0772 Seven Locks Plaza

Site Alias: Cabin John Shopping Center Parcel O; Cabin John Shopping Center Parcel A Location: 7817-7825, 7901-7973, and 7711-7749 Tuckerman Lane,

Potomac

BMI#: MD1158 Silver Spring Mega Mall Site Alias: Silver Spring Redevelopment Project (VCP) Location: Southeast corner of Georgia Avenue and Colesville Road, Silver Spring

BMI#: MD1570

Springhouse by Manor Care, Westbard Citgo I, Westbard Citgo

Location: 5101 Ridgefield Road, 5471 Westbard Avenue, 5335 Westbard Avenue, Bethesda

BMI#: MD1330

Takoma Langley Crossroads

Shopping Center

Site Alias: Langley Park SC; 1301,1305-1327, 1329-1335 University Blvd.; 1327-1337 Holton Lane; 7601-7609, 7633-7659, 7551-7553, 7663-7677 Location: 1329-1335 University Boulevard, 7601-7609, 7633-7659, 7551-7553, 7663-7677 New Hampshire Avenue, Holton Lane,

Takoma Park

BMI#: MD0860 Travilah Station

Site Alias: Travilah Grove: Rickman Property; Travilah Trading Company, Travilah Recovery Industries, Inc. Location: 14211-14219 Travilah

Road, Rockville

BMI#: MD0432

Walter Reed Army Medical Center Site Alias: Forest Glen Annex Location: 2961 Linden Lane,

Rockville

BMI#: MD0404

Walter Reed Army Medical Center

- Forest Glen Annex

Site Alias:

Location: Route 193. Wheaton

BMI#: MD0885

Weller's Cleaners Property

Site Alias:

Location: 8237 Fenton Street,

Silver Spring

BMI#: MD0765

West Farm, Parcel A (IFI Case)

Site Alias: IFI Case Location: Tech Road and Broadbirch Drive, Silver Spring

BMI#: MD1575

Westwood Shopping Center II Site Alias: 5110 Ridgefield Road Location: 5110 Ridgefield Road,

Bethesda

BMI#: MD1562

Westwood Towers and Strike

Bethesda Site Alias:

Location: 5401 Westbard Avenue and 5353 Westbard Avenue,

Bethesda

BMI#: MD1680

Wheaton Triangle Site

Site Alias: Public Parking Lot 13 Location: Reedie Drive and Grandview Avenue, Wheaton

BMI#: MD1408

White Flint Crossing Site Alias: Park Inn International,

Colonial Manor Inn

Location: 11410 Rockville Pike,

Rockville

BMI#: MD0763 **WSSC Laboratory** Site Alias: IFI Case Location: Tech Road, Silver

Spring

Prince George's County

BMI#: MD1459 12307 Conway Road Site Alias: Fred Maier Block Company: United Concrete

Products

Location: 12307 Conway Road,

Beltsville

BMI#: MD0967

1600 - 1602 University Boulevard Site Alias: OJB/1600 University

Blvd

Location: 1600 - 1602 University

Boulevard, Langley Park

BMI#: MD0359 Aggregate Industries

Site Alias:

Location: Foxley Road, Upper

Marlboro

BMI#: MD0024 Anacostia River Park Site Alias:

Location: South of Bladensburg

Road, Colmar Manor

BMI#: MD0088 Andrews Air Force Base Site Alias: USAF Andrews Air

Force Base

Location: Allentown Road; Perimeter Road, Camp Springs

BMI#: MD0790

Anti Aircraft Artillery Site/Census

Bureau

Site Alias: Suitland Federal Center (C03MD0336) Location: Silver Hill Road,

Suitland

BMI#: MD0053

Beltsville Agricultural Research

Center

Site Alias: U.S. Agricultural Center Beltsville (2 Tenants) Location: Buildings 1321 and

204, Beltsville

BMI#: MD1814 **Bevard Landfill**

Site Alias: Sandy Hill Landfill Location: Duckettstown Road.

Bowie

BMI#: MD1491

BP Station - Temple Hills Site Alias:

Location: 7101 Allentown Road,

Temple Hills

BMI#: MD0229 Brandywine - Control Site Alias: Brandywine Nike Missile Battery (C03MD0238) Location: 13400 Edgemeade

BMI#: MD1461 Brandywine - Launch

Road, Upper Marlboro

Site Alias:

Location: Candy Hill Road,

Brandywine

BMI#: MD0413

Brandywine DRMO Salvage Yard Site Alias: Brandywine Defense Reutilization and Marketing Office Location: Route 381 Brandywine

Road. Andrews

BMI#: MD0863 Calverton Shopping Center

Site Alias:

Location: Powder Mill Road and Beltsville Drive, Beltsville

BMI#: MD0902

Clevenger Corporation Property

Site Alias:

Location: 10718 Tucker Street, Beltsville

BMI#: MD0231 Croom - Control Site Alias: C03MD0239 Location: 15100 Mount Calvert Road, Upper Marlboro

BMI#: MD0228

Croom/Brandywine - Launch Site Alias: Croom/Brandywine W-

36; Brandywine - Launch

(C03MD0238)

Location: Candy Hill Road, Upper

Marlboro

BMI#: MD0124 Denese Mann Property Site Alias: National Fence Mfg Co. Inc.; Merchant Metals Location: 4301 46th Street, Bladensburg

BMI#: MD1313 Ellis Property Site Alias:

Location: 11901 Brandywine

Road, Clinton

BMI#: MD1688

Former Kiplinger Property Site Alias: Edition Apartments, Kiplinger Washington Editors, Editor's Park, Editor's Press; Prince George's Plaza Location: 3401 East West Highway and 6200 Editor's Park Drive, Hyattsville

BMI#: MD0750

Free State Shopping Center Site Alias: Free State Mall; Former Diplomat Cleaners

(15670)

Location: 15460-15700 Annapolis

Road, Bowie

BMI#: MD0427 Glendale Plant Germplasm

Quarantine Facility

Site Alias: Location: 11601 Old Pond Drive,

Glenn Dale

BMI#: MD0054 **GSA Bladensburg**

Site Alias: Location: 4125 46th Street,

Bladensburg

BMI#: MD1191 Hampton Business Park

Site Alias:

Location: Between Central Avenue and Ashwood Drive.

Landover

BMI#: MD1751 Kingdom Square Shopping

Center

Site Alias: Hampton Park;

Hampton Mall

Location: 9005 Central Avenue. Capital Heights

BMI#: MD0183 Laurel City Landfill

Site Alias:

Location: Route 198 (Fort Meade

Road), Laurel

BMI#: MD1367 Laurel Shopping Center

Site Alias:

Location: 356 Domer Avenue (at Route 1 South), Laurel

BMI#: MD1567 Laurel Town Center

Site Alias:

Location: 13344 Laurel Bowie

Road, Laurel

BMI#: MD1762 Litton Industries Site Alias: Amecon Location: 5115 Calvert Rd, College Park

BMI#: MD0976

Marlow Square Shopping Center Site Alias: One Price Cleaners

(MD1527)

Location: 4305 Saint Barnabas

Road, Temple Hills

BMI#: MD0946 Melwood Park Site

Site Alias:

Location: Melwood Park Road,

Upper Marlboro

BMI#: MD0278

Mineral Pigments Corporation Site Alias: Laporte Pigments; Rockwood Pigments NA, Inc.; Huntsman Pigments Location: 7011 Muirkirk Road,

Beltsville

BMI#: MD0896 Mr. G Cleaning Center Site Alias: Mr. "G"; Marlow Heights

Location: 4241 28th Avenue,

Temple Hills

BMI#: MD0124 National Fence Mfg Co Inc Site Alias: Denese Mann

Property (VCP) Location: 4301 46th Street,

Bladensburg

BMI#: MD0736 Naval Air Test Center Site Alias: Naval Air Warfare Center, Aircraft Division Location: Cherry Tree Crossing and Brandywine Road,

Brandywine

BMI#: MD0323 Naval Communication Unit - USN Site Alias: U.S. Naval Communication Unit

Location: Dangerfield and Commo Road, Cheltenham

BMI#: MD1749 **Naylor Station**

Site Alias: Branch Avenue

Properties

Location: 3100-3140, 3144, 3200-3206, 3300 & 3304 Branch Avenue and two unaddressed parcels, Temple Hills

BMI#: MD0495 Nazcon Concrete Site Alias: Nazcon, Inc. Location: 3408 52nd Avenue, Beltsville

BMI#: MD0355 Nelson Perrie Dump

Site Alias:

Location: 15200 Nelson Perrie

Road, Brandywine

BMI#: MD1527 One Price Cleaners (ZIPS)

Site Alias: Part of Marlow Square Shopping Center (VCP - MD0976) Location: 4333 St. Barnabas Road, Marlow Heights

BMI#: MD0852

Osborne Shopping Center Parcel

Site Alias:

Location: 7605 SW Crain

Highway, Upper Marlboro

BMI#: MD0470

Paint Branch Landfill Area #3 Site Alias: University of Maryland

Landfill

Location: Paint Branch Parkway and B&O Railroad (Univ of Maryand College Park Campus),

College Park

BMI#: MD0267

Patuxent Wildlife Research

Center Site Alias:

Location: Route 197 and Powdermill Road, Laurel

BMI#: MD0617 Peeler's Dry Cleaners Site Alias: Mercury Cleaners Location: 6227 Baltimore Avenue, Riverdale

BMI#: MD1659

Proposed Fairmount Heights High

School Site Alias:

Location: Columbia Park Road and Columbia Avenue, Hyattsville

BMI#: MD1585 SCUDERI Property Site Alias: Adjacent to Mr G's Location: 4235 28th Avenue,

Temple Hills

BMI#: MD1844 Stadium Station Site Alias:

Location: 7501 Landover Road.

Landover

BMI#: MD1045

Summerfield Extended Stay Hotel

Site Alias:

Location: Inglewood Business

Park, Landover

BMI#: MD0759

Takoma Park Shopping Center

(off-site plume) Site Alias:

Location: Adjacent to 6809-6881 New Hampshire Avenue, Takoma

BMI#: MD1041

Takoma Park Shopping Center Condominium - Land Unit 2 Site Alias: Takoma Park **Shopping Center**

Location: 6809-6881 New Hampshire Avenue, Takoma Park

BMI#: MD1236 The Brick Yard

Site Alias: Washington Brick Co, Borden Brick and Tile Co. Maryland Brick, Maryland Clay Products, General Shale Brick,

Creative Landscapin Location: 7100 Muirkirk Road.

Beltsville

BMI#: MD1427

Transport International Pool, Inc. dba GE Capital/Trailer Fleet

Services Site Alias:

Location: 6111 Sheriff Road,

Capitol Heights

BMI#: MD0904

UniFirst Corporation Facility

Site Alias:

Location: 6201 Sheriff Road,

Hyattsville

BMI#: MD0248

United Rigging and Hauling

Site Alias:

Location: 6701 Ammendale

Road. Beltsville

BMI#: MD0494 University Housing Site

Site Alias:

Location: 8000 Boteler Lane,

College Park

BMI#: MD0950 Vermiculite WRG1

Site Alias:

Location: Zonolite Co/WR Grace,

Beltsville

BMI#: MD0338

W.P. Ballard/Beltsville Industrial

Center

Site Alias: W.P. Ballard Site; W.P. Ballard & Company of Washington Property

Location: 10722 Tucker Street,

Beltsville

BMI#: MD0232

Waldorf Nike W-44 Launch Site Alias: C03MD0241 Location: Country Lane,

Mattawoman

BMI#: MD1702

West Hyattsville Metro Property Site Alias: Ginn's Office Supply; M.S. Ginn and Company Location: 5620 Ager Road.

Hyattsville

BMI#: MD1549

White Oak Petroleum Facility #24640

Site Alias:

Location: 7631 Marlboro Pike,

District Heights

BMI#: MD1099

Wildercroft Shopping Center

Site Alias:

Location: 6808-6820 Riverdale

Road, Riverdale

BMI#: MD0764

Wildercroft Shopping Center (Off-

Site Plume) Site Alias:

Location: 6808-6820 Riverdale

Road, Riverdale

BMI#: MD0998

Wilson Farm Site Alias: Redskins Stadium; Jack Kent Cooke Stadium

Location: South of Sheriff Road across from Palmer Park,

Landover

BMI#: MD0489

Zeal Scrap Tire Site Site Alias:

Location: 6205 Dowerhouse Road, Upper Marlboro

BMI#: MD1656 Zips Cleaners

Site Alias:

Location: 7215 Baltimore Avenue, College Park

Queen Anne's County

BMI#: MD1161 Banio Lane

Site Alias:

Location: 204 and 206 Banjo Lane. Centreville

BMI#: MD1800

Crop Production Services -Centreville

Site Alias: Location: 1003 Hope Road,

Centreville

BMI#: MD1352

Former Wye Mills Substation

Site Alias: Location: U.S. Route 50, north of

Route 404, Wye Mills BMI#: MD1253

Grasonville Food Mart

Site Alias: Location: 101 Drummer Drive,

Grasonville

Somerset County

BMI#: MD1109 Carvel Hall Site Alias:

Location: 4251 Crisfield Highway.

Crisfield

BMI#: MD1233

Chesapeake Forest Products Co.

Site Alias:

Location: 33677 Costen Road,

Pocomoke City

BMI#: MD0453

Chesapeake Wood Treating Site Alias: Chesapeake Plywood Location: Off Puncheon Landing Road, Pocomoke City

BMI#: MD0111 Crisfield City Dump Site Alias: Crisfield Dump Location: Water Street, Crisfield

BMI#: MD0193

Crisfield Light and Power Co.

Site Alias:

Location: Route 413, Crisfield

BMI#: MD0831

Former Linens of the Week

Site Alias:

Location: 407 Anne Street,

Salisbury

BMI#: MD1306 H&H Derby

Site Alias: Brown Derby Location: 30197 Deal Island Road, Princess Anne

BMI#: MD0914 Shellfish Seafood, Ltd. Site Alias:

Location: 30660 Hampden Avenue, Princess Anne

BMI#: MD0130 Westover Landfill

Site Alias: Somerset Landfill Location: Arden Station Road.

Westover

St. Mary's County

BMI#: MD0754

Former Thiokol Chemical (PB II,

LLC)

Site Alias: Part of Thiokol -Mechanicsville (MD-101) Location: Southeast side of Friendship School Road and west of Route 235. Mechanicsville

BMI#: MD0589 Leonardtown Cleaners

Site Alias:

Location: 41650 Fenwick Street,

Leonardtown

BMI#: MD1058 Leonardtown SHA Site Alias:

Location: South of intersection of

Route 5 and Route 243,

Leonardtown

BMI#: MD1147 Leonardtown Wharf

Site Alias:

Location: South end of Washington Street, Leonardtown

BMI#: MD0792 Lexington Park Site Site Alias:

Location: Great Mills Road, South Coral Drive, Tulagi Place and Three Notch Road, Lexington

BMI#: MD1856 Modern Cleaners Site Alias: Charlie Garner's Modern Cleaners, Royal Cleaners

Location: 21779 Tulagi Place,

Lexington Park

BMI#: MD1864 Park Hall Dump Site Alias:

Location: Point Lookout Road and Old Hermanville Road, Park

Hall

BMI#: MD0057

Patuxent River Naval Air Station

Site Alias:

Location: On Cedar Point at confluence of Patuxent River and Chesapeake Bay; Butt Rifle Rand Landill, Lexington Park

BMI#: MD1391

St. Inigoes (NICE East) / Val Electronics Sys Eng Act - USN Site Alias: NAS Patuxent River Webster Field Annex

Location: Beachville Road, St

Inigoes

BMI#: MD0101 Thiokol - Mechanicsville Site Alias: Includes Former Thiokol Chemical (PB II,

LLC)(VCP)

Location: 26100 Friendship School Road, Mechanicsville

BMI#: MD0640

U.S. Navy Torpedo Test Range

(NTTR)

Site Alias: Part of Harry Lundeberg School and the Paul Hall Center

Location: 17270 Piney Point

Road, Piney Point

BMI#: MD0324

USN Naval Electronics Sys Eng

Act Site Alias:

Location: Villa Road off Route 5,

St. Inigoes

Talbot County

BMI#: MD1752 **Blizzard Property** Site Alias: Former SHA Cordova

Storage Yard

Location: Lewistown Road,

Cordova

BMI#: MD1192

Cordova Elementary School

Site Alias:

Location: Church Street (Route 309) and Skipton Cordova Road,

Cordova

BMI#: MD0415

Doc National Marine Fisheries

Serv Site Alias:

Location: South Morris Street

Ext, Oxford

BMI#: MD1885

Former Black and Decker, Inc.

Site Alias:

Location: 28721 Glebe Road,

Easton

BMI#: MD1249

Former SHA Eastern Regional

Lab

Site Alias: SHA Eastern Regional

Lab

Location: 7857 Ocean Gateway.

Route 50, Easton

BMI#: MD1759 Glebe Park Drive

Site Alias: Airport Industrial Park, Glebe Park Industrial Park Location: Glebe Park Drive at

Airpark Drive, Easton

BMI#: MD1829 **Hubbard Cleaners**

Site Alias: Riverside Cleaners Location: 210 N Talbot Street, St.

Michaels

BMI#: MD0597

Louis Charlie/Merrimac Cleaners

Site Alias:

Location: 106 - 108 North Washington Street, Easton

BMI#: MD1717 Mansfield Septic

Site Alias: Wastewater Recycling,

Location: 9786 Klondike Road,

Easton

BMI#: MD1193 **Tidewater Tractor**

Site Alias: Location: Route 50, south of Route 404, Wye Mills

Washington County

BMI#: MD0633

Anderson Co. Dry Cleaners Site Alias: Anderson Cleaners Location: 104 - 108 East Washington Street, Hagerstown

BMI#: MD0302

Central Chemical - Hagerstown

Site Alias:

Location: 705 Mitchell Avenue.

Hagerstown

BMI#: MD1061

CSX Roundhouse Property

Site Alias:

Location: 300 South Burhans

Boulevard (Route 11),

Hagerstown

BMI#: MD0056

Fairchild Republic Co. Plant 11 Site Alias: Main Plant Complex,

Air Force Plant #11 (C03MD0376); Fairchilde Industries; Fairchild Republic Location: 18434 Showalter Road,

Hagerstown

BMI#: MD1062

Former Municipal Electric Light

Site Alias: Hagerstown MELP Location: Intersection of Mt. Aetna Road and South Eastern Boulevard, Hagerstown

BMI#: MD0482 Fort Ritchie - U.S. Army

Site Alias:

Location: Fort Ritchie Road,

Cascade

BMI#: MD0350

Genuine Parts Co - Raylock DIV

Site Alias: Location: 100 Raylock Drive,

Hancock

BMI#: MD1021

Greenbriar State Park Site Alias:

Location: Old Boonsboro Mountain Road, Boonsboro

BMI#: MD1767 GTS-Welco Property

Site Alias:

Location: 400 West Memorial Blvd, Hagerstown

BMI#: MD1094

Hagers Shoe (Cannon Shoe

Factory) Site Alias:

Location: 148 West Franklin Street, Hagerstown

BMI#: MD0341 Hagerstown - Broadfording Road

Site Alias:

Location: Cearfoss Road and Broadfording Road, Hagerstown

BMI#: MD0194

Hagerstown American Light and

Heat Co. Site Alias: MD-194; MD-247 Location: Sycamore Street and

Smith Street, Hagerstown

BMI#: MD0246

Hagerstown Light and Heat -

Locust St. Site Alias:

Location: South Locust Street.

Hagerstown

BMI#: MD0247

Hagerstown Light and Heat -Washington Street Site Alias: See MD-194 (Hagerstown American Light &

Heat)

Location: West Washington

Street, Hagerstown

BMI#: MD1689 Hagerstown Plant Site

Site Alias: Pangborn Corporation; Carorundum; Kennecott; Standard Oil of Ohio; Sullivan

Associates

Location: 580 Pangborn Boulevard, Hagerstown

BMI#: MD1836 Peter Pan Cleaners

Site Alias:

Location: 31, 37, 68, East Baltimore Street, Hagerstown

BMI#: MD0637

Pottorf's/Keefauver Cleaners

Site Alias:

Location: 1096 South Potomac

Street, Hagerstown

BMI#: MD1088 University of Maryland -Hagerstown Center Site Alias: Baldwin House Location: 35-46 West Washington Street & 25.5-27 Franklin Street, Hagerstown

Wicomico County

BMI#: MD1476 2214 West Zion Road Site Alias:

Location: 2214 West Zion Road,

Salisbury

BMI#: MD0243

Atlantic Wood Industries

Site Alias:

Location: 28114 Old Eden Road,

Fruitland

BMI#: MD1229 Barr International, Inc.

Site Alias:

Location: 2407 North Salisbury Boulevard (U.S. Route 13 North),

Salisbury

BMI#: MD0275 Dresser Industries

Site Alias:

Location: 124 College Avenue,

Salisbury

BMI#: MD0601

Elite/Freestate/Star Cleaners Site Alias: 3 South 1st Street Location: 3 South First Street,

Delmar

BMI#: MD0044

Koppers Co. - Salisbury

Site Alias:

Location: Quantico Road,

Salisbury

BMI#: MD1108 Lester Garage Site Alias:

Location: 28441 Old Quantico

Road, Salisbury

BMI#: MD0660 Old Fruitland Dump Site Alias: Fruitland Dump Location: Slab Bridge Road,

Fruitland

BMI#: MD1247

Plymouth Tube Company

Site Alias:

Location: 2000 Industrial Parkway, Salisbury

BMI#: MD0793

Salisbury City Yard/North Prong Site Alias: City of Salisbury Department of Public Works; State Roads Commission; SHA Location: 400 2 West Isabella

Street, Salisbury

BMI#: MD0163 Salisbury Town Gas

Site Alias:

Location: 520 Commerce Street,

Salisbury

BMI#: MD1756 Soft Touch Property

Site Alias:

Location: 677 South Salisbury

Boulevard, Salisbury

Worcester County

BMI#: MD0186 Berlin Landfill Site Alias:

Location: Flower Street and Seahawk Road, Berlin

BMI#: MD1137 Byrd Park Site Alias:

Location: River Street, Snow Hill

BMI#: MD0875 Golden Pride Site Alias:

Location: Northwest of Route 12 and Stockton Road, Stockton

BMI#: MD1531

Highlander Center Laundromat Site Alias: Hylander Laundry Property; 1321 Market Street Location: Intersection of Market and 14th Streets, Pocomoke

BMI#: MD0598

Hoffman/Venable Cleaners

Site Alias:

Location: 206 Williams Street,

Berlin

BMI#: MD0801

Judlee Avenue Lift Station

Site Alias:

Location: Judlee Avenue, Ocean

City

BMI#: MD1602

Morris Mill Trichloroethylene Contamination (TCE)

and Morris Prong, Salisbury

Site Alias: Salisbury TCE Site Location: 350-acres bounded by Morris Mill Pond, South Division Stree, Tony Tank Creek, Coulbourn Mill Road, Route 13

BMI#: MD1055 Tri-State Oil Site Alias:

Location: 303-305 East Market

Street, Snow Hill

BMI#: MD1869 Victory Cleaners Site Alias:

Location: 218 Cedar Street,

Pocomoke City

BMI#: MD0525 Whaley Farm Site Alias: C03MD1024

Location: 10841 Hayes Landing

Road, Berlin

APPENDIX H Brownfield Master Inventory List – Archive Sites

ALLEGANY COUNTY

BMI#: MD0458 Aetna Lumber Site Alias:

Location: Route 220 - 7 Miles South/Southwest of Cumberland,

Cumberland

BMI#: MD1259

Allegany Technology, Inc. Site Alias: SI Technologies, Vishay

SI Technologies

Location: 11400 Pittsburg Plate Glass Road (Mexico Farms

Industrial Park)

Glass Road (Mexico Farms Industrial Park), Cumberland

BMI#: MD0952 Country Club Mall

Site Alias: Location: 1262 Vocke Road,

Lavale

BMI#: MD0195

Cumberland Gas Light Company

Location: 200-214 North Mechanic

Street, Cumberland

BMI#: MD0915

Former PPG - Works No. 7 (Pittsburg Plate Glass)

Site Alias: PPG Industries/Mexico

Farms Industrial Park

Location: 11601 Pittsburg Plate Glass Road, Cumberland

BMI#: MD0328 Lavale Warehouse Fire Site Alias: Former Surplus City Facility: Boughman Surplus Location: 1210 National Highway,

Lavale

BMI#: MD0122 Midland Sunoco Station

Site Alias:

Location: 14823 Broadway Avenue, SW. Midland

BMI#: MD0339

Precise Metals & Plastics, Inc.

(Cumberland Division)

Site Alias:

Location: Day Road SE (in Mexico

Farms Industrial Park),

Cumberland

BMI#: MD0457 Willison Oil Co. Site Alias:

Location: Baltimore Pike, Route 2

Box 101, Cresaptown

ANNE ARUNDEL COUNTY

BMI#: MD0756

1919 West Street, Annapolis

Site Alias: Cleaning by Riley Location: 1919 West Street, 1923 West Street, 1925 West Street, 9 Lee Street, Dorsey Street,

Annapolis

BMI#: MD1378

203 Eastern Avenue, Parcel 785

Site Alias:

Location: 203 Eastern Avenue.

Annapolis

BMI#: MD1481

7246 Mockingbird Circle Site Alias:

Location: 7246 Mockingbird Circle,

Glen Burnie

BMI#: MD1891 74 Mayo Road

Site Alias: AJ Nealy Auto; Former

American Transmission Location: 74 Mayo Road,

Edgewater

BMI#: MD1482 803 Swift Road Site Alias:

Location: 803 Swift Road.

Pasadena

BMI#: MD0452 A.S. Pearmon Site Alias:

Location: 1270 Hardy Road,

Arnold

BMI#: MD1262

Admiral Cleaners Exchange

Property Site Alias:

Location: 10 Taylor Avenue,

Annapolis

BMI#: MD0353 Alco-Gravure Inc.

Site Alias: Quebecor Printing, Inc.;

Maxwell Communication Location: 7364 Baltimore

Annapolis Boulevard, Glen Burnie

BMI#: MD1298 Alliant Techsystems,

Inc./Windermere Group, LLC

Site Alias:

Location: 2000 Windermere Court,

Annapolis

BMI#: MD0104

Ametek Inc. - Special Filaments

Div.

Site Alias: Ketema Inc; Specialty Filaments; Part of IEI (VCP) Location: 8335 Telegraph Road,

Odenton

BMI#: MD0141 Annapolis Plant

Site Alias: Annapolis Gas & Light

Company

Location: Calvert Street and St. John Street, Annapolis

BMI#: MD0911 Annapolis Town Center at Parole/Parole Shopping Center

Site Alias: Includes PNC Bank

Location: Riva Road and Forest

Drive, Annapolis

BMI#: MD0035 Anne Arundel County Landfill Site Alias: Glen Burnie Convenience Center

Location: 100 Dover Road, Glen

Burnie

BMI#: MD1135 Arundel Plaza

Site Alias: Sears, PoFolks Restaurant, Sears Automotive Location: 6650 Governor Ritchie

Highway, Glen Burnie

BMI#: MD1171 Baymeadow Property

Site Alias: Martin Marietta; Gould

Electronics

Location: 6711 Baymeadow Road,

Glen Burnie

BMI#: MD0938 Belle Grove Property

Site Alias:

Location: 4800 Belle Grove Road.

Baltimore

BMI#: MD1621

Belle Grove Road Community (Regional GW Contamination)

Site Alias:

Location: Belle Grove Road & Thomas Avenue, Baltimore

BMI#: MD1392

Bert Jabins Eastport Yacht Yard

Site Alias:

Location: 726 Second Street,

Annapolis

BMI#: MD1730

BMW of Annapolis & Mini of

Annapolis Site Alias:

Location: 25 Old Mill Bottom Road,

Annapolis

BMI#: MD1618 Brandon Woods II

Site Alias:

Location: 7629 Gambrills Cove

Road, Curtis Bay

BMI#: MD0480

Cherry Hill/Pittman Road/Waldorf Trailer/Cherry Pit Drum Site B

(Pittman Location) Site Alias: A-1 Transfer;

Magnetics, Inc.

Location: 701 Pittman Road,

Baltimore

BMI#: MD1212 Cleaning By Riley

Site Alias: Annapolis Town Center at Parole - Annex Property Location: 2060-2072 Somerville

Road, Annapolis

BMI#: MD0891 Concorde Circle/Lot 6

Development

Site Alias: Concorde Circle Phase Il Development; Airport Square

Technology Park

Location: Concorde Circle,

Linthicum Heights

BMI#: MD1725

Cromwell Fields Shopping Center Site Alias: Carousel Cleaners Location: 7389 Baltimore-Annapolis Boulevard (Intersection with Dorsey Road), Glen Burnie

BMI#: MD0204

David Taylor/Annapolis - Control

Site Alias: C03MD0236

Location: 640A Broadneck Road, Annapolis

BMI#: MD0206 Davidsonville - Control Nike W-25

Site Alias: C03MD0235 Location: 3789 Queen Anne Bridge Road, Davidsonville

BMI#: MD0205

Davidsonville - Launch Nike W-25

Site Alias: C03MD0235

Location: 3737 Elmer F. Hagner

Lane, Davidsonville

BMI#: MD0071

Diamond Shamrock Corp. -

Chemetals Division

Site Alias: Erachem Comilog, Inc. Location: 711 Pittman Road; 610 Pittman Road, Curtis Bay

BMI#: MD0408

Drumco Drum Dump

Site Alias: Location: 1500 Arundel Boulevard,

Baltimore

BMI#: MD0429 **EPA Central Regional Laboratory**

Site Alias:

Location: 839 Bestgate Road,

Annapolis

BMI#: MD1332

Falls Grove at Riva Trace

Site Alias: Riva Trace Baptist

Church

Location: 2990 Riva Trace

Parkway, Annapolis

BMI#: MD0768

Fila U.S.A., Inc. - Brandon Woods

Business Park Site Alias:

Location: 7630 Gambrills Cove

Road, Baltimore

BMI#: MD0365 Fresh Pond Site Alias:

Location: Forest Glen Drive, 0.25 miles north of Mountain Road,

Pasadena

BMI#: MD0178 Green Valley Road Site

Site Alias:

Location: End Of Green Valley

Road, Arnold

BMI#: MD1083 Hanover MD

Site Alias: TruGreen Landcare Location: 7135 Standard Drive,

Hanover

BMI#: MD1213 Hardaway Company

Site Alias:

Location: 325 Lokus Road,

Odenton

BMI#: MD0724 Hi-Tech Color, Inc.

Site Alias: Borden Print Ink;

Borden Chemical

Location: 1721 Midway Road,

Odenton

BMI#: MD0871 IEI Property

Site Alias: Includes Ametek Inc.

(MD-104) Property

Location: 8335 Telegraph Road,

Odenton

BMI#: MD1221

J. F. Johnson Lumber Company

Site Alias:

Location: 1901 West Street,

Annapolis

BMI#: MD1359 Jessup State Surplus

Site Alias: Maryland State Agency for Surplus Property

Location: 8037 Brook Ridge Road,

Jessup

BMI#: MD0030 Joy Boehm Landfill

Site Alias: Boehm Tire Dump Location: 1373 St. Stephens Church Road, Crownsville

BMI#: MD0928 J-World

Site Alias: Parcel 784

Location: 211/213 Eastern Avenue; 712/714 Second Street,

Annapolis

BMI#: MD1235 Kanasco Ltd. Site Alias:

Location: 6110 Robinwood Road,

Glen Burnie

BMI#: MD0780 Legion Center

Site Alias: Ag Chemical Equipment Company, Peck Printing Inc., Kakota Ryan Painting, Annapolis

Detailing

Location: 300-314 Legion Avenue, 1814 George Avenue, 1813 Margaret Avenue, Annapolis

BMI#: MD0991

Lot 1, Floodplain A&B, 1177

Patuxent Road

Site Alias: Auto Placement Center, G&H Partnership, 1179 Patuxent

Ro

Location: 1177 Patuxent Road,

Odenton

BMI#: MD1772

MAA Aviation Boulevard Property

Site Alias:

Location: 10 Amtrak Way,

Linthicum Heights

BMI#: MD1404

Maryland City Plaza Shopping

Center Site Alias:

Location: 3401-3495 Fort Meade

Road (Route 198), Laurel

BMI#: MD1140

Matlack, Inc.

Site Alias: 4801 Belle Grove Road, Former Matlack Baltimore Terminal Location: 4801 Belle Grove Road,

Brooklyn Park

BMI#: MD0070

Mid-Atlantic Wood Preservers Site Alias: Gunther's Leasing

Transport

Location: P.O. Box 58; 7457 Shipley Avenue, Harmans

BMI#: MD0081

Middletown Road Dump Site Site Alias:

Location: Middletown Road,

Annapolis

BMI#: MD1138 Mt. Tabor Road Site

Site Alias: Former Norfolk Farm; 2355 and 2359 Mt. Tabor Road Location: 2355 Mt. Tabor Road.

Gambrills

BMI#: MD1683

Nabb's Creek Marina and Yacht

Yard

Site Alias: Nabb's Creek Dock Bar & Grill, White Rocks Yacht Club,

Maurgale Marina

Location: 864 Nabbs Creek Road,

Glen Burnie

BMI#: MD0072 Nevamar Corp. Site Alias:

Location: 8339 Telegraph Road,

Odenton

BMI#: MD0421 Nova-Kote Inc. Site Alias:

Location: 7615 Energy Parkway,

Baltimore

BMI#: MD1682 Old Mill Plaza Site Alias:

Location: 657-697 Old Mill Road.

Millersville

BMI#: MD0981 P&K Cleaners

Site Alias: Glendale Well; Auto Emporium; Auto Clinic

Location: 7628 Baltimore Annapolis Boulevard, Glen Burnie

BMI#: MD0810 Park Place Development

Site Alias:

Location: Northeast of intersection of Taylor Avenue and West Street,

Annapolis

BMI#: MD0867 Patapsco Center 1 & 2 Site Alias: Patapsco Industrial

Park

Location: 805 & 809 Barkwood Court (PC 1); 801, 803 & 80A Barkwood Court (PC2), Linthicum

BMI#: MD1486 Poole Property

Site Alias: Bacon Ridge Landfill Location: Bacon Ridge Road terminus, Crownsville

BMI#: MD1533 Praxair, Inc.

Site Alias: Union Carbide Plant Location: 7350 Carbide Road,

Baltimore

BMI#: MD1429 Ridge Road Parcel

Site Alias:

Location: 7140 Ridge Road,

Hanover

BMI#: MD1385

Robinson Crossing Shopping

Center Site Alias:

MDE FY 2017 Annual Enforcement and Compliance Report

Location: 450-484 Governor Ritchie Highway, Severna Park

BMI#: MD1256 Sachs Property

Site Alias: BWI Tech Park Phase II, 1417, 1430, 1440 and 1450

West Nursery Road

Location: 802, 803, 805, 806 and 809 Pinnacle Drive, Linthicum

BMI#: MD0934

Snow Hill Lane Site Phase I Site Alias: part of Cedar Hill, Area B (MD-966); VCP Site is a Portion of Larger SML MD-201 Site Location: Abutting Snow Hill Lane,

Brooklyn

BMI#: MD1396 Snow Hill Lane Site Phase II Site Alias: Part of Cedar Lane-Land Area B (MD-966) Location: East of Cedar Hill Lane

BMI#: MD1291 Southgate Marketplace

and north of I-695, Brooklyn

Site Alias:

Location: 337 Hospital Drive, Glen

Burnie

BMI#: MD1281

Southwest Annex of Former Parole

Plaza Shopping Center

Site Alias:

Location: Riva Road, Annapolis

BMI#: MD1612

The Enclave on Spa Site Alias: Annapolis Radiator and Autobody Shop, Inc., Enterprise Rental Car, Annapolis City School Bus Depot, Maryland Recover

Impound Di

Annapolis

Location: 1023 Spa Road,

BMI#: MD1546

Turkey Point

Site Álias: Multiple Residential Properties - Paca Drive Location: Paca Drive, Edgewater

BMI#: MD0868

USG Interiors - Access Floor

Division Facility

Site Alias: FastPark2, Airport Fast

Park
Location: 786 Elkridge Landing

Road, Linthicum

BMI#: MD0041 Vectra Corp. - Odenton Site Alias: Chevron Chemical Plant; Part of Formica (VCP) Location: 8305 Telegraph Road,

Odenton

BMI#: MD1775

Wayson's Corner

Site Alias: Wayson's Motor Court

(Parcel 106, Lot 2)

Location: 1358 Marlboro Road,

Lothian

BMI#: MD1379

Yacht Enterprises Limited Partnership Properties

Site Alias:

Location: 210 Eastern Avenue; 712 and 714 Second Street,

Annapolis

BALTIMORE CITY

BMI#: MD0859

10 East North Avenue Property

Site Alias:

Location: 10 East North Avenue.

Baltimore

BMI#: MD0881 1000 Kev Highway Site Alias: Egan Marine Contractors: Patapsco River Canvas and Sails; Ryder Truck

Rental and Leasing

Location: 1000 Key Highway,

Baltimore

BMI#: MD1726

1001 North Chester Street Site Alias: Wilcox Ziegler Coal Storage Yard; Gross Coal Co.; Potomac Coal Storage Yard; Anderson Auto Sales; Wise Fuel

Location: 1001 North Chester

Street, Baltimore

BMI#: MD0802

101 West Dickman Street Site Alias: Baltimore City Department of Public Works Location: 101 West Dickman

Street. Baltimore

BMI#: MD0862 1100 Fleet Street

Site Alias: The Kimball, Tyler & Co. Barrel Factory, Kirwin & Tyler Tin Can Factory, Eishenhauer

MacLea Co.

Location: 511 South Central

Avenue, Baltimore

BMI#: MD1735 1111 Light Street Parcel

Site Alias:

Location: 1105-1117 Light Street, 1108-1110 William Street, 133-135 East Cross Street, 124-126 Weber

Street, Baltimore

BMI#: MD0837 1134 Hull Street Site Alias:

Location: 1134 Hull Street,

Baltimore

BMI#: MD1309

1200 North Charles Street

Site Alias:

Location: 1201-1229 North Charles Street, Baltimore

BMI#: MD1661

1207 South Highland Street Site Alias: Brewer's Green, LLC; Eastern Plating Company

Location: 1207 South Highland Street, Baltimore

BMI#: MD0812 121 Kane Street

Site Alias: KSP Facility; Hardware Fair, Airco School of Welding, Solfa Shoe, Frank's Pallets, Owens Brockway, Graham Packaging Location: 121 Kane Street,

Baltimore

BMI#: MD1557

1215 East Fort Avenue Property Site Alias: Phillips Foods,

McHenry Row II

Location: 1215 - 1265 East Fort

Avenue, Baltimore

BMI#: MD1110 1300 Race Street Site Alias:

Location: 1300 Race Street,

Baltimore

BMI#: MD1646 1301 Edison Highway

Site Alias:

Location: 1301 Edison Highway,

Baltimore

BMI#: MD1264

1301 South Conkling Street Site Alias: White & Herman Furniture Company; United Decorative Flower Company Location: 1301 South Conkling

Street, Baltimore

BMI#: MD1712 1325 Eastern Avenue

Site Alias:

Location: 1325 Eastern Avenue,

Baltimore

BMI#: MD1321 1400 Eastern Avenue

Site Alias:

Location: 1400 Eastern Avenue,

Baltimore

BMI#: MD1425 1411 Warner Street Site Alias: Lot J

Location: 1411 Warner Street,

Baltimore

BMI#: MD0719

1501 St. Paul Street Property

Site Alias:

Location: 1501 Saint Paul Street.

Baltimore

BMI#: MD1375 1600 -1606 Bush Street Site Alias: Former Southern

Galvanizing

Location: 1600-1606 Bush Street,

Baltimore

BMI#: MD1631 1715 Thames Street Site Alias: Rec Pier

Location: 1715 Thames Street

Wharf, Baltimore

BMI#: MD1721

1901 South Charles Street Site Alias: P. Kennedy Foundry Location: 1901 South Charles Street, Baltimore

BMI#: MD0147 1st Plant

Site Alias: MD-147

Location: 220 Guilford Avenue,

Baltimore

BMI#: MD0864 2 East Wells Street Site Alias: Industrial Sales Company, McCall Handling: Allstate Floor and Construction Co. Location: 2 East Wells Street.

1800 Patapsco Street and 1802 Patapsco Street , Baltimore

BMI#: MD1782

200 West McComas Street

Site Alias:

Location: 200 West McComas

Street, Baltimore

BMI#: MD0770 2100 Van Deman Street Site Alias: Red Star Yeast

Location: 2100 Van Deman Street, Baltimore

BMI#: MD1888 2101 Russell Street

Site Alias: Ringer Property; Texaco Service Station; Schreiber

Truck Parts Co.

Location: 2101 Russell Street,

Baltimore

BMI#: MD0972 2110 Haines Street

Site Alias:

Location: 2110 Haines Street,

Baltimore

BMI#: MD1641 2220 Langley Street

Site Alias:

Location: 2200 Langley Street,

Baltimore

BMI#: MD0887 2600 North Howard Street Site Alias: James and Lynn's Tire Service; Quality Auto Repair; Johns Tire Service, Furniture

Warehouse, Elite Laundry & Dry

Cleaning Co.;

Location: 2600 North Howard

Street, Baltimore

BMI#: MD0148

2nd Plant Site Alias: Holliday Plant, Holliday

Street Works, MD-148 Location: Saratoga Street and Holliday Street, Baltimore

BMI#: MD1084

3201 St. Paul Street

Site Alias: Location: 3201 St. Paul Street and 99 East 33rd Street, Baltimore

BMI#: MD1276

3300-3305 Childs Street and Lot 1 Site Alias: Allwaste Service, Inc. Location: 3300-3305 Childs Street.

BMI#: MD0745 3310 Childs Street

Site Alias: Alliance Material

Handling

Baltimore

Location: 3310 Childs Street,

Baltimore

BMI#: MD1577 34-40 East Randall Street Site Alias: Leatherite Cleaners,

Swift Cleaners

Location: 34-40 East Randall

Street, Baltimore

BMI#: MD1327 3508-3520 Fairfield Road Site Alias: Part of Essex Industrial Chemical/Mid-States Oil Refining Location: 3508-3520 Fairfield

BMI#: MD1054 3515 Dolfield Avenue

Road, Baltimore

Site Alias: Baltimore Auto Supply

Location: 3515 Dolfield Avenue,

Company

Baltimore

BMI#: MD1293 3545 Fairfield Road Site Alias: Tosco Site

Location: 3545 Fairfield Road, Baltimore

BMI#: MD1366

3601-3607 O'Donnell Street Site Alias: Gunther Brewery: Brewers Hill Parcel 3

Location: 3601-3607 O'Donnell Street, Baltimore

BMI#: MD1405 3800 E Biddle Street

Site Alias: Former Continental Can Company; Former Cars Site Location: 3800 E Biddle Street,

Baltimore

BMI#: MD1616

4214 Mortimer Avenue Property Site Alias: Baltimore Gas &

Electric; BGE

Location: 4214 Mortimer Avenue,

Baltimore

BMI#: MD1435 440 East Oliver Street Site Alias: Lord Baltimore Press;

1500 Greenmount Ave

Location: 440 East Oliver Street, Baltimore

BMI#: MD1257

4500 and 4504 Harford Road

Property

Site Alias: Jesse C. King, Mini

Mart

Location: 4500 and 4504 Harford

Road, Baltimore

BMI#: MD1660 4501 Curtis Avenue

Site Alias:

Location: 4501 Curtis Avenue, 1701 Benhill Avenue, Baltimore

BMI#: MD0160 4th Gas House

Site Alias: Canton Station (MD-

159)

Location: Fait Street and Lakewood Avenue (formerly Lancaster Street and Patapsco

Street), Baltimore

BMI#: MD1433

600 S. Broadway and 1640 Fleet

Street Site Alias:

Location: 600 South Broadway and 1640 Fleet Street, Baltimore

BMI#: MD1432

608 South Regester Street Site Alias: Marketplace Properties Location: 608 South Regester

Street, Baltimore

BMI#: MD1414 701 South Eden Street

Site Alias:

Location: 701 South Eden Street,

Baltimore

BMI#: MD1421 715 South Haven Street Site Alias: C. Hoffberger Co Ice Plant; Case Mason Filling Co; A&L Packaging, Westwood Chemical Location: 715 South Haven Street,

Baltimore

BMI#: MD0993

719-723, 725 & 733 Fort Avenue Site Alias: T and M Painting,

Patterns Unlimited

Location: 719-723, 725 & 733 Fort

Avenue, Baltimore

BMI#: MD1394

801 South Caroline Street Site Alias: Includes 803 S.

Caroline Street

Location: 801-857 South Caroline

Street, Baltimore

BMI#: MD1093 921/925 Fort Avenue

Site Alias: Former Maryland White

Lead Works

Location: 921 and 925 Fort

Avenue, Baltimore

BMI#: MD1409

Ackerman and Baynes, Inc.

Property

Site Alias: 4211-4215 Erdman

Avenue

Location: 4215 Erdman Avenue,

Baltimore

BMI#: MD1117

American Brewery - Brewhouse

Parcel

Site Alias: John F. Wiessner & Sons Brewing Co, Brewery Parcel Location: 1701 North Gay Street,

Baltimore

BMI#: MD0352 American Can Company

Site Alias: American National Can

Company

Location: 2400 Boston Street,

Baltimore

BMI#: MD0152 American Chemmate

Site Alias: Chemical Services
Location: 1113-1131 S. Howard

Street, Baltimore

BMI#: MD0089

American Shot and Lead Co.

Site Alias:

Location: Fayette Street and Front

Street, Baltimore

BMI#: MD1363

Amoco Baltimore Asphalt Terminal Site Alias: Part of Amoco Oil Co. (SML); Includes Biochem Location: 3901 Asiatic Avenue,

Baltimore

BMI#: MD0105 Amoco Oil Company Site Alias: Amoco Baltimore Asphalt Terminal Location: 3901 Asiatic Avenue,

Baltimore

BMI#: MD1260 Ansam Metals, Inc.

Site Alias:

Location: 1026 East Patapsco

Avenue, Baltimore

BMI#: MD0106 Armco Baltimore Works Site Alias: Partially overlaps Former Republic Steet (VCP) Location: 3501 East Biddle Street,

Baltimore

BMI#: MD1172 Baltimore Camden Yards Site Alias: U.S. Can, Alltrista, Ball

Corporation

Location: 901 West Ostend Street,

Baltimore

BMI#: MD0052

Baltimore Housing Authority

Site Alias:

Location: 222 East Saratoga

Street, Baltimore

BMI#: MD0257

Baltimore Iron and Metal

Site Alias:

Location: 3800 Newgate Road,

Pier 12, Baltimore

BMI#: MD0012 Baltimore Smelting

Site Alias: H. Landsman & Sons Location: 227 South Central

Avenue, Baltimore

BMI#: MD0051

Baltimore Steel Drum Corp.

Site Alias:

Location: 910 South Kresson

Street, Baltimore

BMI#: MD0292

Biochem Site Alias: Amoco Oil (MD-105); Amoco Balt. Asphalt (VCP) Location: 3901 Asiatic Avenue,

Baltimore

BMI#: MD0293

Biochem Management Inc.
Site Alias: Former Multichem
Corp; Delaware Hospital Service
Location: 1917 Benhill Avenue,

Baltimore

BMI#: MD1027 Birtic Property

Site Alias: Better Buildings Warehouse

Location: 107 West Heath Street, Baltimore

BMI#: MD1451 Bolton Yards Site Alias:

Location: 80 West Oliver Street and 1201 West Mount Royal

Avenue, Baltimore

BMI#: MD0273 Bruning Paint Co.

Site Alias: Part of South Haven

Properties (VCP)

Location: 601 South Haven Street,

Baltimore

BMI#: MD0613 Buck's Auto Dump

Site Alias:

Location: 2900 Waterview Avenue,

Baltimore

BMI#: MD1175

Camden Crossing (Barre Station,

Koppers Site)

Site Alias: Barre Station, Koppers

(MD-431), Parkin Street

Location: Bounded by Scott Street,

McHenry Street And Poppleton

Street, Baltimore

BMI#: MD0841

Canton Crossing Retail Site Alias: Part of Exxon Co. USA (MD-091); Standard Oil Refinery

Location: 3501/3801 Boston Street, Baltimore

BMI#: MD0840

Canton East - Lot 18 Site Alias: 1212 East Apartments;

Kane Bags and Tarps; Harbor Tool and Die Company; MG

Manufacturing Location: 1202 South East

Avenue, Baltimore

BMI#: MD0159 Canton Station Site Alias: Canton Station Gas Plant: 4th Gas Plant (MD-160)

Location: Fait Street and

Lakewood Street, Baltimore BMI#: MD0253

Capital Assay Labs

Site Alias:

Location: 2901 Whittington Avenue, Baltimore

BMI#: MD0961

Charles Village West Site Alias:

Location: 3204-3222 St. Paul Street, 3 East 33rd Street, 3203 Lovegrove Street, Baltimore

BMI#: MD1774

Chase Housing Property

Site Alias: Location: 1027 Cathedral Street, Baltimore

BMI#: MD1060

Chesapeake Paperboard Parcel 2 Site Alias: McHenry Row I Location: 1215 East Fort Avenue, Baltimore

Baltimore

BMI#: MD1269 Chevron U.S.A., Inc., Excess East Yard Property

Site Alias: Part of Chevron Texaco Baltimore (MD-143) Location: 1955 Chesapeake

Avenue, Baltimore

BMI#: MD0954 Circular Advertising (FETCHO)

Site Alias:

Location: 1500 South Monroe

Street, Baltimore

BMI#: MD0916 Clipper Industrial Park Site Alias: 3500 Clipper Road Location: 3500 Clipper Road, 2000-2015 Clipper Drive and 3501 Parkdale, Baltimore

BMI#: MD0110

Conoco Inc Baltimore Terminal

Site Alias:

Location: 3410 Fairfield Road,

Baltimore

BMI#: MD0263 Conrail Orangeville Yard

Site Alias:

Location: 6000 East Lombard Street/4400 Fayette Street,

Baltimore

BMI#: MD1280

Constellation Property - Parcel 1

Site Alias:

Location: 850 South Bond Street,

Baltimore

BMI#: MD1122

Constellation Property - Parcel A

Site Alias:

Location: 901 South Bond Street,

Baltimore

BMI#: MD1448

Constellation Property - Parcel D

Site Alias:

Location: 870-872 South Dallas Street, 900-915 South Caroline, 1500-1530 Thames Street,

Baltimore

BMI#: MD1113

Constellation Property - Parcels B and C

Site Alias:

Location: 1401/1403 and 1409 Thames Street, Baltimore

BMI#: MD0354

Continental Can Co. - USA Plant

#16

Site Alias: Part of 3800 E Biddle

Street VCP

Location: 3701 Duncanwood Lane,

Baltimore

BMI#: MD0113 Crown Central Petroleum

Site Alias:

Location: 1622/1632 South Clinton

Street, Baltimore

BMI#: MD1202

Crown Simplimatic, Inc. Facility

Site Alias:

Location: 1200 South Newkirk Street or 4623 O'Donnell Street,

Baltimore

BMI#: MD1498

CSX Property (Fort Armistead

Road)

Site Álias: Ward 25 Sec. 9 Blk

7006 Lot 10

Location: Between Fort Armistead

Road and I-695, Baltimore

BMI#: MD1325

CSX Riverside Yard (Locust Point

Terminal)

Site Alias: Includes VCP Site Riverside Shop (MD1796) Location: North of East McComas,

Baltimore

BMI#: MD1685 Dillon Street Property

Site Alias:

Location: 3900 Dillon Street,

Baltimore

BMI#: MD1736

Domain Brewers Hill Phase II/The

National Apartments

Site Alias: Part of 3601-3607 O'Donnell Street and 3701 O'Donnell Street VCP properties; Gunther Brewery Lot 6A

Location: 3607 O'Donnell Street,

Baltimore

BMI#: MD0153 Dynasurf Chemical Corp. Site Alias: Part of Fleet Eden

Garage Sites (VCP)
Location: 1411 Fleet Street,

Baltimore

BMI#: MD1398 E. J. Codd Company

Site Alias:

Location: 700 & 704 South Caroline Street, Baltimore

BMI#: MD1104

E. Stewart Mitchell Facility Site Alias: Mitchell E.S. Co.,

Mitchell Asphalt

Location: 1400 Ceddox Street and 1500 Benhill Avenue, Baltimore

BMI#: MD0379 East Federal Street Site

Site Alias:

Location: East of 3520 East Federal Street, Baltimore

BMI#: MD1862

Eastern High School Soil Sampling Site Alias: Gorsuch Avenue Study

Area

Location: Behind Eastern High School (1101 East 33rd St),

Baltimore

BMI#: MD0538

Essex Industrial Chemicals, Inc. Site Alias: Part of 3508-3520

Fairfield Road (VCP)

Location: 3520 Fairfield Road,

Baltimore

BMI#: MD0114

Estech General Chemical Co.

Site Alias:

Location: 5500 Chemical Road,

Baltimore

BMI#: MD0091 Exxon Co. USA

Site Alias: Location: 3801 Boston Street,

Baltimore

BMI#: MD0244 F. Bowie Smith & Son, Inc

Site Alias:

Location: 4500 East Lombard

Street, Baltimore

BMI#: MD1164 Fleet Eden Garage Sites Site Alias: Includes Dynasurf

(MD-153)

Location: 1401/1415, 1417/1419, 1421 Eastern Avenue; 1424, 1426, 1432 Fleet Street; 509 South Eden

Street, Baltimore

BMI#: MD0844

Former Chesapeake Paperboard

Company

Site Alias: McHenry Row I Location: 1001 East Fort Avenue,

Baltimore

BMI#: MD1446

Former Coliseum Building Site Alias:

Location: 2201 North Monroe

Street, Baltimore

BMI#: MD1205 Former Esskay Plant

Site Alias: Location: 3800 East Baltimore

Street, Baltimore

BMI#: MD1169 Former Waterford Caseworks Site Alias: 1809 Bayard Street; Former Athey Paint Company Location: 1809 Bayard Street, Baltimore

BMI#: MD0411

Fort Holabird Crime Records

Center Site Alias:

Location: Corner of Oakland Avenue and Detroit Avenue,

Baltimore

BMI#: MD0855

Four Seasons/Legg Mason Tower Site Alias: Legg Mason Office Tower and Garage, Legg Mason Tower Retail, Four Seasons Residential, Four Seasons Hotel, Four Seasons Retail Location: Block 1800 [100, 200,

Location: Block 1800 [100, 200, 300 International Drive; 700, 716 President Street; 701 Aliceanna

Street], Baltimore

BMI#: MD1043

Frankford Gardens Shopping

Center Site Alias:

Location: Frankford Avenue and

Sinclair Lane, Baltimore

BMI#: MD1754

Frederick Elementary School

Site Alias

Location: 2501 Frederick Avenue,

Baltimore

BMI#: MD0319 G & M Terminal

Site Alias: Location: 3500-3800 Asiatic

Avenue, Baltimore

BMI#: MD0866

Gateway South and Warner Street

Properties Site Alias: Includes Gateway South Phase I and Warners Street Properies VCP Sites. Maryland

Chemical Co.: Chemstation Mid-

Atlantic Location: 1501, 1525, 1551 Russell Street; 1501, 1601, 1629, 1633, 1645 Warner Street, 2119 Haines Street; 2104 Worcester

BMI#: MD1449

Gateway South, Phase I Site Alias: Maryland Chemical Co., Chemstation Mid-Atlantic; Gateway

South and Warner St Location: 1501, 1525 and 1551 Russell Street, Baltimore

Street and 2102, Baltimore

BMI#: MD1320

General Motors Site-Area A Site Alias: Anchor Freight Motors; Chesapeake Commerce Center Location: West of Broening Highway and North of Holabird Avenue, Baltimore

BMI#: MD1215 General Motors Site-Area B Site Alias: Anchor Motor Freight: General Motors Truck and Bus Location: South of Holabird Avenue and west of Broening Highway, Baltimore

BMI#: MD0729 General Motors Site-Area D Site Alias: Fort Holabird Location: East of Broening Highway and north of Keith Avenue, Baltimore

BMI#: MD0766 GP66 Building Site Alias: Camp Holabird; Fort

Holabird Location: 1901 Portal Street.

Baltimore

BMI#: MD1085 **GPA Industrial LLC**

Site Alias: Navistar International: 1901-2015 Washington Boulevard Location: 1903 Washington

Boulevard, Baltimore

BMI#: MD1566 Greenmount Avenue Property Site Alias: 1400-1412 Greenmount Avenue

Location: 1400-1428 Greenmount

Avenue, Baltimore

BMI#: MD1686 **Grundy Street Property** Site Alias: C&P Telephone

Company

Location: 910 Grundy Street,

Baltimore

BMI#: MD0753 Gunther Brewery - Parcel 10 - "Former Railroad Right-of-Way" -Northeast Portion Site Alias:

Location: Southern border of Toone Street to intersection of O'Donnell Street and South Haven Street, Baltimore

BMI#: MD1739 Gunther Brewery - Parcel 10 -"Former Railroad Right-of-Way" -

Southwest Portion Site Alias:

Location: Extends from 1300 block of South Conkling Street to the southern border of Toone Street, Baltimore

BMI#: MD1286

Gunther Brewery - Parcel 4 - "Hops

Building"

Site Alias:

Location: 1200 South Conkling

Street, Baltimore

BMI#: MD0720

Gunther Brewery - Parcel 5 - "Ale, Pilsner and Stout Building"

Site Alias:

Location: 1211 South Conkling

Street, Baltimore

BMI#: MD0721 Gunther Brewery - Parcel 6 Site Alias: Gunther Brewery Parcel 4: Easton Street

Location: 3701 O'Donnell Street,

Baltimore

BMI#: MD1289

Gunther Brewery - Parcel 7 -"Toone Street"

Site Alias: Toone Street

Location: Toone Street, Baltimore

BMI#: MD1290

Gunther Brewery - Parcel 9 -"Triangular Parcel/Parking Lot"

Site Alias:

Location: East of 1300 South Conkling Street, Baltimore

BMI#: MD1510

Gwynns Falls/Middle Branch

Arsenic Study

Site Alias: Middle Branch Study Location: Middle Branch of the Patapsco River, Baltimore

BMI#: MD0783

H.F. Miller & Son Building Site Alias: American Can Co.. Sumwalt Ice Co.; Miller Court Location: 2601 North Howard Street and 2643 Mace Street,

Baltimore

BMI#: MD1121

Harbor Point - Areas 2 and 3 Site Alias: Former Allied Signal Location: Block Street, South Caroline Street. Philpot Street and Dock Street, Baltimore

BMI#: MD0233 Highlandtown Gas

Site Alias: BGE Highlandtown

Substation

Location: 3913 Pulaski Highway,

Baltimore

BMI#: MD1511

Hollinswood Shopping Center (Former Betty Brite)

Site Alias: Betty Brite Location: 2157 West Patapsco

Avenue, Baltimore

BMI#: MD1214 Inland Leidy, Inc. Site Alias: Windsor Terminal; Inland Oil Company (IOC, Inc.) Location: 2225 Evergreen Street, **Baltimore**

BMI#: MD0283

J.W. Boarman Company, Inc Site Alias: Boarman, J.W.

Company Inc.

Location: 1421 Ridgely Street,

Baltimore

BMI#: MD0929 Kelco Property Site Alias:

Location: 4020 East Baltimore

Street, Baltimore

BMI#: MD0340 Key Highway Shipyard

Site Alias:

Location: 1101 Key Highway,

Baltimore

BMI#: MD1203

Kirk-Steiff Silver Building

Site Alias:

Location: 800 Wyman Park Drive,

Baltimore

BMI#: MD1468

Kopper Co Inc - Metal Products

Division

Site Alias: Part of Camden

Crossing (VCP)

Location: 200 Scott St, Baltimore

BMI#: MD0021

Koppers Co. Baltimore Treating

Plant Landfill Site Alias:

Location: 3100 Childs Street,

Baltimore

BMI#: MD1415 Lenmar, Inc.

Site Alias: Lenmar Lacquers Location: 150 South Calverton

Road, Baltimore

BMI#: MD1663 Lion Brothers Building

Site Alias: Globe Building; Globe

Screen Printing

Location: 873-875, 877-889 Hollins Street; 890, 892, 895 Boyd Street; 886 West Lombard Street,

Baltimore

BMI#: MD0258 Locomotive Junkyard

Site Alias:

Location: Near 6000 Chemical

Road, Baltimore

BMI#: MD0784 Lombard Street Property Site Alias: Cambrex Bioscience Location: 5901 East Lombard

Street, Baltimore

BMI#: MD0897

Lot 42, Hollander Ridge Business

Park

Site Alias: Hollander Ridge Location: 2001 62nd Street,

Baltimore

BMI#: MD0118

M&T Chemicals Inc. - Atotech Site Alias: Atotech USA, Inc. Location: 1900 Chesapeake

Avenue, Baltimore

BMI#: MD1731

Major Packaging Property

Site Alias:

Location: 3700-3800 4th Avenue,

Baltimore

BMI#: MD1078 Malt Mill Building

Site Alias: Brewers Hill East

(Brownfields Site)

Location: 3701 Dillon Street,

Baltimore

BMI#: MD1431 Marketplace East

Site Alias: Location: 607-627 South

Broadway, 614-616 South Regester Street, Baltimore

BMI#: MD1430 Marketplace West

Site Alias: Location: 604-622 South Broadway, 1621-1631 Fleet Street. 611-623 South Bethel Street, 1630

BMI#: MD1412 Marlen Trading Company Site Alias:

Location: 4101 Curtis Ave,

Aliceanna Street, Baltimore

Baltimore BMI#: MD0095

Martin Marietta Corp.

Site Alias: Location: 1130 East 30th Street,

Baltimore

BMI#: MD1644

Maryland Stadiums Site Site Alias: Camden Industrial Park:

Camden Yards Area Location: Camden Industrial Park; Camden Yards Area, Baltimore

BMI#: MD1684 Metro Cleaners Site Alias: Location: 2728 Loch Raven

Boulevard, Baltimore

BMI#: MD1039

Montgomery Park Business Center

Site Alias: Former Montgomery Ward Catalog Building Complex; 1900 Washington Blvd.; 1800 Washington Blvd Location: 1000 South Monroe Street, Baltimore

BMI#: MD0471

Morgan State University Site

Site Alias:

Location: 4101 Hillen Road,

Baltimore

BMI#: MD0823 Mr. Nifty Cleaners Site Alias:

Location: 3223 Greenmount

Avenue, Baltimore

BMI#: MD0119 MRI Corporation

Site Alias: M&T Chemicals, Inc. -MRI; 1900 Chesapeake Avenue Location: 3233 Vera Street.

Baltimore

BMI#: MD0930

National Bohemian Brewery

Site Alias:

Location: 3601 Dillon Street,

Baltimore

BMI#: MD0096

NL Industries Inc. Baltimore Metal

Plant Site Alias:

Location: 214 West Henrietta

Street, Baltimore

BMI#: MD0098

NL Industries Inc. White Lead Plt

Site Alias:

Location: 204 Spears Wharf,

Baltimore

BMI#: MD0097

NL Industries Merchants Shot

Works

Site Alias: Phoenix Shot Tower Location: 701 E Fayette Street,

Baltimore

BMI#: MD1450 Northwest Health and Rehabilitation Center Site Alias: Nursing Home or Convalescent Center; Millenium

Health

Location: 4601 Pall Mall Road,

Baltimore

BMI#: MD1771 Oldham Crossing

Site Alias:

Location: 4600 Gough St, 120 South Oldham St. 160 South

Oldham St., Baltimore

BMI#: MD1198

Overflo Warehouse Facility

Site Alias: Key Way Transport Inc, **National Brewing Company** Location: 3901 Dillon Street,

Baltimore

BMI#: MD0488

Parker Metals Decorating Inc. Site Alias: Parker Metals Site Location: 1301 South Howard

Street, Baltimore

BMI#: MD1326 Patapsco Industrial Center Site Alias: Former Harbison Walker Refractories

Location: 1200 East Patapsco

Avenue, Baltimore

BMI#: MD1423 Penn Square Site Alias:

Location: 2632-2678 Pennsylvania Avenue; 1611-1617 Clifton Avenue; 2655-2661, 2631-2649 & 2650-2656 Bruce Street, Baltimore

BMI#: MD0895 Penn Square II Property

Site Alias: Includes the eastern portion of the Penn Square

property (VCP) Location: 2614 - 2626 Pennsylvania Avneue, eastern portion of 2632 Pennsylvania

Avenue, Baltimore

BMI#: MD0249 Plating Site Site Alias:

Location: 1009 West Baltimore

Street, Baltimore

BMI#: MD1305

Point Breeze Business Center

(C1,C2,C4) Site Alias:

Location: 2400, 2500, 2501, 2510 Broening Highway (Parcel C, Lot

1,2,4), Baltimore

BMI#: MD1033

Point Breeze Business Center (C3)

Location: 2330 Broening Highway (Parcel C, Lot 3), Baltimore

BMI#: MD1201

Point Breeze Business Center

(D1,D5) Site Alias:

Location: 2200 Broening Highway (Parcel D, Lots 1 And 5), Baltimore

BMI#: MD1209

Point Breeze Business Center

(D1A) Site Alias:

Location: 2200 Broening Highway (Parcel D, Lot 1A), Baltimore

BMI#: MD1200

Point Breeze Business Center (D2)

Site Alias:

Location: 2300 Broening Highway

(Parcel D, Lot 2), Baltimore

BMI#: MD1210

Point Breeze Business Center (D3)

Site Alias:

Location: 2310 Broening Highway

(Parcel D, Lot 3), Baltimore

BMI#: MD0422

Port Liberty Industrial Center Site Alias: Port Liberty Industrial

Park

Location: 1900 Frankfurst Avenue,

Baltimore

BMI#: MD0880

Potts and Callahan Quarry Site Alias: Redland Genstar, Inc., Gwynns Falls Ready Mix, Flintkote Company, Harry T. Campbell &

Sons

Location: 2902 West Baltimore

Street, Baltimore

BMI#: MD1036 Proctor & Gamble Soap Manufacturing

Site Alias: Tide Point Location: 1422 Nicholson Street,

Baltimore

BMI#: MD1142

Pulaski Incinerator Facility

Site Alias:

Location: 6709 Pulaski Highway,

Baltimore

BMI#: MD1507

Raisin Monumental Company

Site Alias:

Location: 2000 Chesapeake

Avenue, Baltimore

BMI#: MD1220

Rhone-Poulenc Site Alias: Alcolac, Inc.; Rhodia,

Inc.: Solvav USA. Inc. Location: 3440 Fairfield Road,

Baltimore

BMI#: MD1368 Riverside Wharf

Site Alias: Main Steel (First VCP Application and BF Assessment);

1301 Boyle Street

Location: 1420 Key Highway,

Baltimore

BMI#: MD0343

Safety-Kleen Corporation Site Alias: Safety Kleen Systems,

Inc.

Location: 1448 Desoto Road,

Baltimore

BMI#: MD0245

Severn Street Station Site Alias: Includes Valspar Baltimore Plant (VCP) Location: 1400 Block Severn Street; 1700 Bayard Street,

BMI#: MD1615 SHA Storage Lot

Site Alias:

Baltimore

Location: 3510 Hawkins Point

Road, Baltimore BMI#: MD0279

Sherwin Williams Site Alias:

Location: 2325 Hollins Ferry Road,

Baltimore

BMI#: MD1639

Sinclair and Valentine, L.P. Site Alias: Flint Ink Corporation Location: 3520 East Federal

Street, Baltimore

BMI#: MD0755 South Haven Properties

Site Alias: Includes Bruning Paint

Co. (MD-273)

Location: 601 South Haven Street, Baltimore

BMI#: MD0378 Southgate Industrial Park

Site Alias:

Location: 2147 Wicomico Street,

Baltimore

BMI#: MD0751

Southside Marketplace

Site Alias: Location: 857 East Fort Avenue,

Baltimore

BMI#: MD1134

SSI Realty Corporation

Site Alias: 1201 South Paca Street Location: 710 West Ostend Street, 730 West West Street, 801-819 West West Street, Baltimore

BMI#: MD1283 Station North Townhomes

Location: 117 East Lafayette Avenue, Baltimore

Site Alias:

BMI#: MD1704 Stony Run Lot Childcare Site Site Alias: JHU Childcare Location: 200 Wyman Park Drive,

Baltimore

BMI#: MD0312 Striegel Supply

Site Alias: Location: 6001 Chemical Road,

Baltimore

BMI#: MD1195

Support Terminal Services, Inc. Site Alias: Port Liberty Industrial

Location: 1800 Frankfurst Avenue,

Baltimore

BMI#: MD1542 Swann Park Site Alias:

Location: McComas Street and

Race Street, Baltimore

BMI#: MD1402 Swann's Wharf Site Alias:

Location: 951 Fell Street.

Baltimore

BMI#: MD0390 Tank Barge #626 Site Alias:

Location: Pier 1 Clinton Street,

Baltimore

BMI#: MD0964

The Greens at Irvington Mews Site Alias: Frederick Avenue Property (4200-4400 Frederick Ave) was previous property name and address under old application. Location: 4300 Frederick Avenue,

Baltimore

BMI#: MD1411

Tidewater Yacht Service Center

Site Alias:

Location: 1020-1022 Key Highway

East, Baltimore

BMI#: MD0990

TravelCenters of America Former

Mobil Station

Site Alias: Baltimore Travel Plaza. TCA No. 216, 5400 O'Donnell

Street Cutoff

Location: 5625 O'Donnell Street,

Baltimore

BMI#: MD1651 Tune Up City

Site Alias: 703 Whitelock Street:

705 Whitelock Street

Location: 701 Whitelock Street,

Baltimore

BMI#: MD0806

Union Mill

Site Alias: Life-Like Products, Inc.;

Lifoam Manfacturing Co. Location: 1500 Union Avenue,

Baltimore

BMI#: MD0832 Union Wharf

Site Alias: The Arundel Corporation; Taylor Supply; 915

South Wolfe Street

Location: 901 South Wolfe Street,

Baltimore

BMI#: MD0760 United Iron & Metal, LLC

Site Alias:

Location: 2545 Wilkens Avenue,

Baltimore

BMI#: MD0722 Vail Street Site Alias:

Location: 5425 O'Donnell Street.

Baltimore

BMI#: MD1166 Valspar Baltimore Plant

Site Alias: Severn Street Station MGP: Chesapeake Iron Works Location: 1401 Severn Street,

Baltimore

BMI#: MD0809

Warner Street Properties Site Alias: Part of Gateway South and Warner Street; Baltimore Cedar Company, JB McNeal Paint, Oil and Varnish Works, Gordon

Carton, C.D. P

Location: 1501, 1601, 1629, 1633 and 1645 Warner Street, 2119 Haines Street, Baltimore

BMI#: MD0015

WR Grace & Co. - Davidson Chem

Div. Site Alias:

Location: 5500 Chemical Road,

Curtis Bay

BALTIMORE COUNTY

BMI#: MD1859

10100 Reisterstown Road Site Alias: Former Solo Cup Facility, Foundry Row Property Location: 10100 Reistertown

Road, Owings Mills

BMI#: MD1586

11 West Aylesbury Road Property

Site Alias: Adjacent to 1941

Greenspring Drive

Location: 11 West Avlesbury

Road, Timonium

BMI#: MD0988

1121 Berrymans Lane

Site Alias: Former Smoot's Garage

(Canby Site)

Location: 1121 Berrymans Lane,

Reisterstown

BMI#: MD1447 1400 Taylor Avenue Site Alias: Bendix, ETG

Location: 1400 Taylor Avenue,

Baltimore

BMI#: MD1607 2331 Cleanleigh Drive

Site Alias:

Location: 2331 Cleanleigh Drive,

Baltimore

BMI#: MD1878 2905 Virginia Avenue Site Alias: Snyder's Pond Property, Storm Drain Odor

Complaint

Location: 2905 Virginia Avenue,

Baltimore

BMI#: MD1866 3807 Annapolis Road Site Alias: Krauss Residence Location: 3807 Annapolis Road,

Baltimore

BMI#: MD1376 40 West Auto Park Inc. Site Alias: Friendly Lincoln Mercury; Monarch Lincoln Mercury Location: 5525 Baltimore National

Pike, Baltimore BMI#: MD1794

5 West Aylesbury Road Property

Site Alias: Social Security Administration; USF Filtration, Pall Corporation; Memtec; Filterite; SKF

Inc.

Location: 5 West Aylesbury Road,

Timonium

BMI#: MD1706 602 South Rolling Road

Site Alias:

Location: 602 South Rolling Road,

Catonsville

BMI#: MD0174 68th Street Dump/Complex

Site Alias: Colgate Pay Dump/Industrial Enterprises/Robb

Tyler Chesaco Dump

Location: 68th Street, Rosedale

BMI#: MD0874 7020 Quad Avenue Site

Site Alias:

Location: 7020 Quad Avenue,

Baltimore

BMI#: MD1860

8604 Loch Raven Boulevard

Site Alias:

Location: 8604 Loch Raven Boulevard, Ridgeleigh

BMI#: MD0744 8655 Pulaski Highway Site Alias: 8655 Pulaski Joint

Venture, LLC

Location: 8655 Pulaski Highway,

Baltimore

BMI#: MD1708 9 Melissa Court Site Alias:

Location: 9 Melissa Court, Owings

Mills

BMI#: MD1052 Air Force Plant #50 Site Alias: C03MD0377 Location: 1919 Halethorpe Avenue, Halethorpe

BMI#: MD1674 Andy Nelson's BBQ

Site Alias: Dewilton W Haslup Jr Irrevocable Trust, Dewilston W Haslup, Jr.; DW Haslup, Jr. Location: 11003-11009 York Road, Cockeysville

BMI#: MD1208

Arcade Towson/ Radio Park

Site Alias:

Location: 1220 East Joppa Road,

Towson

BMI#: MD1617 Avalon Hunt Valley

Site Alias: Hunt Valley Towne Centre, Hunt Valley Mall, Macy's,

Wal-Mart, MVP Lanes

Location: 100 Shawan Road, Hunt

Valley

BMI#: MD0448 **Back River** Site Alias:

Location: Off Beachwood Ave at

Porter Point, Essex

BMI#: MD0069

Baltimore Galvanizing Company

Inc.

Site Alias:

Location: 7110 Quad Avenue,

Rosedale

Site Alias:

BMI#: MD1162

Baltimore Goodwill Industries

Location: 4001 Southwestern Boulevard, Baltimore

BMI#: MD0175 Batavia Landfill

Site Alias: Location: 619 Batavia Farm Road,

Baltimore

BMI#: MD0388 Beachwood Estates Site Alias: Merritt Farms Waterfront; Beachwood

Development

Location: East of Morse Lane and West of Todd Point Lane,

Edgemere

BMI#: MD1230

Bell Atlantic/Hunt Valley Business

Park

Site Alias: C&P Telephone Company Facility - GLC #25780; Bell Atlantic Maintenance Building Location: 11119 McCormick Road,

Cockeysville

BMI#: MD1489 Bengie's Road

Site Alias: Lewis Davis Dump Location: Off Bengies Road,

Middle River

BMI#: MD0046 **BIO Quest** Site Alias:

Location: Schilling Circle,

Cockeysville

BMI#: MD1323 Blenheim Road Wells

Site Alias:

Location: Blenheim Road,

Jacksonville

BMI#: MD0187 **Buck Steel Drum** Site Alias:

Location: 8234 Rosebank Avenue,

Dundalk

BMI#: MD1126 Catonsville Plaza Site Alias: Brite America Cleaners/Catonsville Plaza

Cleaners

Location: 5301-5447 Baltimore National Pike, Baltimore

BMI#: MD1265 **Chadwick Cleaners**

Site Alias:

Location: 7137 Security Boulevard, Baltimore

BMI#: MD1824

Chartley Park Shopping Center

Site Alias:

Location: 2-152 Chartley Park Drive and 525 Main Street,

Reisterstown

BMI#: MD1591 Chesaco Avenue OCP

Site Alias:

Location: 1207, 1209, 1209H, 1211, 1213, 1215 Chesaco Avenue, Baltimore

BMI#: MD0747

Chesapeake Park Plaza - Block B Site Alias: Glenn L Martin Facility -

Plant 1, Lockheed Martin

Location: 2323 Eastern Boulevard, Middle River

BMI#: MD0746

Chesapeake Park Plaza - Blocks A

Site Alias: Glenn L Martin Facility -

Plant 1, Lockheed Martin

Location: 2323 Eastern Boulevard,

Middle River

BMI#: MD1714

Church Lane Shopping Center

Site Alias:

Location: 9946 York Road,

Cockeysville

BMI#: MD0315 Circuit City

Site Alias: Balcon Site Location: 6211 Rossville Boulevard, Rossville

BMI#: MD1623

Country Ridge Shopping Center

Site Alias:

Location: 1550 Country Ridge

Lane, Essex

BMI#: MD0380 Cutronics Site Alias:

Location: 1925 and 1941 Greenspring Drive, Timonium

BMI#: MD1335 **Daniels Property** Site Alias:

Location: 3504 Washington Boulevard, Halethorpe

BMI#: MD0933

Eastport Industrial Center

Site Alias:

Location: 7001 Quad Avenue,

Rosedale

BMI#: MD1098 Farboil Paint Company

Site Alias:

Location: 8200 Fischer Road,

Baltimore

BMI#: MD1416

Former Auto Repair Facility

Site Alias:

Location: 3500 Baltimore

Washington Boulevard, Lansdowne

BMI#: MD0155

Former Bausch & Lomb Diecraft

Plant Site Alias:

Location: 14600 York Road,

Sparks

BMI#: MD1317 Former Kings Cleaners Site Alias: Former AMF Joppa

Lanes

Location: 1616 - 1628 East Joppa

Road, Towson

BMI#: MD0264

Four Corners (Jacksonville)

Site Alias:

Location: Intersection of

Jarrettsville Pike, Sweet Air Road

and Paper Mill Road, Jacksonville

BMI#: MD0116

Gould Inc. Ind - Battery Div.

Site Alias:

Location: 1933 Greenspring Drive,

Timonium

BMI#: MD0213

Greenspring - Launch BA92 Site Alias: Nike Site Towson Launch (MD-412 / C03MD0246)

Location: Ridge Road,

Greenspring

BMI#: MD0951 Har Sinai Property

Site Alias:

Location: 2905 Walnut Avenue,

Greenspring

BMI#: MD1130

Highlands Corporate Office Park

Site Alias:

Location: Ridgebrook Road and

York Road, Sparks

BMI#: MD0983

Ingleside Cleaners (Off-Site Plume)

Site Alias:

Location: Adjacent to 808 Ingleside Drive, Catonsville

BMI#: MD0280 J&L Industries Site

Site Alias:

Location: 6923 Ebenezer Road,

Chase

BMI#: MD0962 Karll Property

Site Alias: Location: North Point Road (350 feet north of Lodge Farm Road),

Dundalk

BMI#: MD0845 Keywell Property

Site Alias:

Location: 7600 Rolling Mill Road,

Baltimore

BMI#: MD0285 Koppers Co. - Glen Arm

Site Alias: United Container Machinery Group

Location: 5200 Glen Arm Road,

Glen Arm

BMI#: MD0309 Leo J. Mccourt Dump

Site Alias:

Location: 4360 North Point Boulevard, Baltimore

BMI#: MD1442

Liberty Plaza Shopping Center Site Alias: Liberty Plaza; 8700 & 8710 Liberty Road, 3615

Brenbrook Drive

Location: 8730 Liberty Road NS, 8701-8725 (odd) and 8624-8632

(even) Liberty Plaza Mall, Randallstown

BMI#: MD1521 Lynch Cove Run Site Alias:

Location: 1799 Merritt Boulevard,

Dundalk

BMI#: MD0389

Maryvale Preparatory School Site Alias:

Location: 11300 Falls Road,

Brooklandville

BMI#: MD1199

Meadows Park Shopping Center

Site Alias:

Location: 6606-6658 Security

Boulevard, Baltimore

BMI#: MD0277

Metals & Residues Processing -

Marble Court Site Alias:

Location: 10107 Marble Court,

Cockeysville

BMI#: MD0276

Metals & Residues Processing -

Milford Mill Site Alias:

Location: 4400 Milford Mill Road,

Baltimore

BMI#: MD1218

Mount Wilson Facility Site Alias: Thomas Wilson Center

Location: Mount Wilson Lane. Pikesville

BMI#: MD1523 MPA MESTEK Property

Site Alias: Location: 10 Maryland Avenue,

Dundalk

BMI#: MD0444 M-V Santa Clara I

Site Alias: Location: Baltimore Harbor.

Baltimore

BMI#: MD0463 National Circuits - Pikesville Site Alias:

Location: 4 Sherwood Drive, Baltimore

BMI#: MD1470 National Circuits Inc - Pikesville

Property

Site Alias:

Site Alias: Location: Park Circle, Towson

BMI#: MD0464

National Circuits, Inc. - Timonium

Location: 108 and 110 West Timonium Road, Timonium

BMI#: MD1345

Northview Shopping Center

Site Alias:

Location: 9634 Bel Air Road, Perry Hall

BMI#: MD0238 O.H. Williamson

Site Alias: Location: Williamson Lane, 0.1 miles north of Cockeysville,

Cockeysville

BMI#: MD1701 Pikesville Retail

Site Alias: Walgreens Pikesville; Old Court Shopping Center Location: 1510 Reisterstown

Road, Pikesville

BMI#: MD0908

Pikesville Shopping Center Site Alias: Pikesville One Hour

Cleaners

Location: 1400 Reisterstown

Road, Pikesville

BMI#: MD0534 Pulaski Motors Site Site Alias: MD-534

Location: 10001 Pulaski Highway,

Middle River

BMI#: MD1457

Quad Avenue Parcels 17, 19, and

218

Location: East of 6800 Quad

Avenue, Rosedale

BMI#: MD1131

Reading/White Hall Paper Board

Site Alias: Federal Paperboard

Company

Location: Wiseburg Road and Big

Falls Road, White Hall

BMI#: MD1370

Redland Genstar- White Marsh Site Alias: White Marsh Plant, White Marsh West Plant

Location: 10300 Pulaski Highway,

White Marsh

BMI#: MD0331 Reister's Property

Site Alias: Reisterstown Village

Tract

Location: 34-36 Main Street; Junction of MD Route 30 and MD Route 40, Reisterstown

BMI#: MD1711

Reisterstown Shopping Center

Site Alias:

Location: 11989 Reisterstown

Road, Reisterstown

BMI#: MD0166 Relay Mud Slide

Site Alias:

Location: Woodland Drive and Viaduct Avenue, Relay

BMI#: MD1177

Ridgely Plaza Shopping Center

Site Alias:

Location: 1752-1776 York Road,

Lutherville

BMI#: MD0383

Robert E. Lee Park/Lake Roland

Bridge Site Alias:

Location: Railroad Marker 377+00 To Marker 440+00, Baltimore

BMI#: MD1248 Roberts Property

Site Alias: Robert's Trash

Location: 3617 East Joppa Road, Parkville

BMI#: MD1874

Rosedale Shopping Center

Site Alias:

Location: 8414 Philadelphia Road,

Rosedale

BMI#: MD1790 **Royal Cleaners** Site Alias:

Location: 7500 Windsor Mill Road,

Baltimore

BMI#: MD0349

Safety Kleen Corp - Catonsville

Site Alias:

Location: 1012 1/2 Leslie Avenue.

Catonsville

BMI#: MD0188 Security Boulevard Site

Site Alias:

Location: 1718 Belmont Avenue.

Baltimore

BMI#: MD1665 Security Station

Site Alias: Diamond Cleaners Location: 1700 North Rolling

Road, Woodlawn

BMI#: MD1535

SHA Brooklandville Central

Laboratory

Site Alias: 10615 Falls Rd Location: 2323 W. Joppa Road,

Lutherville

BMI#: MD1536

SHA Brooklandville Satelite

Storage Yard Site Alias: Salt Barn

Location: 10615 Falls Road,

Lutherville

BMI#: MD1643

SHA Halethorpe Pipe Yard Site Alias: SHA Pipe Yard Salt Barn, SHA District 4 Pipe Yard Facility

Location: 5000 Washington Boulevard, Halethorpe

BMI#: MD1222

Signode Eastern Operations/HS

Processing Inc.

Site Alias: Heidtman Steel Products Inc. Location: 4505 North Point

Boulevard/2121 Grays Road,

Baltimore

BMI#: MD0562 Simkins Industries

Site Alias: Simkins Dump Location: 201 River Road.

Catonsville

BMI#: MD0080 Smuck Dump

Site Alias: Location: 4500 Transway Road,

Lansdowne

BMI#: MD1538 Southern Maryland Oil

Site Alias: Location: ,

BMI#: MD1539 Spring Grove Hospital

Site Alias:

Location: Wade Avenue,

Catonsville

BMI#: MD0288

Sun Chemical Corp. - GPI Division

Site Alias:

Location: 42 Gwynns Mill Court,

Owings Mills

BMI#: MD1207

Texas Maintenance Yard

Site Alias:

Location: 9901 York Road,

Cockeysville

BMI#: MD1000

The Lakes at Stansbury Shores Site Alias: Johns Hopkins Property; Schaefer Industries Site Location: 8315 Stansbury Road,

Baltimore

BMI#: MD1219

Thomas Manufacturing Corporation

Location: 500 Dairy Road, Parkton

BMI#: MD0289

Thompson Steel Company Inc Site Alias:

Location: 4515 North Point Boulevard, Baltimore

BMI#: MD0820

Towson City Center Site Alias: The Investment Building; One Investment Place Location: 1 Investment Place, Towson

BMI#: MD0900 Towson Row

Site Alias: Seitz Property; Swartz

Property

Location: 10, 21, 28

Susquehanna Avenue, 305 York Road, 13, 15, 21-23-25, 27-31, 47-49 Chesapeake Avenue, 301 Washington Avenue, West Su, Towson

BMI#: MD0132

Vulcan Materials Metals Div. Site Alias: AMG Resources Corporation Location: 2415 Grays Road,

Sparrows Point

BMI#: MD1009

Walgreen Store Location #07574 Site Alias: Ingleside Cleaners,

Westview Lounge

Location: Southeast corner of Ingleside Avenue and U.S. Route 40 (Baltimore National Pike),

Catonsville

BMI#: MD1630 Ward Machinery Company Site Alias: Ward Machinery; The Ward Machinery Company Location: 10615 Beaver Dam

BMI#: MD1125

Road, Cockeysville

Westview Mall Site Alias: Former Lord Baltimore

Cleaners Location: I-695 and Route 40,

Catonsville

BMI#: MD1010 Wilkens Beltway Plaza

Site Alias:

Location: 4600 Wilkens Avenue.

Baltimore

BMI#: MD1710

Woodmoor Shopping Center -Baltimore

Site Alias: 7015-7041 Woodmoor

Shopping Center

Location: 7017 Liberty Road, Baltimore

BMI#: MD1364 Yorkridge Shopping Center

Site Alias:

Location: 30 West Ridgely Road,

Lutherville

BMI#: MD1374 Yorktowne Plaza Site Alias:

Location: 100 Block Cranbrook

Road, Cockeysville

CALVERT COUNTY

BMI#: MD1074

Chesapeake Ranch Estates Site Alias: Rousby Hall Road; Lower Compound Adjacent to Rio Grande Trail

Location: Rousby Hall Road and Rio Grande Trail, Lusby

CAROLINE COUNTY

BMI#: MD0423

Dave's Reloading and Gun Repair

Site Alias:

Location: 325 Fleetwood Road,

Denton

BMI#: MD0924

Former Famous Dry Cleaners

Site Alias:

Location: 114B South Main Street,

Federalsburg

BMI#: MD1299

Former Federalsburg Substation

Location: 616 Academy Avenue,

Route 307, Federalsburg

BMI#: MD0779

General Mills Operations, Inc. Site Alias: Former Pillsbury

Company

Location: 300 Reliance Avenue,

Federalsburg

BMI#: MD1006 Old Town Barn Site Alias:

Location: 107 East Central Avenue, Federalsburg

BMI#: MD0438

Old West Denton Dump

Site Alias:

Location: Off River Road, Denton

BMI#: MD0416

Skipjack Enterprises, Inc. Site Alias: Skipjack Chemicals Location: Route 16, south of Route

404, Denton

CARROLL COUNTY

BMI#: MD1559 1201 Poole Road

Site Alias:

Location: 1201 Poole Road,

Westminster

BMI#: MD1075

1263 Emerald Ridge Drive

Site Alias:

Location: 1263 Emerald Ridge

Drive, Westminster

BMI#: MD0345 3M National Advertising -Westminster

Site Alias:

Location: 1030 Baltimore Boulevard, Westminster

BMI#: MD1295 7520 Main Street

Site Alias: Also 7522 Main St. Location: 7520 Main Street,

Sykesville

BMI#: MD0920 **Admiral Cleaners** Site Alias:

Location: 3000 Gamber Road,

Finksburg

BMI#: MD0467

Bachman Valley Landfill - Location

Location: 1920 Bachmans Valley

Road, Manchester

BMI#: MD1485

Bachman Valley Tire Dump Site Alias: Bare/Manchester Tire

Location: 1920 Bachmans Valley

road. Manchester

BMI#: MD1176 Carrolltown Center

Site Alias: Carrolltown Mall Location: 6400 Ridge Road,

Eldersburg

BMI#: MD0142 Catalyst Research Site Álias: Hoff Property Location: 1125 Poole Road,

Westminster

BMI#: MD0190 Cranberry Run Substation

Site Alias:

Location: Old Manchester Road and B&O Railroad. Westminster

BMI#: MD1077

Joseph A. Banks Clothiers

Site Alias:

Location: 500 Hanover Pike,

Hampstead

BMI#: MD0322 Kate Wagner Landfill

Location: 1205 Old Westminster Road (site entrance), Westminster

BMI#: MD0371 Lang's Junkyard Site Alias:

Location: Hanover Pike,

Hampstead

BMI#: MD0437 Lehigh Portland Cement

Site Alias:

Location: 117 South Main Street (Route 75), Union Bridge

BMI#: MD0320

North Carroll Shopping Plaza

Site Alias:

Location: Route 30 and Brodbeck

Road, Hampstead

BMI#: MD0167 Powrmatic Site Alias:

Location: 2906 Baltimore Boulevard (MD Route 140); Industrial ParkDrive, Finksburg

BMI#: MD0478

Ray's Auto Parts E.R. Site Alias:

Location: 7571 Middleburg Road,

Detour

BMI#: MD1245 River Downs Property

Site Alias: Francis Scott Key Golf Club: former River Downs Golf

Club

Location: 1900 River Downs Drive,

Finksburg

BMI#: MD0392 Small Lab Site Site Alias:

Location: 7606 Patapsco Road,

Sykesville

BMI#: MD0357 W. Dorsey Property

Site Alias:

Location: 804 East Ridgeville Blvd,

Mt. Airy

BMI#: MD0146 Westminster Plant

Site Alias:

Location: 7-R West George Street,

Westminster

BMI#: MD0799

Westminster Shopping Center

Site Alias:

Location: Route 140 and Englar Road, Westminster

BMI#: MD0307 Wolf Hill

Site Alias: Location: 4214-4311 Wolf Hill

Road, Hampstead

CECIL COUNTY

BMI#: MD1709 601 E. Pulaski Highway

Site Alias:

Location: 601 E. Pulaski Highway,

Elkton

BMI#: MD1480

614 Otsego Street (buried drum)

Site Alias: Location: 614 Otsego Street,

Perryville

BMI#: MD0156

Back Creek Rear Range Structure

- USCG

Site Alias: USCG Back Creek

Rear Range Structure

Location: 25 feet square position at Welch Point, Chesapeake City

BMI#: MD0385

Big Elk Chapel Road Landfill

Site Alias:

Location: Big Elk Chapel Road,

Andora

BMI#: MD0027

Cecil City Landfill/Cecil County

Landfill

Site Alias: Old Elk Neck Landfill Location: East Of Old Elk Neck

Road, Elkton

BMI#: MD1495

Cecil Industrial Park Site Alias: Triumph industrial Park/Trinco Industrial Park Location: 801 Blue Ball Road,

Elkton

BMI#: MD0325

Central Chemical - Elkton

Site Alias:

Location: Trinco Industrial Park:

Zeitler Lane off Triumph Industrial Park, Elkton

BMI#: MD1662

Colora Road Wells

Site Alias: Location: 680 Colora Road, Colora

BMI#: MD0314 Crouse Bros. Excavating Inc.

Site Alias: Location: 415 West Pulaski

Highway; Route 40 & Route 279, Elkton

BMI#: MD0196

Elkton Gas Light Co.

Site Alias: Location: South Street and

Howard Street (formerly Water Street), Elkton

BMI#: MD0531

Elkton Sparkler Company

Site Alias: MD-531 Location: 22 Sparkler Lane, North

East

BMI#: MD1463

Firestone Perryville Plant

Site Alias: Ikea Industrial Park

(VCP)

Location: Firestone Road,

Perryville

BMI#: MD1268

Former PECO Elkton Service

Building

Site Alias: Peco Energy Company Location: Intersection of Bridge Street and High Street, Elkton

BMI#: MD1508 Former Ranger Station

Site Alias:

Location: 127 West Main Street,

Elkton

BMI#: MD1261 Herron Area 4

Site Alias: Herron Unit 4 Location: Herron Farm, portions north and south of Zeitler Road, west of Blue Ball Rd. Elkton

BMI#: MD0440 Hog Hill Landfill Site Alias:

Location: 758 East Old Philadelphia Road (Route 7),

Flkton

BMI#: MD1360 Ikea Industrial Park (f/k/a Woodlands-Coudon, Inc. Site) Site Alias: Woodlands-Coudon.

Inc. Site

Location: Route 7 And Woodlands

Farm Lane, Perryville

BMI#: MD0439

Ikea Industrial Park aka Occidental

Chemical Corporation

Site Alias: Firestone - Perryville Plant: Occidental Chemical Location: Firestone Road and

Route 7, Perryville

BMI#: MD1513 Intercounty Bus Lines

Site Alias:

Location: 513 S. Adams St., Havre

de Grace

BMI#: MD1144 Ionics, Incorporated

Site Alias:

Location: 801 Elkton Boulevard,

Elkton

BMI#: MD0254 Iron Hill Road Drum Site Site Alias:

Location: 117 Iron Hill Road,

Elkton

BMI#: MD0726 Jim's Car Care Site Alias:

Location: 119 Railroad Avenue,

Elkton

BMI#: MD0259 Louisa Lane Dump Site

Site Alias:

Location: Off Louisa Lane, one mile north of Old Philadelphia

Road, Charlestown

BMI#: MD0189 Malmo Farms Site Alias:

Location: 1445 Cavots Corner Road, Chesapeake City

BMI#: MD0074 Old Elkton Dump Site Alias:

Location: Jones Chapel Road, 2 miles west of Elkton, Elkton

BMI#: MD1332

Port Deposit Coal Gas Plant Site Alias: Gas House

Location: 88 S. Main Street, Port

Deposit

BMI#: MD0455 Principio Road Site Alias:

Location: 551 Principio Road,

Craigtown

BMI#: MD0369 Reeves Site Site Alias:

Location: 360/400 Marley Road,

Elkton

BMI#: MD0472 RMR/JMR Corporation

Site Alias:

Location: 655 North Bridge Street,

Elkton

BMI#: MD0099 Stauffer Chemical

Site Alias: GE Railcar Repair

Services (MD0294)

Location: 505 Blue Ball Road.

Elkton

BMI#: MD0451 Stemmers Run

Site Alias: Stemmers Run Landfill Location: Stemmers Run Road; south of Pearce Creek Bridge,

Earleville

BMI#: MD1547 Verizon Site Alias: Location: ,

BMI#: MD0402

Whittaker Trojan Yacht Company

Site Alias:

Location: 2440 Oldfield Point

Road, Elkton

BMI#: MD0337 WL Gore - Cherry Hill

Site Alias:

Location: 2401 Singerly Road,

Elkton

CHARLES COUNTY

BMI#: MD1297

Bardon, Inc. Waldorf Facility

Site Alias:

Location: 12250 Acton Lane,

Waldorf

BMI#: MD1302

Bryans Road Shopping Center

Site Alias:

Location: 3041-3145 Marshall Hall

Road, Bryans Road

BMI#: MD1886 Former Exxon #21028

Site Alias:

Location: 3110 Leonardtown

Road, Waldorf

BMI#: MD0317 **Hughesville Tire Site**

Site Alias:

Location: Gallant Green Road and Mason Crossing Road, Hughesville

BMI#: MD0394

Mattawoman Creek Site Alias: Dead Trees in a Pond Location: North of Route 225 and Route 224; 0.6 miles past corner of

Glym, Pisgah

BMI#: MD0957 Smallwood Village Shopping

Center Site Alias:

Location: 100-238 Smallwood Village Center, Waldorf

BMI#: MD0216

U.S. Naval Research Laboratory -NIKE Base (Control Site) Site Alias: NRL Waldorf Annex NIKE Battery (Control Area); Waldorf NIKE Site/W-45/Site 2 Location: 2675 Laurel Branch Drive, Waldorf

BMI#: MD0215

U.S. Naval Research Laboratory -NIKE Base (Launch Site) Site Alias: NRL Waldorf Annex (Launch Area); NIKE Site W-

45/Site 1

Location: Bensville Road, Waldorf

DORCHESTER COUNTY

BMI#: MD1791 10 Washington Street

Site Alias:

Location: 10 Washington Street,

Cambridge

BMI#: MD0299 Beulah Landfill Site Alias:

Location: Route 16, 0.5 mile southeast of Beulah, Beulah

BMI#: MD0026

Cambridge City Disposal Plant

WWTP Site Alias:

Location: 1010 Roselvn Avenue.

Cambridge

BMI#: MD0025 Cambridge Site

Site Alias: Cambridge Arundel Corporation; Part of Deep Harbour

(VCP)

Location: 311 Trenton Street,

Cambridge

BMI#: MD0165 Cambridge Town Gas

Site Alias:

Location: 402-404 Cherry Street,

Cambridge

BMI#: MD0342

Continental Can Co. - USA Plant

24

Site Alias: Location: 1 Railroad Avenue,

Hurlock

BMI#: MD1294

Deep Harbour Site Alias: Arundel Corporation, Kerr-McGee; Cambridge Site Location: West side of Cedar

Street, Cambridge

BMI#: MD0242

Eastern MD Wood Treating Site Alias: Eastern Maryland Wood

Treating Location: 5127 Clarks Canning House Road, Federalsburg

BMI#: MD1034

Eastern Shore Hospital Center

Site Alias: Location: U.S. Route 50,

BMI#: MD1883

Cambridge

Phillips Cannery Site Alias: Cambridge Furniture Company, Canning Factory F Location: 407 and 411A Dorchester Avenue, Cambridge

BMI#: MD1452

Sensata Technologies Maryland,

LLC (Airpax)

Site Alias: North American Phillips Corporation (NAPC); Phillips Technologies Airpax Protector

Group; Airpax Power Production

Prod Plant #1

Location: 807 Woods Road,

Cambridge

BMI#: MD1543

Taylor & Casson Property

Site Alias:

Location: Washington Street,

Cambridge

BMI#: MD0290 Western Publishing Co.

Site Alias:

Location: 806 Woods Road,

Cambridge

FREDERICK COUNTY

BMI#: MD1478 4014 Sigler Circle

Site Alias: Location: 4014 Sigler Circle,

Jefferson

BMI#: MD0384 Abramson Property

Site Alias:

Location: 9925 Pine Tree Road.

Woodsboro

BMI#: MD0573

Apples Church Furniture Repair

Site Alias:

Location: 212 Apples Church

Road, Thurmont

BMI#: MD1250

Applied Electro Mechanics

Site Alias:

Location: 4016 Rock Hall Road,

Point Of Rocks

BMI#: MD1343 **Butterfly Lane**

Site Alias: Location: 5731B & 5735 Butterfly

Lane, Frederick

BMI#: MD1494

Catoctin Power (Eastalco Works

Property)

Site Alias: Park of Eastalco

Aluminum Co

Location: 5601 Manor Woods

Road, Frederick

BMI#: MD1234 Dr. Perry Road Site

Site Alias: Former St. Angelo's Facility; Octavian Square Complex Location: 9607 Doctor Perry Road,

Ijamsville

BMI#: MD1356

Frederick Board of Education Site Alias: Frederick Electronics Location: 7630 Hayward Road,

Frederick

BMI#: MD1328

Frederick County Public School's

Central Office

Site Alias: Parcel G, Lot 1 (The Bean Factory); Part of Frederick Parcel G (BF); Formerly 101A East

South Street

Location: 191 South East Street,

Frederick

BMI#: MD1438 Frederick Revitalization I

Site Alias: Site G; Rogers Homes Location: 101A East South Street,

Frederick

BMI#: MD0735

Frederick Shopping Center

Site Alias:

Location: 1305 West Seventh

Street, Frederick

BMI#: MD0356

Frederick Tool and Die Co Inc

Site Alias:

Location: 579 East Church Street,

Frederick

BMI#: MD1520

Lions Merryland Park Site Alias:

Location: 3673 Petersville Road,

Rosemont

BMI#: MD0980

Nu-Look Cleaners (Top Cleaners)

Site Alias:

Location: 225 North Church Street,

Thurmont

BMI#: MD1271 Plantronics, Inc

Site Alias: Former Frederick

Electronics Facility

Location: Intersection of Hayward Road and Thomas Johnson Drive,

Frederick

BMI#: MD1334

Rotorex Property, Parcel 325 Site Alias: Fedders Corporation Location: 8301-B Retreat Road,

Walkersville

BMI#: MD1115

Schroyer's Recycling Center

Site Alias:

Location: 8005 Reichs Ford Road,

Frederick

BMI#: MD1341

Standard Joist/Canam Steel Corp.

Site Alias:

Location: 1040 Clay Street, Point

of Rocks

BMI#: MD1569 Town Center Plaza

Site Alias:

Location: 805-815 East Main

Street. Middletown

BMI#: MD0250

Trans Tech/Adamstown Site

Site Alias:

Location: 5520 Adamstown Road,

Adamstown

BMI#: MD1875

Walkersville Public Supply Well

Site Alias:

Location: 77 West Frederick

Street. Walkersville

BMI#: MD1383 Waverly View Site Alias:

Location: 1831 Shookstown Road,

Frederick

GARRETT COUNTY

BMI#: MD0347

Bausch & Lomb - Oakland Plant

Site Alias:

Location: Route 135 and Bausch &

Lomb Drive, Oakland

BMI#: MD0441 Umbell Property

Site Alias:

Location: State Highway 42; 7 miles north of Exit 4 on I-68,

Friendsville

BMI#: MD0239 Wood Products

Site Alias:

Location: 8th Street Extended, Oakland

HARFORD COUNTY

BMI#: MD1211 1401 Trimble Road

Site Alias: Location: 1401 Trimble Road,

Edgewood

BMI#: MD0077 Bata Shoe - Main Plant and Landfill

Site Alias: Location: 4501 Pulaski Highway,

Belcamp

BMI#: MD0296

Bata Shoe (Latex Lagoons)

Site Alias: Association to Belcamp

Elementary School Location: 4501 Pulaski Highway,

Belcamp

BMI#: MD1580

Beards Hill Plaza Shopping Center Site Alias: Tartan Cleaners

Location: 939 Beards Hill Road, Aberdeen

BMI#: MD1194

Bel Air Town Center

Site Alias: McGill Development

Limited Partnership #3

Location: 502-592 Baltimore Pike,

Belair

BMI#: MD0120

Communisis McCorquodale Inc. Site Alias: McCorquodale Color

Card

Location: 2737 Whiteford Road,

Whiteford

BMI#: MD1595

Cytec Industries Inc. - North Lot Site Alias: Cytec Aerospace Materials, Inc. / Cytec Engineered

Materials, Inc / American Cyanamid / Bloomingdale Rubber

Company

Location: 1300 Revolution Street,

Havre de Grace

BMI#: MD1596

Cytec Industries Inc. - South Lot Site Alias: Cytec Aerospace Location: Old Post Road, Havre de

Grace

BMI#: MD1503 **Edwards Lane** Site Alias:

Location: 2330 Edwards Lane, Bel

BMI#: MD0903 **ESD Scenic Manor Property** Site Alias: Kathy Way; Scenic

Manor Drive

Location: Chapel Road, Havre de Grace

BMI#: MD0821 Forita Property

Site Alias:

Location: 200 South Post Road, Aberdeen

BMI#: MD1339

Gunpowder Farms Subdivision

Site Alias: Location: Cul de sac at end Gunpowder Farms Road, Fallston

BMI#: MD0973

Hickory I Complex

Site Alias: Harford County DPW

Hickory I Complex Location: 2220 Ady Road, Forest

BMI#: MD0387 I.W. Jenkins - Mountain Road

Property

Site Alias: Location: 2206 Mountain Road,

Joppa

BMI#: MD1518 Kozub Property Site Alias: Laurel Bush Estates Location: Laurel Bush Road.

Abingdon

BMI#: MD0461 Moore Property Landfill

Site Alias:

Location: Bush Road; south of Harris Road, Abingdon

BMI#: MD1525

Mountain Materials Surface Mine

Property Site Alias:

Location: Orsburn Lane, Joppa

BMI#: MD0403

Mountain Road Emergency

Response Site Alias:

Location: Mountain Road and I-95,

Joppa-magnolia

BMI#: MD1329

Perdue Apartments/Norrisville

Road

Site Alias: Theresa Perdue

Property

Location: 4351 Norrisville Road,

White Hall

BMI#: MD0879

Proposed Chick-fil-A Restaurant

#2928 Site Alias:

Location: 1001 Beards Hill Road.

Aberdeen

BMI#: MD0843

Villages at Highland Commons Site Alias: B. Michael & Sons, Inc.; Baldwin Manor; US Army Barracks

for Aberdeen Proving Ground Location: 4 Taft Street, Aberdeen

BMI#: MD1647

Winston's Choice Townhomes

Site Alias:

Location: Taft Street, Aberdeen

HOWARD COUNTY

BMI#: MD0942 5635 Furnace Avenue

Site Alias:

Location: 5635 Furnace Avenue,

Elkridge

BMI#: MD1733

8235 Patuxent Range Road

Warehouse Site Alias:

Location: 8235 Patuxent Range

Road, Jessup

BMI#: MD1483 Adcock Property

Site Alias: Location: 6043 - 6045 Old Washington Blvd., Elkridge BMI#: MD1042 **BAC South Parcel**

Site Alias: Baltimore Air Coil South

Parcel

Location: 7595 Montevideo Road. Jessup

BMI#: MD1346

Baltimore Aircoil - Western

Drainage Ditch Site Alias:

Location: Adjacent to 7595 Montevideo Road, Jessup

BMI#: MD1049

Baltimore Aircoil North Parcel Site Alias: BAC North Parcel; Montevideo Realty Trust

Location: 7595 Montevideo Road,

Jessup

BMI#: MD1727

Baltimore-Washington Commerce

Park Site Alias:

Location: 7387-7397 Washington

Boulevard, Elkridge

BMI#: MD1574

Belmont Manor and Historic Park Site Alias: Belmont Manor;

Carriage House

Location: 6555 Belmont Woods

Road, Elkridge

BMI#: MD1288

Cabinet Discounters Building Site Alias: 9500 Berger Road: Merritt Diversified Signs / Cabinet

Discounters

Location: 9500 Snowden River

Parkway, Columbia

BMI#: MD1114 Cemetery Lane West Site Alias: Portion of Cemetery

Lane (MD-305)

Location: Off Meadowridge Road,

Northwest of I-95, Elkridge

BMI#: MD0274

Chesapeake Finished Metals

Site Alias:

Location: 6754 Santa Barbara

Court, Elkridge

BMI#: MD1633 Clarksville Well Water Contamination

Site Alias:

Location: Near Intersection of Clarksville Pike (Route 108) and

Route 32, Clarksville

BMI#: MD1300 Columbia Palace 9 Plaza

Site Alias:

Location: 8755, 8765, and 8775 Centre Park Drive, Columbia

BMI#: MD1393

Dorsey's Search Village Center

Site Alias:

Location: 4715,4725,4755,4785 Dorsey Hall Drive, Columbia

BMI#: MD1336 Gales Lane/Finnegans

Site Alias:

Location: 5931 Gales Lane,

Columbia

BMI#: MD0717

Gateway Commerce Center II Site Alias: General Electric Co (MD-115), Microwave Bldg. Location: 6751 Alexander Bell

Drive, Columbia

BMI#: MD0115 General Electric Co.

Site Alias: Includes Gateway Commerce Center II (VCP Site) Location: Appliance Park East,

Columbia

BMI#: MD0034 Howard County Landfill Site Alias: New Cut Landfill Location: 4361 New Cut Road,

Ellicott City

BMI#: MD1512

Howard County Public Works

(Scaggsville)

Site Alias: Location: Ten Oaks Road and Clarksville Pike. Clarksville

BMI#: MD0308

Johns Hopkins Applied Physics

Lab Site Alias:

Location: 11100 Johns Hopkins

Road, Laurel

BMI#: MD1440 Lotte Plaza Site Alias:

Location: 8801-8815 Baltimore National Pike, Ellicott City

BMI#: MD0465

Mayfield Repair Facility

Site Alias:

Location: 7751 Mayfield Road,

Elkridge

BMI#: MD0330 Mullinex Farm Site Alias:

Location: Florence Road and Mullinix Road, Lisbon

BMI#: MD0970

Oakland Mills Village Center

Site Alias:

Location: 5865 Robert Oliver

Place, Columbia

BMI#: MD1437 Oakmont at Turf Valley

Site Alias: Location: 11030, 11050, 11070

and 11090 Resort Road,

Marriottsville

BMI#: MD0126

Office of the Fire Marshall

Site Alias:

Location: George Howard Building, Ellicott City

BMI#: MD0272

Olga Nelson Enterprises

Site Alias:

Location: 7269 Washington

Boulevard, Elkridge

BMI#: MD1087 PATS, Inc. Site Alias:

Location: 9570 Berger Road,

Columbia

BMI#: MD1107

Pecoraro Property/Augustine Valley Residential Lots Site Alias: Adcock Property Location: Old Washington Boulevard, Elkridge

BMI#: MD0417

Publishers Printing Service Inc

Site Alias:

Jessup

BMI#: MD1640

Location: 10650 Riggs Hill Road,

Scaggsville Maintenance Facility

(Howard County DPW) Site Alias: Howard County DPW Scaggsville Annex Facility;

Scaggsville Public Works Facility; Scaggsville Road Facility Location: 11226 NE Route 216,

Scaggsville

BMI#: MD0262 Scovitch Property

Site Alias:

Location: 9713 Washington

Boulevard, Laurel

BMI#: MD0781 Sun Chemical Facility

Site Alias:

Location: 9025 Junction Drive, Annapolis Junction

BMI#: MD0373 Tate Access Floors, Inc.

Site Alias:

Jessup

BMI#: MD1658 The Residences at Oella Mills

Location: 7510 Montevideo Road,

Site Alias:

Location: 840 Oella Avenue,

Ellicott City

BMI#: MD0785

Turf Valley Maintenance Facility -

Villages Phase 4 Site Alias:

Location: 2700 Turf Valley Road,

Ellicott City

BMI#: MD0826

Villages at Turf Valley - Phase 1

and 3

Site Alias: Turf Valley Resort Location: 2700 Turf Valley Road,

Ellicott City

BMI#: MD0326 Westvaco Corporation

Site Alias: West Virginia Pulp and

Paper Company

Location: 11101 Johns Hopkins

Road, Laurel

BMI#: MD1143

Wilde Lake Village Center

Site Alias:

Location: 10451 Twin Rivers

Road, Columbia

BMI#: MD1354 Woodmont Academy

Site Alias:

Location: 2000 Woodmont Drive,

Cooksville

KENT COUNTY

BMI#: MD1136 848 High Street Site Alias:

Location: 848 High Street,

Chestertown

BMI#: MD1123 Beiler Property

Site Alias:

Location: Maryland Line Road,

Massey

BMI#: MD0469

Dutch Family Deli Oil Spill

Site Alias:

Location: Route 301 and River Road (Route 291), Millington

BMI#: MD1316

Former Cannon Street Substation

Site Alias: Connectiv Location: 100 block Cannon Street, Chestertown

BMI#: MD1424

Former Crop Production Services Site Alias: Massey & Kilbourne, Peerless, Kerr-McGee, AGRICO;

499 South Cross Street Location: 419 Cross Street,

Chestertown

BMI#: MD0767

Growmark FS Kennedyville

Site Alias:

Location: 12045 Kennedyville

Road, Kennedyville

BMI#: MD0454

Kent Pit

Site Alias: Wilkens Lane Dump Location: East of Intersection of Cedar Lane and Wilkens Lane,

Chestertown

MONTGOMERY COUNTY

BMI#: MD1509 11800 Parklawn Drive

Site Alias: Shell Station #100558 Location: 11800 Parklawn Drive,

Rockville

BMI#: MD1892 14105 Seneca Place Site Alias: Secco Cleaners Location: 14105 Seneca Place,

Darnestown

BMI#: MD1568 1900 Chapman - Lot 14-B Site Alias: Record Lot 16

Location: 1900 Chapman Avenue,

Rockville

BMI#: MD1051 19609 Frederick Road

Site Alias:

Location: 19609 Frederick Road,

Germantown

BMI#: MD1560

2217-2317 Kansas Avenue and 2315-2319 Steward Avenue

Property Site Alias:

Location: 2217-2317 Kansas Avenue and 2315-2319 Steward

Avenue, Silver Spring

BMI#: MD1369 5221 River Road Site Alias:

Location: 5221 River Road,

Bethesda

BMI#: MD1413 5420 Butler Road Site Alias: Friendship Location: 5420 Butler Road,

Bethesda

BMI#: MD1371 5450 Butler Road

Site Alias: Friendship; Butler Road

Property

Location: 5450 Butler Road,

Bethesda

BMI#: MD1655

7351-7355 Wisconsin Avenue

Site Alias: Pheasandon, LLC;

Carpet Palace

Location: 7351-7355 Wisconsin

Avenue, Bethesda

BMI#: MD1679 814 Thayer Avenue

Site Alias:

Location: 814 Thayer Avenue,

Silver Spring

BMI#: MD1594 8240 Georgia Avenue

Site Alias: Dale Music; Ripley East Location: 8240 Georgia Avenue,

Silver Spring

BMI#: MD0883

8300 Wisconsin Avenue Site Alias: Trillium Condominium,

Four Points Sheraton, Bethesda Ramada, Governor's House Hotel, Wisconsin Tourist Home, Chatters

Restauran

Location: 8300 Wisconsin Avenue,

Bethesda

BMI#: MD1558 Anselmo Property

Site Alias: Cloverly Forest, Parcel

Location: 1010 Briggs Chaney

Road, Silver Spring

BMI#: MD0996 AT&T/Canada Dry

Site Alias:

Location: 1201 East-West Highway, Silver Spring

BMI#: MD1576

Bethesda Avenue Cleaners

Site Alias:

Location: 4957 Bethesda Avenue,

Bethesda

BMI#: MD1551 Bethesda Commerce Site Alias: United Bank Site Location: 7535 Old Georgetown

Road. Bethesda

BMI#: MD1163 Briggs Chaney Plaza

Site Alias:

Location: 13800-13881 Outlet Drive, Silver Spring

BMI#: MD1587

BMI#: MD1587

Brightview Rockville Town Center Site Alias: Giant Grocery Store

#105

Location: 285 North Washington

Street, Rockville

BMI#: MD1179 Burtonsville Crossing

Site Alias:

Location: 15701-15791 Columbia

Pike, Burtonsville

BMI#: MD0477

Cadwallader/North Potomac PCP Site Alias: Cadwallader Residence Location: 13801 Turkey Foot

Road, Gaithersburg

BMI#: MD1308

Center Property at Fairland Site Alias: Center Property at

Fairland (Parcel 340)

Location: Off Gunpowder Road, adjacent to Minnick Industrial Park,

Burtonsville

BMI#: MD1496 Chestnut Lodge Site Alias:

Location: 500 W. Montgomery

Avenue, Rockville

BMI#: MD1579

Churchill Business Center

Site Alias:

Location: 13210-13220 Wisteria

Drive. Germantown

BMI#: MD1720 Crystal Cleaners, Inc.

Site Alias:

Location: 18526 Woodfield Road

(Route 124), Gaithersburg BMI#: MD1204

Former Bell Cleaners

Site Alias: Location: 7106 Woodmont Avenue

and 7008-7034 Wisconsin Avenue, Bethesda

BMI#: MD1734

Former Kodak Processing Plant

Lot 9A (RAP)
Site Alias: Former Kodak
Processing Plant Lot 1B, part of

former Kodak Processing Plt (NML) Location: 5 Choke Cherry Road, Rockville

BMI#: MD0931 Former Kodak Processing Plant.

Parcel 1A Site Alias: Part of NML Site Kodak Qualex Photoprocessing

Location: One Choke Cherry Road, Rockville

BMI#: MD0144
Former Maryland Wood Preserving

Site Alias: Maryland Wood

Preserving Facility
Location: 235 Derwood Circle,

Rockville

BMI#: MD1380

Gaithersburg Square Shopping

Center Site Alias

Location: 460-582 North Frederick

Avenue, Gaithersburg

BMI#: MD0838 Gaithersburg Y Site Site Alias: Wye Site; CSX Property; William M. Wetmore, Inc., Electrical Contractors; Lashof Violins; Tony & Son Air Conditioning & Heating Location: 200 Olde Towne Avenue, Gaithersburg

BMI#: MD1005 **Gateway Tower** Site Alias:

Location: 401 North Washington

Street, Rockville

BMI#: MD1664

Georgia Avenue Assemblage Site Alias: Ripley East: CD Exchange, Bethel Church Location: 8236, 8238, 8242, & 8252 Georgia Avenue, Silver

Spring

BMI#: MD0882

Hampshire Langley Shopping

Site Alias: 7 Brother Cleaners: Langley Cleaners Location: 1100-1175 East

University Boulevard, Takoma Park

BMI#: MD0939

Jefferson at Congressional Village Site Alias: Congressional Airport Location: 180 Halpine Road,

Rockville

BMI#: MD1517

Kodak Qualex Photoprocessing

Site Alias:

Location: 8101 Snouffer School

Road, Gaithersburg

BMI#: MD1637

Larsen Products Corporation Site Alias: Larsen Moreman, Inc.

Property

Location: 5420 Randolph Road,

Rockville

BMI#: MD0225

Laytonsville - Launch Nike W93 Site Alias: Laytonsville Olney

Launch (C03MD0247)

Location: 5321 Riggs Road, Olney

BMI#: MD1724

Lot 2, Danac Technological Park

Site Alias:

Location: 3 and 5 Choke Cherry

Road. Rockville

BMI#: MD0787 Lot 9F(1)

Site Alias: Former Kodak Processing Plant, Former Kodak Lot 1B, Former Kodak Lot 9A

Location: 9 Choke Cherry Road,

Rockville

BMI#: MD0982

M.J. Cleaners Wholesale/Party

Cloths, Inc. Site Alias:

Location: 2447 Linden Lane/2426

Linden Lane, Silver Spring

BMI#: MD0899 Mallory Square Phase 1

Site Alias:

Location: 9435 Kev West Avenue.

Rockville

BMI#: MD1555 Mallory Square Phase 2

Site Alias:

Location: Key West Avenue,

Rockville

BMI#: MD0398 McCormick Paint Works

Site Alias:

Location: 2355 Lewes Avenue,

Rockville

BMI#: MD0361 Microdyne Corp. Site Alias:

Location: 627 Lofstrand Lane,

Rockville

BMI#: MD1524

Montgomery County Country Club Site Alias: Bethesda Country Club Location: 7601 - 7701 Bradley Boulevard, Bethesda

BMI#: MD1715

Montgomery County Service Park -

Jerimiah Park

Site Alias: Jerimiah Park Location: 16641, 16647, 16651 Crabbs Branch Way, Rockville

BMI#: MD1622

Muddy Branch Shopping Center Site Alias: Fashion Craft Cleaners Location: 800 Muddy Branch Road, Gaithersburg

BMI#: MD0407

National Bureau of Standards Site Alias: U.S. Department of Commerce - National Bureau of

Standards

Location: 601 Quince Orchard

Road, Gaithersburg

BMI#: MD0150

National Institute of Health

Site Alias:

Location: 9000 Rockville Pike,

Bethesda

BMI#: MD1270

National Park Seminary (2801

Linden Lane)

Site Alias: Includes a portion of the

Brownfields site.

Location: 2801 Linden Lane, Silver

Spring

BMI#: MD0884

Northgate Plaza Shopping Center

Site Alias: Aspen Cleaners:

Northgate Cleaners

Location: 13830 Georgia Avenue,

Silver Spring

BMI#: MD1101

Park Potomac Apartments Site Alias: Parcels I, J, K; Park Potomac Property - Condiminium (12500 Park Potomac Avenue);

Parcel KK and LL

Location: 12400 and 12430 Park

Potomac Avenue, Rockville

BMI#: MD1913 Park Potomac Building D

Site Alias: Part of Park Potomoc

(VCP)

Location: 12435 Park Potomac

Avenue, Potomac

BMI#: MD1100 Park Potomac Property -

Commercial

Site Alias: Parcels O, Q, R, S Location: 12500 Park Potomac

Avenue, Rockville

BMI#: MD0829

Parking Lots 31 and 31-A Site Alias: The Darcy Condominium. The Flats

Location: Intersection of Bethesda Avenue and Woodmont Avenue.

Bethesda

BMI#: MD1167

Potomac Place Shopping Center Site Alias: Crest Cleaners Location: 10100-10154 River

Road. Potomac

BMI#: MD0834 Potomac Promenade

Site Alias: Potomac Mall; Potomac

Day Spa; First

Union/Wachovia/Wells Fargo Bank; Giant Food Store #198

Location: 9812 Falls Road, Potomac

BMI#: MD0399 Proto Circuits

Site Alias: Location: 14674 Southlawn Lane,

Rockville

BMI#: MD1571

Quince Orchard Plaza Shopping

Center Site Alias:

Location: SW Corner of

Intersection of Routes-124 (Quince

Orchard Road) and 117 (Clopper

Road), Gaithersburg

BMI#: MD0898

Reserve Business Center/Former Nike Missile Launch Area Site Alias: Part of Gaithersburg Research Facility (Launch) MD-222 Location: Snouffer School Road,

Gaithersburg

BMI#: MD1784

Ripley II

Site Álias: 8210 Dixon Avenue. Solaire Ripley II, Progress Place,

1014 Ripley Street

Location: 8210 Colonial Lane,

Silver Spring

BMI#: MD0873

Ripley South

Site Alias: 1030, 1046, and 1050

Ripley Street

Location: 1150 Ripley Street,

Silver Spring

BMI#: MD1351

Ripley Street Development Site Álias: Ken's Auto Body, 1031, 1049, 1053 Ripley Street Location: 1015 and 1155 Ripley

Street, Silver Spring

BMI#: MD0128 Rixon Inc.

Site Alias: Location: 2120 Industrial Parkway,

Silver Spring

BMI#: MD0835 Rock Creek Village Shopping

Center

Site Alias: Rock Creek Village Cleaners, Village Exxon Location: 5500-5576 Norbeck

Road, Rockville

BMI#: MD1038 Rockville Metro Plaza Site Alias: Midtown Shopping

Center: Also Rockville Metro PLaza

II East and West Location: 151 Rockville Pike,

Rockville

BMI#: MD0816 Rockville Metro Plaza II - East

Parcel

Site Alias: Part of Rockville Metro Plaza (VCP)

Location: 121 Rockville Pike, Rockville

BMI#: MD0825 Rockville Metro Plaza II - West

Parcel

Site Alias: Part of Rockville Metro

Plaza (VCP)

Location: 121 Rockville Pike, Rockville

BMI#: MD1263 Rockville Post Office

Site Alias: Federal Building and

Post Office

Location: 2 West Montgomery

Avenue, Rockville

BMI#: MD0978

Rockville Town Center Surface

Parking Lot Site Alias:

Location: 196 & 199 East Montgomery Avenue, Rockville

BMI#: MD0727 Rockville Town Square I

Site Alias:

Location: 225 North Washington

Street, Rockville

BMI#: MD1395

Rockville Town Square II

Site Alias:

Location: 200 East Middle Lane,

Rockville

BMI#: MD1168 Self Storage Zone

Site Alias:

Location: 8001 Snouffer School

Road, Gaithersburg

BMI#: MD1301

Shoppes at Centre Pointe

Site Alias:

Location: 822 Rockville Pike,

Rockville

BMI#: MD0426

Silver Spring Custom Furniture Site Alias: Silver Spring Furniture

Service

Location: 8943 Brookville Road,

Silver Spring

BMI#: MD1285 Silver Spring Gateway Site Alias: CSX Parcel 2, 1139-1141 East West Highway Location: 1119-1141 East West Highway, Silver Spring

BMI#: MD1365

Silver Spring Redevelopment

Project Site Alias:

Location: Howlett's Addition, Lots 5 - 11 and 19 - 24, Silver Spring

BMI#: MD1303

Sugarloaf Shopping Center Site Alias: Germantown Plaza; Germantown Cleaners

Location: 12933 Wisteria Drive,

Germantown

BMI#: MD1740 Talbott Center

Site Alias: Edna's Dry Cleaner

Location: 1043 Rockville Pike,

Rockville

BMI#: MD1563

The Gymnasium @ National Park

Seminary

Site Alias: National Park Seminary; College at Forest Geln Location: 2747 Linden Lane, Silver

Spring

BMI#: MD0992

Travilah Square Shopping Center Site Alias: Keg and Kork Location: 10016-10076 Darnestown Road, Rockville

BMI#: MD0788 Upper Rock

Site Alias: Former Kodak Processing Plant 1A, Portion of

Kodak Lot 9A

Location: 9 and 11 Choke Cherry

Road, Rockville

BMI#: MD0893 Used Tire Shop

Site Alias: Al's Transmission Location: 649 University Boulevard

East, Silver Spring

BMI#: MD0360 Vectrol Inc. Site Alias:

Location: 1010 Westmore Avenue,

Rockville

BMI#: MD0401 Watkins Johnson Company

Site Alias:

Location: 700 Quince Orchard

Road, Gaithersburg

BMI#: MD0180 Weinschel Engineering

Site Alias:

Location: 1 Weinschel Lane,

Gaithersburg

BMI#: MD1611 Westech Village Corner Site Alias: International Fabricare Institute (IFI); 12251 Tech Road Location: 12251-12293 Tech

Road, Silver Spring

BMI#: MD0739

Westwood Shopping Center I Site Alias: A-4, Plat Book 63, Plat

No. 5498

Location: 5350-5460 Westbard

Avenue, Bethesda

BMI#: MD0842 Wheaton Apartments

Site Alias: First Baptist Church of

Wheaton

Location: 10914 Georgia Avenue,

Wheaton

BMI#: MD1266 Wholesale Cleaners

Site Alias:

Location: 7216 New Hampshire

Avenue, Takoma Park

BMI#: MD1667

WMATA Off-Site Investigation Site Alias: Former National Institute of Dry Cleaning; WMATA Storage & Maintenance Facility Location: 901 Stoddard Place,

Silver Spring

BMI#: MD0718 WMATA Parcel MB-278 (Washington Metro Area Transit

Authority)

Site Alias: Former National Institute of Dry Cleaning, Inc. Location: 8021 Georgia Avenue,

Silver Spring

BMI#: MD1550

Woodmoor Getty/Shell Station

Site Alias:

Location: 10144 Colesville Road,

Silver Spring

BMI#: MD1387

Woodmoor Shopping Center -

Silver Spring Site Alias:

Location: 10117 Colesville Road,

Silver Spring

PRINCE GEORGE'S COUNTY

BMI#: MD0963

10333 Old Fort Road Site Alias: Besche Oil Facility,

Toms Friendly Sunoco Location: 10333 Old Fort Road,

Fort Washington

BMI#: MD1583 2103 Rochell Avenue Site Alias: Hilltop Apartments;

Downgradient property for 175

Cleaners Location: 2103 Rochell Avenue.

District Heights

BMI#: MD1573 3299 Queens Chapel Road Site Alias: Standard Pressing Location: 3299 Queens Chapel

Road, Mount Ranier

BMI#: MD1858 3801 Ironwood Place, Landover Site Alias: Johnson Truck Center

Facility Location: 3801 Ironwood Place,

Location: Landover

BMI#: MD1111 5401 Marlboro Pike

Site Alias:

Location: 5401 Marlboro Pike,

District Heights

BMI#: MD1857 8907 Baltimore Avenue

Site Alias: Proposed Chick-fil-A -

College Park, MD

Location: 8907 Baltimore Avenue,

College Park

BMI#: MD0807

Accokeek - Vacant Parcels Site Alias: Vacant Parcels Location: 15909 Hickory Knoll

Road, Accokeek

BMI#: MD1307 Addison Road

Site Alias: Addison Road Dump Site; Addison Station Development Location: North of Central Avenue, northeast of Adak Street and Addison Road, Seat Pleasant

BMI#: MD0828 Adelphi Plaza

Site Alias: Norge Village Cleaners;

Norse Village Cleaners Location: 2328-2340 University Boulevard East, Hyattsville

BMI#: MD0932 Alta Branch - Phase I

Site Alias:

Location: Capital Gateway Drive,

Suitland

BMI#: MD0716 Alta Branch II

Site Alias: Capital Gateway; Soho

North

Location: Capital Gateway Drive,

Suitland

BMI#: MD1254

Americas Body Company, Inc

(ABC)

Equipment

Site Alias: Independence Truck

Location: 6401 Aaron Lane (formerly known as 6401 and 6315

Aaron Lane), Clinton

BMI#: MD1400 Andrews Manor Shopping Center

Site Alias: Location: 4913 Allentown Road,

Camp Springs

BMI#: MD1445 Antonio Troiano Tile & Marble Co.,

Inc. / Beltsville Industrial Center

Site Alias: Location: 10742 Tucker Street,

Beltsville

BMI#: MD1603 Avalon Laurel Site Alias: Anderson's Corner; Avalon Konterra North, Konterra

Overlook

Location: 6901 Van Dusen Road,

Laurel

BMI#: MD0476 Beaverdam Creek PCB

Site Alias: 3133 Pennsy Drive Site; Jack Stone Sign Company; John

Stone Electric

Location: Beaverdam Creek from the upper Metro crossing to the confluence of Cabin Branch and Beaverdam C, Landover

BMI#: MD1225 **Best Cleaners** Site Alias:

Location: 794 Harry S Truman

Drive, Largo

BMI#: MD0039 Bladensburg Acetylene Site Alias: Air Products, Inc Location: 2900 52nd Avenue,

Hyattsville

BMI#: MD0994 **Bowie Market Place**

Site Alias: Belair Shopping Center Subdivision, So's Cleaners, Superior Lane Shopping Center,

Stanton Cleaners

Location: 3206-3273 Superior

Lane. Bowie

BMI#: MD1241

Bowie Plaza Shopping Center

Site Alias:

Location: 6796-6802, 6906-6940, 6980, and 6990 Laurel Bowie Road

(Route 197), Bowie

BMI#: MD0090 Bowie-Belair Landfill Site Alias: Browning Ferris Industries Belair Sanitary Landfill Location: Public Works Road via Route 450, Bowie

BMI#: MD0872 Campbell Building

Site Alias:

Location: 10721 Tucker Street,

Beltsville

BMI#: MD0108 Capitol Wire & Fence

Site Alias:

Location: 3334 Kenilworth Avenue,

Hyattsville

BMI#: MD0295 Celia LUST Site Alias:

Location: Baltimore Boulevard and

Southardt Drive, Beltsville

BMI#: MD1116

Central Hampton Business Park Site Alias: Hampton One-Hour

Cleaners

Location: 9244 East Hampton Drive, Capitol Heights

BMI#: MD0266 Cheltenham Battery

Site Alias:

Location: 10800 Frank Tippett

Road, Cheltenham

BMI#: MD1231

Chestnut Hills Shopping Center Site Alias: Beltsville Laundry & Dry Cleaning; Neil's Cleaners Location: 10452 Baltimore Boulevard, Beltsville

BMI#: MD0424

City of Greenbelt, Department of

Public Works

Site Alias: Greenbelt Department

of Public Works

Location: 555 Crescent Road,

Greenbelt

BMI#: MD1597 Clinton Cleaners

Site Alias:

Location: 7505 Old Branch

Avenue, Clinton

BMI#: MD0251

Columbia Park Drum Site

Site Alias:

Location: Route 74 and Columbia

Avenue, Landover

BMI#: MD0182 Contee Sand and Gravel

Site Alias:

Location: Virginia Manor Road,

Laurel

BMI#: MD0974

County Plaza Shopping Center Site Alias: Hilltop Garden Apartments; 175 Cleaners Location: 1940 County Road,

District Heights

BMI#: MD0230 Croom - Launch Site Alias: C03MD0239 Location: 8520 Duvall Road, Upper Marlboro

BMI#: MD0468 Croom Military Housing Site Alias: C03MD0239 Location: 15494, 15470, 15512 Mount Calvert Road, Upper

Marlboro

BMI#: MD1500 Diplomat Cleaners

Site Alias: Former Diplomat

Cleaners

Location: 15480-15642 Annapolis

Road. Bowie

BMI#: MD0443 Eagle Harbor Tire Fire

Site Alias:

Location: Eagle Harbor Road,

Eagle Harbor

BMI#: MD1501

Eastgate Shopping Center

Site Alias:

Location: 10545 and 10549 Greenbelt Road, Glenn Dale

BMI#: MD1502 Eco Gardens Site Alias: Location: ,

BMI#: MD0170 Evans Trail Dump Site

Site Alias:

Location: Evans Trail Road off Powder Mill Road, Calverton

BMI#: MD1434 FERST, Inc.

Site Alias: Gibbons Church Road Property; F&E Resource Systems

Technology, Inc.

Location: 14800 Gibbons Church

Road, Brandywine

BMI#: MD1789

Finn-Annapolis Road Property Site Alias:

Location: 7730 Finns Lane & 7732-7740 Annapolis Road (Including Outlot A), Lanham

BMI#: MD0986 Forest Laundromat Site Alias: Laundry Tub Location: 5247 Marlboro Pike, Capitol Heights

BMI#: MD1160

Fort Foote Center Dry Cleaners Site Alias: Vegas Custom Cleaners; College Park Woods Property

Location: 9201-9231 Oxon Hill

Road, Oxon Hill

BMI#: MD1384 Greenway Shopping Center

Site Alias:

Location: 7595 Greenbelt Road,

Greenbelt

BMI#: MD1581

Griffith Energy Services, Inc. Site Alias: Griffith Consumers

Company

Location: 2510 Schuster Drive,

Hyattsville

BMI#: MD1331

Hillcrest Heights Shopping Center

Site Alias:

Location: 2300-2364 Iverson

Street, Temple Hills

BMI#: MD0200

Hvattsville Gas & Electric Site Alias: Hyattsville Gas Former MGP: Overlaps Hyattsville Gas

Former MGP (VCP) Location: 4609 and 4661 Tanglewood Drive, Edmonston

BMI#: MD1465

Hvattsville Gas Former MGP Site Alias: Washington Gas; Overlaps Hyattsville Gas & Electric

(CHS)

Location: 4609 Tanglewood Drive,

Edmonston

BMI#: MD1407

Industrial Towel Supply, Inc.

Site Alias: ITSI

Location: 136 Lafayette Avenue,

Laurel

BMI#: MD0836 Jara Property Site Alias:

Location: St. Mary's Street and

Route 1, Beltsville

BMI#: MD0291

JL Clark Mfg Co/Stone Industries

Site Alias:

Location: 9207 51st Avenue,

College Park

BMI#: MD0485

Joseph Smith & Sons, Inc.

Site Alias:

Location: 2001 Kenilworth Avenue,

Capitol Heights

BMI#: MD1439 **Kettering Crossing**

Site Alias:

Location: 51-97 Kettering Drive,

Upper Marlboro

BMI#: MD0134

Koppers Co Laurel Site Alias: Duplicate site listing of MD-40 (Koppers Co. Dump Site) Location: Riverside Drive, Laurel

BMI#: MD0040

Koppers Co. Dumpsite - Laurel

Site Alias:

Location: 13501 Baltimore Avenue

(Route 1), Laurel

BMI#: MD0953

Lanham Center Property Site Alias:

Location: 9005-9039 Lanham Severn Road, Lanham

BMI#: MD1037

Laurel Building Supply

Site Alias: C.F. Shaffer Lumber Company, Inc.; MTA Laurel MARC Station, Parking Lot B Location: 100 Main Street (also 108 2nd Street, 114 2nd Street, 114 2nd Street and 145 Main Street), Laurel

BMI#: MD1613 Laurel Commerce Center

Site Alias:

Location: 14709, 14711, 14713 Baltimore Avenue, Laurel

BMI#: MD0311

London Hills Development

Site Alias:

Location: End of Highmount Lane,

Capitol Heights

BMI#: MD1453 McDonald Strosnider **Transmissions** Site Alias:

Location: 7596 Annapolis Road,

Hyattsville

BMI#: MD0419 Mid-Atlantic Finishing, Inc. Location: 4656 Addison Road,

Capitol Heights

BMI#: MD1165 Mini Shopping Center

Site Alias:

Location: 5946 Martin Luther King, Jr. Highway, Capitol Heights

BMI#: MD0368

NASA Goddard Space Flight

Center Site Alias:

Location: Main Gate off Greenbelt

Road, Greenbelt

BMI#: MD0910 Northhampton, City of Largo Site Alias: Haverford Homes

(Brownfields Site)

Location: Harry Truman Drive and

Mt. Lubentia Road, Largo

BMI#: MD1296

Office Depot Shopping Center

Site Alias:

Location: 123 Bowie Road, Laurel

BMI#: MD0171 Old Fort Road Site

Site Alias:

Location: 11920 Old Fort Road,

Piscataway

BMI#: MD1112

Old Forte Village Shopping Center

Site Alias:

Location: 970 East Swan Creek

Road, Fort Washington

BMI#: MD1105

Osborne Shopping Center Site Alias: Official Cleaners Location: 7575 Southwest Crain Highway, Upper Marlboro

BMI#: MD0853

Osborne Shopping Center Parcel

G Site Alias:

Location: 7610 South Osborne

Road, Upper Marlboro

BMI#: MD1170 Oxon Hill Plaza Site Alias:

Location: 6105-6263 Livingston

Road, Oxon Hill

BMI#: MD0913

Penn Forest Shopping Center

Site Alias:

Location: 3300 Walters Lane,

District Heights

BMI#: MD0979

Penn Forest Shopping Center Off-

Site Plume

Site Alias: 3401 Walters Lane

Property

Location: 3401 Walters Lane,

District Heights

BMI#: MD1324

Penn Station Shopping Center Site Alias: Penn Station Cleaners

(5562)

Location: 5550, 5663, 5718 and 5736 Silver Hill Road, District

Heights

BMI#: MD1625

Penn-Mar Shopping Center Site Alias: Penn-Mar Dry Cleaners Location: 3000-4000 Donnell

Drive, District Heights

BMI#: MD1350

PG Contractors Leasehold Facility

Site Alias:

Location: 5411 Kirby Road, Clinton

BMI#: MD0127 Piscataway WWTP

Site Alias:

Location: Route 1 Farmington

Road, Accokeek

BMI#: MD1333

Pointer Ridge Plaza Shopping

Site Alias: Modern Laundry, Pointer Ridge Cleaners, Admiral Cleaners

Location: 1300 NW Crain Hwy, Mitchellville

BMI#: MD1243

Prince George's County Vehicle

Audit Impoundment Lot

Site Alias:

Location: 4920 Ritchie-Marlboro Road, Upper Marlboro

BMI#: MD1244 **Q&S** Cleaners

Site Alias: College Park Shopping

Center

Location: 7318 Baltimore Avenue,

College Park

BMI#: MD1372 Riverdale Plaza

Site Alias: Location: 5601-5851 Riverdale Road and 5603 Kenilworth Ave.

Riverdale

BMI#: MD1777 Robey Towing Site Alias:

Location: 5430 Lafayette Place,

Hyattsville

BMI#: MD0445 Rogers Electric Site Alias:

Location: 5720 Columbia Park,

Cheverly

BMI#: MD0935

Rosecroft Shopping Center Site Alias: 3175 Brinkley Street Location: 3201-3297 Brinkley

Road, Temple Hills

BMI#: MD1277

Sargent Road Shopping Center Site Alias: Festival Laundry, 5613 Sargent Road, Post Laundromat Location: 5601-5615 Sargent

Road, Hyattsville

BMI#: MD1599 Shoppes at Metro Station Site Alias: Metro Cleaners Location: 6211 Belcrest Road,

Hyattsville

BMI#: MD0833 Silver Hill Plaza Site Alias:

Location: 5812-5870 Silver Hill

Road, Forestville

BMI#: MD0997

Southgate Business Park Property

Site Alias:

Location: 9800 Martin Luther King

Highway, Lanham

BMI#: MD1318

Springhill Lake Cleaners at The Springhill Lake Apartment Property Site Alias: Springhill Lakes Dry Cleaner; Springhill Lake Apartments, Greenbelt Fraternal

Order of Police (FOP)

Location: 9230 Springhill Lane,

Greenbelt

BMI#: MD1582

Sunrise Shopping Center

Site Alias:

Location: 5450-5500 St. Barnabas

Road, Oxon Hill

BMI#: MD1545

The Cherokee Sanford Property

(7100 Muirkirk Road)

Site Alias: The Brick Yard (VCP) Location: 7100 Muirkirk Road,

Beltsville

BMI#: MD0358 William Pleasant Site

Site Alias:

Location: 10100 Block Allentown

Road, Friendly

BMI#: MD0393

Windsor Manor Road Site Site Alias: Upper Marlboro

Township

Location: 12020 Windsor Manor

Road, Upper Marlboro

QUEEN ANNE'S COUNTY

BMI#: MD1893

Centreville Spray Irrigation Farm

Site Alias:

Location: 751 Hope Road.

Centreville

BMI#: MD1390 Collins Electric/Johnson Property Site Alias: Johnson Property

Location: Old Love Point Road. Stevensville

BMI#: MD1267

Queen Anne's County Drum Site

Site Alias: Location: 312 Safety Drive,

Centreville

BMI#: MD0459

Tom Dodd Sporting Clays Site

Site Alias: Location: 620 Tom Dodd Farm Lane, Queenstown

BMI#: MD1645 Town of Centreville Sewage Effluent Spray Irrigation Farm Site Alias: Centreville Wastewater Irrigation Field, Dump at Centreville

Spray Irrigation Farm Location: Off of Hope Road,

Centreville

SOMERSET COUNTY

BMI#: MD0791

11731 Somerset Avenue Site Alias: Cato Oil, Texaco Location: 11731 Somerset Avenue, Princess Anne

BMI#: MD0425

Beitzel Cabinet and Millwork

Site Alias:

Location: Broad Street, Princess

Anne

BMI#: MD1629 Mrs. Paul's Kitchens, Inc.

Site Alias:

Location: Norris Harbor Drive.

Crisfield

BMI#: MD0129 Ring Landfill

Site Alias: Westover Landfill; Fairmont LF; Westover-Ring LF Location: Millard Road, Westover

BMI#: MD0287

Sherwin Williams - Crisfield Site Alias: The Rubberset

Company

Location: 26466 Silver Lane;

Route 413. Crisfield

ST. MARY'S COUNTY

BMI#: MD1178

Bardon, Inc. Hollywood Facility Site Alias: Genstar Stone Location: 23350 Three Notch

Road, California

BMI#: MD0185 California Drum Site

Site Alias:

Location: St. Andrews Church

Road, California

BMI#: MD0364 Genstar Stone Products Site Alias: Bardon Hollywood

(VCP)

Location: Route 235, Hollywood

BMI#: MD1529 Pax River ROW Site Alias: Location: ,

BMI#: MD0135

Southern Maryland Wood Treating Site Alias: Southern MD Wood

Treating

Location: Route 235 across from

Joy Lane, Hollywood

BMI#: MD0256 Springer Septic Service

Site Alias:

Location: Route 238 and Chaptico

Hurry Road, Chaptico

BMI#: MD0375 St. Mary's Salvage

Site Alias:

Location: 43966 Commerce

Avenue, Hollywood

BMI#: MD1311

St. Mary's Square Shopping Center

Site Alias:

Location: 21600 Great Mills Road,

Lexington Park

TALBOT COUNTY

BMI#: MD1059

Cadmus Journal Services, Inc. Site Alias: Former Waverly Press

facility

Location: 500 Cadmus Lane,

Easton

BMI#: MD1417

Chesapeake Publishing Company

Site Alias: Durolith

Location: 29088 Airpark Drive,

Easton

BMI#: MD0519 D & B Products Site Alias:

Location: 28825 Llandaff Road,

Easton

BMI#: MD0199 Easton Gas & Light Co.

Site Alias:

Location: 1 South West Street,

Faston

BMI#: MD0281

Easton Utilities Commission - Plant

No 1

Site Alias: Easton Utilities Commission Muni Elec

Location: 219 North Washington

Street, Easton

BMI#: MD0282

Easton Utilities Commission - Plant

No. 2

Site Alias: Easton Utilities Commission Power Plant; Glebe

Park Drive

Location: Airport Industrial Park,

Easton

BMI#: MD1506

Former Easton Municipal Public

Works Site Alias:

Location: 672 West Glenwood

Avenue, Easton

BMI#: MD1592

Former McCord Laundry and

Cleaning, Inc.

Site Alias: Brick Row; Lincoln County Land and Cattle Company Location: 114 South Washington

Street, Easton

BMI#: MD1337 Fuller Motor Sales

Site Alias: David Wheeler Auto

Park

Location: 6546 Ocean Gateway

(Route 50), Easton

BMI#: MD0723

Marlboro Avenue Property Site Alias: Admiral Cleaners Store #67; Pad Site of Tred Avon Square

Shopping Center

Location: 220 Marlboro Avenue,

Easton

BMI#: MD0125 Noble Motor Rebuilders

Site Alias:

Location: 350 North Aurora Street,

Easton

BMI#: MD0743

The Contractor Yard, Inc. Site Alias: Moore's Lumber &

Building Supply, Inc

Location: 8401 Ocean Gateway,

Easton

BMI#: MD1626

Wharton and Barnard, Inc.

Site Alias:

Location: 8431 Ocean Terrace,

Easton

WASHINGTON COUNTY

BMI#: MD0346

Angstrohm Precision Inc.

Site Alias:

Location: 18400 Precision Place(formerly 1 Precision Place),

Hagerstown

BMI#: MD0442

Central Chemical Corp. (Office) Site Alias: Combined with MD-302 Location: 49 North Jonathan

Street, Hagerstown

BMI#: MD0396 Certain Teed Metals

Site Alias:

Location: 290 Governor Lane Boulevard, Williamsport

BMI#: MD0094

Chevron Chemical Co. -Williamsport

Site Alias: Location: Old Boonsboro Road/Artisan Ave, Williamsport

BMI#: MD0298

Chewsville Coop

Location: Main Street, Chewsville

BMI#: MD0397 **Danzer Metal Works**

Site Alias: Location: 17500 York Road,

Hagerstown

BMI#: MD1003

Engineering Polymer Solutions,

Inc.

Site Alias: Formerly a Part of Rustoleum: Rust-o-leum (MD-348): Engineered Polymer Solution Location: 16414 Industrial Lane, Interstate Industrial Park,

Williamsport

BMI#: MD0036

Former Koppers Company Site Alias: Koppers Co. -

Hagerstown

Location: 100 Clair Street,

Hagerstown

BMI#: MD0475

Franklin Spickler Property

Site Alias:

Location: Greencastle Pike (Route

63) at Mount Zion Church,

Maugansville

BMI#: MD0777

Hagerstown Shopping Center

Site Alias:

Location: 607-619 Dual Highway,

Hagerstown

BMI#: MD0771

Lion Ribbon Company Inc. a/k/a

C.M. Offray Site Alias:

Location: 857 Willow Circle,

Hagerstown

BMI#: MD0870

Long Meadow Shopping Center

Site Alias: Location: Oak Hill Avenue,

Hagerstown

BMI#: MD0797

Lowe's Flatbed Distribution Center Site Alias: Part of Former Koppers Co.; Maryland Wood Preserving Co.; Century Wood Preserving Co. Location: 990 Wesel Boulevard,

Hagerstown

BMI#: MD0078

Mack Trucks Inc. Site Alias: Formerly 1999

Pennsylvania Avenue Location: 13302 Pennsylvania

Avenue, Hagerstown BMI#: MD0121

Magnus Company Inc

Site Alias: Location: Elizabeth Street,

Hagerstown

BMI#: MD1252 Maryland Metals, Inc.

Site Alias: Location: 449 Antietam Drive,

Hagerstown

BMI#: MD0876

MP Moller, Inc. (Blue Mountain

Woodworks)

Site Alias:

Location: 403 North Prospect

Street, Hagerstown

BMI#: MD0329 Newell Enterprises, Inc

Site Alias:

Location: 18604 Leslie Drive,

Hagerstown

BMI#: MD1632

Orkin Pest Control Facility

Site Alias: 6 East Linwood Road,

Halfway, MD

Location: 17827 Virginia Avenue,

Hagerstown

BMI#: MD1528 Patrick Street MGP

Site Alias: MD1278 (McHenry Auto

Parts)

Location: 300 E. Patrick Street,

Frederick

BMI#: MD1628 **PSP Limited**

Site Alias: Sharrett, Inc.; Mount

Aetna Body Works

Location: 1333 Dual Highway,

Hagerstown

BMI#: MD0348 Rustoleum Corp.

Site Alias: Includes Engineering Polymer Solutions (VCP Site);

Rust-o-leum

Location: Governor Lane Boulevard and Industrial Lane,

Williamsport

BMI#: MD1217 SHA - Western Regional Lab

Site Alias:

Location: U.S Route 40 West and

MD Route 144, Hagerstown

BMI#: MD0906

Southern Ionics Incorporated Site Alias: Part of Sun Chemical

(MD-400)

Location: 10319 Grumbacker

Lane, Williamsport

BMI#: MD0400

Sun Chemical Corporation - GPI

Division

Site Alias: Includes Southern Ionics Incorporated (VCP) Location: 10319 Grumbacker

Lane, Williamsport

BMI#: MD0151

W.D. Byron and Sons Inc.

Site Alias:

Location: 312 North Conococheague Street; Fenton

Ave, Williamsport

BMI#: MD1548 Waggoner Property Site Alias:

Location: 18124 Oak Ridge Road,

Hagerstown

BMI#: MD0418 West Manufacturing Co.

Site Alias:

Location: 910 Eldridge Drive,

Hagerstown

WICOMICO COUNTY

BMI#: MD0093 125 Bateman Street

Site Alias: Chevron Chemical Co. -

Salisbury (MD-093)

Location: 125 Bateman Street,

Salisbury

BMI#: MD0321

Adams Co. and Son Inc.

Site Alias:

Location: Northwood Drive and Arlington Road; Northwood Industrial Park, Salisbury

BMI#: MD0300

Blackwater Solid Waste Transfer

Station Site Alias:

Location: Waller Road; 4 miles

west of Delmar, Delmar

BMI#: MD0374

Chesapeake Shipbuilders Inc.

Site Alias:

Location: 710 Fitzwater Street,

Salisbury

BMI#: MD1499 Dale Enterprises Site Alias:

Location: 315 Lake Street,

Salisbury

BMI#: MD1719 Doe Run Groundwater

Investigation Site Alias:

Location: multiple Doe Run Drive and Jackson Road. Salisbury

BMI#: MD1145

Former School Street Substation

Site Alias: Connectiv

Location: School Street (Mack Avenue) and Lake Street, Salisbury

BMI#: MD0861

Goodwill Store Site Alias:

Location: 700 South Salisbury

Boulevard, Salisbury

BMI#: MD0047 Grigco Waste Oil

Site Alias: Location: 500 Water Street,

Sharptown

BMI#: MD0237 Long-Life Treated Wood

Site Alias:

Location: Old Railroad Road,

Hebron

BMI#: MD1102 River Harbor

Site Alias: The Village Down River;

a portion of MD-377

Location: Riverside Drive East,

Salisbury

BMI#: MD0377

River Harbor Development Site Alias: Includes River Harbor

(VCP)

Location: Riverside Drive East,

Salisbury

BMI#: MD0327 Salisbury Marketing Inc.

Site Alias:

Location: 106 Bridgeview Street.

Salisbury

BMI#: MD1635 **VPI Mirrex Plant**

Site Alias: Former Film & Converting Group/American Mirrex

Corporation

Location: 601 South Marvel Road,

Salisbury

BMI#: MD1035 Wawa Food Market

Site Alias:

Location: 668-682 South Salisbury

Boulevard, Salisbury

BMI#: MD1627

Wetcher Whistle Market Site Alias: OC Road Beer & Wine

Location: 1300 Old Ocean City Road (S.R. 346), Salisbury

WORCESTER COUNTY

BMI#: MD0083

Bishop Processing Site Alias: Bishopville Industrial:

Bishopville Commercial

Location: 16053 Old Stage Road,

Bishopville

BMI#: MD1047 Campbell Soup Property

Site Alias:

Location: 1947 Clarke Avenue Extended, Pocomoke City

BMI#: MD1349

Conectiv Ocean City District Office Site Alias: Delmarva Power Ocean

Location: 8403 Coastal Highway,

City District Office

Ocean City

BMI#: MD0912 Former Snow Hill Substation Site Alias:

Location: Bay Street, Snow Hill

BMI#: MD0794

Moore Business Forms, Inc.

Site Alias:

Location: 201 Belt Street, Snow

BMI#: MD0795 Noble Furniture Repair

Site Alias: Noble Furniture Repair & Antique Restoration Location: 5512 Snow Hill Road.

Snow Hill

BMI#: MD1310 Tyson Chicken, Inc.

Site Alias: Berlin Falls; Tyson Foods, Hudson Foods, Corbett Enterprises; 9943 and 10009 Ocean City Boulevard

Location: 9943 Old Ocean City Boulevard, Berlin

BMI#: MD0376 West Ocean City Landfill Site Alias: MD-252

Location: Lewis Road; 2.3 miles

from Route 50, Berlin